

Minutes of the Ordinary Meeting Of the Mount Isa City Council Wednesday, 14 October 2020 Unconfirmed Minutes

Location: Council Chambers, 23 West Street, Mount Isa

Commenced: 12:00 pm

Attendees:

Mayor Her Worship Mayor Cr Danielle Slade (Chair)

Councillors Deputy Mayor Cr Phil Barwick

Cr George Fortune Cr Kim Coghlan Cr Mick Tully Cr Paul Stretton Cr Peta MacRae

Executive Mr D Keenan - Interim Chief Executive Officer

Mr P Fendley - Director Executive Service
Mr C Johnstone - A/Director Engineering Services
Ms K MacClure - Director Corporate Financial Services

Staff Ms L Jameson - Media Officer

Ms J Sully - Coordinator Promotions and Development

Minutes Clerk Mrs C Baxter - Senior Executive Assistant Executive Services

Apologies Mr J Hart - Director Compliance and Utilities Services

Item 1 - Mayor's Welcome / Attendance and Apologies / Acknowledgement of Country

Her Worship Mayor Cr Danielle Slade opened the meeting and welcomed all those present. Mayor Cr Slade provided the meeting with an acknowledgement of country.

Item 2 - Council of Clergy Opening Prayer

The Council of Clergy Representative Tim Grant of the Baptist Church opened the meeting with a prayer.

Item 3 - Public Forum

Member of the Public - Mrs Jean Ferris

Mrs Ferris enquired about the 'old Harvey Norman' site.

Mayor Cr Slade advised that community consultation has taken place and is being reviewed.

Interim Chief Executive Officer, David Keenan advised the site is secured in preparation for any development.



Item 4 - Declarable / Prescribed Conflicts of Interest

Councillors are invited to declare any interests in relation to the Agenda, including any late items presented. Councillor interests are noted against the relevant items by the Minutes Clerk for action during the meeting.

Mayor Cr Slade declared a prescribed conflict of interest in Item 7.2 - Material Change of Use for Medium Impact Industry, Transport Depot & Caretaker's Dwelling, Reconfiguration of a Lot (1 into 4) & Operational Works (associated with Reconfiguration of a Lot) DA P03-20 as the applicant made a financial contribution to her election campaign.

Cr Tully declared a declarable conflict of in Item 10.3 - 2021 International Legends of League Mount Isa Event as he is friends with the event organiser.

Item 5 - Presentations

5.1 - Ms Debra Cassinelli

Folder ID 6435

Details of Deputation

Ms Cassinelli, Miss Daley-Kennedy and Miss Wilson presented to Council regarding Charlie Stein Park, Pioneer

Item 6 - Previous Council Meeting Minutes

6.1 - 23 September 2020 Ordinary Meeting Minutes

Folder ID 6435

Chair Mayor, Cr Danielle Slade

Executive Summary

Minutes of the Ordinary Meeting held 23 September 2020 presented to Council to be confirmed.

Officer's Recommendation

THAT the Minutes of the Ordinary Meeting held on 23 September 2020, as received, be confirmed.

Moved Deputy Mayor Cr Barwick

Seconded Cr MacRae

THAT the Minutes of the Ordinary Meeting held on 23 September 2020, as received, be confirmed.

VOTE CARRIED OM01/10/20

6.2 - 30 September 2020 Special Meeting Minutes

Folder ID 6435

Chair Mayor, Cr Danielle Slade

Executive Summary

Minutes of the Special Meeting held 30 September 2020 presented to Council to be confirmed.

Officer's Recommendation

THAT the Minutes of the Special Meeting held on 30 September 2020, as received, be confirmed.

Moved Deputy Mayor Cr Barwick

Seconded Cr Tully



THAT the Minutes of the Special Meeting held on 30 September 2020, as received, be confirmed.

VOTE CARRIED OM02/10/20

Item 7 - Business Development and Town Planning - Cr George Fortune

7.1 - Development and Land Use Quarterly Report – Quarter 1 – July 2020 – September 2020

Folder ID 42235

Provided by Manager, Development and Land Use

Executive Summary

Quarter 1 – July 2020 – September 2020 Development and Land Use Quarterly Report presented to Council for information and consideration.

Officer's Recommendation

THAT Council receives and accepts the Quarter 1 – July 2020 – September 2020_Development and Land Use Quarterly Report.

Moved Cr Fortune Seconded Cr Tully

THAT Council receives and accepts the Quarter 1 – July 2020 – September 2020 Development and Land Use Quarterly Report.

VOTE CARRIED OM03/10/20

Mayor Cr Slade left the Council Chambers at 12:20pm due to a prescribed conflict of interest in Item 7.2, taking no part in the debate or decision on the matter.

Deputy Mayor Cr Barwick assumed the chair during Mayor Slade's absence.

7.2 - Material Change of Use for Medium Impact Industry, Transport Depot & Caretaker's Dwelling, Reconfiguration of a Lot (1 into 4) & Operational Works (associated with Reconfiguration of a Lot) DA P03-20

Folder ID 117956

Provided by Planning Officer, Development and Land Use

Executive Summary

Council has received a development application for retrospective approval of two (2) industrial workshops and a transport depot & caretaker's dwelling. The application also includes the proposal to subdivide the premises into four (4) individual parcels and undertake associated operational works.

Officer's Recommendation

THAT Council APPROVE the retrospective Development Application for a Material Change of Use for two (2) Industrial/Mechanical Workshops, a Haulage Transport Depot & Caretaker's Dwelling, Reconfiguration of a Lot (1 into 4) & Operational Works (associated with Reconfiguration of a Lot) at 23-35 Northridge Road, Mount Isa subject to the following conditions:

MATERIAL CHANGE OF USE		
NUMBER	CONDITION	TIMING
PLANNING		



General		
1.	The development shall be carried out generally in accordance with the approved documents, plans and drawings attached to this approval except where conditions of this approval dictate otherwise For clarity, any change to the development that is not generally in accordance with the approved plans and drawings must be approved by Council pursuant to a 'change application" under Chapter 3, Part 5, Division2,	At all times
2.	Subdivision 2 of the Planning Act 2016 The owner/developer shall bear the cost of all alterations necessary to public utility mains, services or installations necessitated by this approval and such works shall be to Council specifications and satisfaction	At all times
3.	Any gates situated along the road boundary must open inwards onto the applicants/owner's property and not outwards onto Council's road reserve/verge	At all times
Amenity		
4.	At no time will vehicles (including trailers) associated with the uses occurring onsite be permitted to be parked, stored or operated on or within the road reserve	At all times
5.	Front fencing and front gates are to remain constructed of a fencing material that is at a minimum of 50% transparent	At all times
6.	Services and utilities such as air conditioners, hot water systems, garbage bin storage areas and clothes lines located on the first storey of the caretaker's dwelling/office are not to be visible from public view	As specified
7.	The combined 72 onsite carparking spaces as per plans, Shed 1 Carparking Layout Plan June 2020, Shed 2 Carparking Layout Plan June 2020 & Shed 3 Carparking Layout Plan June 2020, shall be provided and maintained for the life of the development	At all times
Landscapi	ng	
8.	Landscaping is to be installed as per plan – Overall Site Plan - April 2020 – MT190-0123/C1	Within three (3) months of approval
9.	An automatic water irrigation system for all approved landscaping (including the verge) shall be installed to promote sustainability and shall be maintained by the owner for the life of the development	At all times
10.	The owner shall provide ongoing maintenance of the landscaping to ensure it is neat and tidy and not overgrown and/or unsightly for the life of the development	At all times
11.	Where the owner/developer is proposing to landscape the verge with anything other than turf, a Landscaping Plan is required to provided prior to installation for Council approval. Landscaping Plan(s) to include proposed species, pot sizes and areas of hard landscaping (if any)	As specified



12.	Landscaping shall be in accordance with the Landscaping Code of the City of Mount Isa Planning Scheme 2020	At all times
ENVIRON	MENTAL SERVICES	
	The operator must achieve the 'general environmental duty' to mitigate any environmental harm and/or nuisance described under the <i>Environmental Protection Act 1994</i> .	At all times
	(a) there is no discharge to land or water of contaminants that may harm the environment or create a nuisance from the operation of the activity	
13.	(b) there is no discharge to air of contaminants that may harm the environment or create a nuisance from the operation of the activity	
	(c) noise nuisance is prevented or minimised at noise sensitive places	
	(d) Waste production and disposal must be minimised and waste must be managed so it does not harm the environment or create a nuisance from the operation of the activity.	
14.	Chemicals and other liquids such as fuels, solvents, oils, batteries and coolants must be kept within a secondary containment system that is impervious to the materials stored within it and must be managed to prevent the release of contaminants to waters or land	At all times
15.	All waste generated in carrying out the activity must be reused, recycled or lawfully disposed of offsite	At all times
16.	The release of dust and/or particulate matter resulting from the activity must not cause environmental harm or cause environmental nuisance at any nuisance sensitive or commercial place	At all times
17.	A contaminant must not be placed in a position where it could reasonably be expected to move or wash into a roadside gutter, stormwater drain or waters	At all times
	Contaminants from the activities must not be released to land. Examples of methods that could be used to manage contaminants include:	At all times
18.	 (a) Using an impervious groundsheet to catch drips during maintenance of vehicles. The groundsheet should be large enough to catch any spill from the particular vehicle or component being worked on; 	
	(b) Using dry methods in cleaning the groundsheet;	
	(c) Using a waste oil collection tray during oil changes; and	
	(d) Collecting wastewater and other liquids from	



	alconing and disposing of properly	T
	cleaning and disposing of properly	
	Prevent/minimise the emission of noise that causes or is likely to cause environmental nuisance at sensitive or commercial place.	At all times
19.	All work must be undertaken within the prescribed timeframe as mentioned in <i>Environmental Protection Act 1994</i> , i.e. on a business day or Saturday, between 6.30am and 6.30pm.	
ENGINEE	RING	
General		
20.	Any washdown activities shall require a separate Plumbing and Drainage Application and approval for the washdown bay water treatment system in accordance with the Plumbing and Drainage Act 2002	As specified
21.	The owner/developer shall meet the requirements of the Queensland Fire Service for provision of fire fighting for the development	At all times
Waste		
22.	Refuse container storage areas are: (a) located on-site; and (b) not located within any required setback or landscaping areas; and (c) not located within a flood hazard area; and (d) screened from public view, by a solid fence or wall that is 1.8 metres in height, measured from ground level; and (e) provided on an imperviously sealed pad that drains to an approved waste disposal system; and (f) provided with a tap; and (g) large enough to accommodate at least one standard industrial refuse bin of a size appropriate to the nature and scale of the refuse generated by the use	Prior to commencement of use and then maintained
23.	Development provides for the on-site collection, treatment and disposal of liquid waste and other potential contamination sources and provides for spills to be wholly contained and retained on-site for subsequent removal and disposal by an approved means	At all times
24.	A dedicated refuse storage area is to be provided for the caretaker's dwelling compliant with the following: (a) located directly adjacent the dwelling; (b) not located within any required setbacks from an adjoining land use or road boundary; and (c) screened from view by a minimum 1.8-metre-high solid fence or wall; and (d) provided on an imperviously sealed pad that drains to an approved waste disposal system; and	Completed within two (2) months of this approval, then maintained at all times



	(e) provided with a lockable tap within 5 metres; and (f) large enough to accommodate at least one standard commercial refuse bin (if required) that is of a size appropriate to the nature and scale of the use	
Filling and	Excavation	
25.	 Prior to commencement of works, undertake all civil works in general compliance with the approved plans ensuring: a) All fill material to be placed on the site is to comprise only natural earth and rock and is to be free of contaminants and noxious, hazardous, deleterious and organic materials. b) Filling does not exceed 0.3 metres above natural ground level at any point. c) Excavation or filling does not change existing ground levels by 1 metre or more of any part of the land or where any drainage paths are affected. d) Where earthworks result in a ground surface level at the boundary of an allotment which differs by more than 100 millimetres from the ground surface level at the corresponding location on an adjoining lot, a retaining structure is to be provided, either to retain the new work to prevent collapse onto adjoining land, or to retain the pre-existing earth material on adjoining land to prevent collapse e) Retaining structures which are equal to or more than 1-metre-high are to be constructed in accordance with a design certified by a RPEQ f) Provide RPEQ certification of compliance that the earthworks have been completed in accordance with the approved earthworks plan 	Prior to the commencement of works; or where existing, any compliance rectification works to be completed within two (2) months of this approval
26.	Any fill, including fill batters and earth bunds/diversion channels, must be solely contained within the development site. Fill cannot be placed on adjacent properties without providing Council with written permission from the respective property owner(s)	At all times
27.	While site/building works is occurring and until all exposed soil areas are permanently stabilised against erosion, minimise on-site erosion and the release of sediment or sediment laden stormwater from the site and works areas at all times in accordance with IECA Australasia Best Practice Erosion and Sediment Control Guidelines (November 2008) and to the satisfaction of Council	While site/building works is occurring and until all exposed soil areas are permanently stabilised against erosion
28.	As the excavation and filling of each section of the <i>site</i> is completed it is to be rehabilitated ensuring: a) The final surface of the <i>site</i> is topsoiled, sloped, drained and vegetated or otherwise treated to minimise erosion, infiltration and to prevent ponding of stormwater.	



	h) Dobabilitation ansures that the site is stable and	<u> </u>
	 b) Rehabilitation ensures that the site is stable and poses no threat to ground or surface water quality 	
Access, G	rades, Manoeuvring, Carparks and Signs	
29.	Provide appropriate dust suppression measures onsite and on access road to prevent dust nuisance	At all times
30.	All vehicular access to the site shall be contained within the sealed portions of the road and the subject site's driveways and shall respect all legislative road use requirements for the two-way road.	At all times
31.	Construct a hardstand for nominated areas where heavy vehicles will be driven and parked. Construct a pavement of minimum local access street classification standards (including associated drainage) to all areas where light motor vehicles will be driven or parked. Light vehicle access and carpark areas are to have a durable, dust free surface. This requires all surfaces to be sealed, concreted or paved; Note: The submitted drawings are not consistent with the planning scheme requirements regarding light vehicle access and carpark areas.	Completed within six (6) months of Council approval of the Traffic Management Layout plan and then maintained for the life of the development
32.	All vehicular activities in relation to the use of the development shall be accommodated within each site including but not limited to; a) All loading and unloading; b) Any commercial vehicle servicing the site; c) Any customers, visitors to the site	At all times
33.	The site entry, exits and internal driveways shall be signed and delineated in accordance with the Manual of Uniform Traffic Control Devices and Austroads;	Completed within six (6) months of Council approval of the Traffic Management Layout plan and then maintained for the life of the development
34.	The developer shall provide a fully detailed traffic management layout within two (2) months for Council approval demonstrating: a) Safety controls and/or segregation of Light Vehicle parking bays and parking aisle from Heavy Vehicle circulation ways b) Fully dimensioned internal driveways and car parks in compliance with AS/NZS 2890 (Off-street Car Parking) unless otherwise approved c) Location and type of all road and directional signage for both the site and entry/exits in compliance with the Manual of Uniform Traffic Control Devices and Austroads	Within two (2) months of approval



	d) Safe pedestrian movements from parking bays to all	
	structures	
	e) Review conflicts of vehicle paths.	
	Once a traffic management layout has been approved by Council, the developer shall construct/implement all works within six (6) months of approval ensuring;	Within six (6) months of approval
35.	 a) Construct a pavement (including associated drainage) to any new areas where motor vehicles will be driven or parked. Vehicle access and carpark areas are to have a durable, dust free surface. This requires all surfaces to be sealed, concreted or paved. b) Manoeuvring on-site for all types of vehicles to be used for this development. c) The internal driveways and car parks shall be provided in accordance with AS/NZS 2890.1 (Offstreet Car Parking). d) Disabled car parking shall be provided in accordance with AS 1428.1-2009. e) accordance with AS 1428.1-2009. f) The internal paved areas are to be signed and delineated in accordance with the approved plans 	
	and Manual of Uniform Traffic Control Devices.	
36.	The developer shall ensure that the dedicated caretaker carparks are directly adjacent the dwelling and that pedestrians are not required to cross any parking aisles or heavy vehicle circulation ways to gain access to the main caretaker's entrance	Within three (3) months of approval
37.	Prior to commencement of use, obtain a 'Works on Council Property' approval from Council and construct all crossovers demonstrated on approved layout plans	Prior to commencement of use
Stormwate	er	
38.	Complete and implement the works in accordance with the approved Stormwater Management Plan Document – Concept Post Development Stormwater Management Plan – MT190-0123/PSM2	Within three (3) months of approval
39.	Maintain the dimensions of detention basins in accordance with the approved plan to ensure non-worsening of the existing flow regime to properties that are upstream and downstream of the site.	At all times
Sewerage		
40.	A separate Plumbing and Drainage Application and Approval is required for any new on-site sewerage disposal system and/or wastewater treatment systems in accordance with the <i>Plumbing and Drainage Act 2002</i>	Within one (1) month of Council approval
	Note: Where the approved development's demand	



	exceeds 21 Equivalent Persons, a permit for an Environmentally Relevant Activity (ERA) 63 will be required from the Department of Environment and Heritage Protection.	
COMPLIANCE WITH CONDITIONS		
41.	Within six (6) months of approval the owner/developer is to contact Council to arrange a compliance inspection of the property to assess compliance with the Assessment Manager's Conditions of Approval and the approved plans.	Within six (6) months of approval

RECONFIGURATION OF A LOT and OPERATIONAL WORKS		
NUMBER	CONDITION	TIMING
PLANNING	;	
General		
1.	The development shall be carried out generally in accordance with the approved documents, plans and drawings attached to this approval except where conditions of this approval dictate otherwise.	At all times
1.	For clarity, any change to the development that is not generally in accordance with the approved plans and drawings must be approved by Council pursuant to a 'change application" under Chapter 3, Part 5, Division2, Subdivision 2 of the Planning Act 2016	
2.	The developer/owner is required to reinstate the true eastern property boundary and remove encroachments from Lot 28 on RP734222 or alternatively negotiate purchase of the subject portion from owner of Lot 28 on RP734222 with the formal survey plan lodged for Council endorsement to reflect one or the other	Prior to Council endorsement of formal survey plan.
ENGINEER	RING	
General		
3.	The developer shall ensure every allotment has its own independent energy supply by: (a) Connecting to the reticulated electricity infrastructure network; or (b) An alternative energy supply is provided in	Prior to Council endorsement of formal survey plan.
	accordance with the standards of the relevant regulatory authority.	
4.	The developer is to demonstrate to Council's satisfaction, that electricity and telecommunications are available to serve all allotments or that an agreement exists between the applicant and the service provider. Any works or installation of infrastructure in relation to provision of these services shall be at the owner/developer's expense	Prior to endorsement of survey plans
5.	The developer shall supply each allotment with its own independent telecommunications connection.	Prior to Council endorsement of formal survey



		plan.
6.	Any shared services traversing another allotment(s) will require the creation of an easement as part of the formal survey plan(s) for subdivision	Prior to Council endorsement of formal survey plan
General Co	ont.	
7.	The installation and maintenance of underground services shall meet all standards set out in the current 'City of Mount Isa Planning Scheme' Engineering Works and Services Policy, Australian Standards, Building Code of Australia and all relevant legislation	At all times
8.	Each lot's public utilities are located and installed so that they do not interfere with public access by pedestrians or vehicles on public roads	At all times
Access, G	rades, Maneuvering, Carparks and Signs	
9.	A dedicated access between the road carriageway and the property boundary (crossover) shall be provided to each allotment. Crossovers shall be installed as per the following: (a) Any new crossovers/driveways must comply with regulations and permits in relation to works on Council property and the developer shall obtain a 'Works on Council Property' approval (b) Any driveway/crossover must provide a minimum 1.0m clearance from any electricity poles (c) Crossovers shall be installed at all approved accesses to each created allotment. All crossovers shall be designed and constructed in accordance with the IPWEAQ standard drawings for commercial driveways	Prior to Council endorsement of formal survey plan
Stormwate	-	
10.	The developer/owner shall formally create easements over the stormwater disposal system and associated drainage servicing all four (4) allotments. The easement documentation must clearly identify each lot's responsibilities of the ongoing maintenance and disbursement of associated costs. All costs associated with the creation of the easement (including registration) shall be at the developer/owner's	Prior to Council endorsement of formal survey plan
	expense and at no cost to Council. The developer shall implement all stormwater	Prior to Council
11.	management works to the satisfaction of Council.	endorsement of formal survey plan
Water		
12.	The developer shall provide each created allotment with its own independent appropriately sized single water service connection and meter assembly / meter box to service the development.	Prior to Council endorsement of formal survey plan
	Note: Any new or changes to existing water services require an 'Application for Water Service' to be lodged with	



	Council.	
13.	Prior to endorsement of survey plans, the developer shall provide separate water connections to each allotment in accordance with the Engineering Works and Services Planning Scheme Policy and at the owner/developer's expense. All house drainage and water services, that service the buildings, are to be contained within the boundaries of each separate allotment.	Prior to Council endorsement of formal survey plan
Sewerage		
14.	Prior to endorsement of survey plans , an as-built services plan for stormwater, water and sewer infrastructure shall be provided to Council at the developer's expense.	Prior to endorsem of plans
COMPLIA	NCE WITH CONDITIONS	
15.	Prior to the Endorsement of the Survey Plan, the owner/developer is to contact Council to arrange a compliance inspection of the property to assess compliance with the Assessment Manager's Conditions of Approval and the approved plans	Prior to endorsem of plans

Moved Cr Fortune Seconded Cr MacRae

THAT Council APPROVE the retrospective Development Application for a Material Change of Use for two (2) Industrial/Mechanical Workshops, a Haulage Transport Depot & Caretaker's Dwelling, Reconfiguration of a Lot (1 into 4) & Operational Works (associated with Reconfiguration of a Lot) at 23-35 Northridge Road, Mount Isa subject to the following conditions:

MATERIAL CHANGE OF USE		
NUMBER	CONDITION	TIMING
PLANNING	3	
General		
1.	The development shall be carried out generally in accordance with the approved documents, plans and drawings attached to this approval except where conditions of this approval dictate otherwise For clarity, any change to the development that is not generally in accordance with the approved plans and drawings must be approved by Council pursuant to a 'change application" under Chapter 3, Part 5, Division2, Subdivision 2 of the Planning Act 2016	At all times
2.	The owner/developer shall bear the cost of all alterations necessary to public utility mains, services or installations necessitated by this approval and such works shall be to Council specifications and satisfaction	At all times
3.	Any gates situated along the road boundary must open inwards onto the applicants/owner's property and not outwards onto Council's road reserve/verge	At all times
Amenity		



			•
4.	the uses of	will vehicles (including trailers) associated with ccurring onsite be permitted to be parked, stored d on or within the road reserve	At all times
5.		ng and front gates are to remain constructed of a sterial that is at a minimum of 50% transparent	At all times
6.	systems, g located on	nd utilities such as air conditioners, hot water arbage bin storage areas and clothes lines the first storey of the caretaker's dwelling/office be visible from public view	As specified
7.	Shed 1 Ca Carparking Layout Pla	ned 72 onsite carparking spaces as per plans, rparking Layout Plan June 2020, Shed 2 Layout Plan June 2020 & Shed 3 Carparking n June 2020, shall be provided and maintained of the development	At all times
Landscapi	ng		
8.		ng is to be installed as per plan – Overall Site I 2020 – MT190-0123/C1	Within three (3) months of approval
9.	landscapin promote su	tic water irrigation system for all approved g (including the verge) shall be installed to ustainability and shall be maintained by the he life of the development	At all times
10.	landscapin	shall provide ongoing maintenance of the g to ensure it is neat and tidy and not overgrown ightly for the life of the development	At all times
11.	verge with required to approval. L	owner/developer is proposing to landscape the anything other than turf, a Landscaping Plan is provided prior to installation for Council andscaping Plan(s) to include proposed of sizes and areas of hard landscaping (if any)	As specified
12.		ng shall be in accordance with the Landscaping e City of Mount Isa Planning Scheme 2020	At all times
ENVIRON	MENTAL SE	RVICES	
	duty' to mit	tor must achieve the 'general environmental tigate any environmental harm and/or nuisance under the <i>Environmental Protection Act 1994</i> .	At all times
	(e)	there is no discharge to land or water of contaminants that may harm the environment or create a nuisance from the operation of the activity	
13.	(f)	there is no discharge to air of contaminants that may harm the environment or create a nuisance from the operation of the activity	
	(g)	noise nuisance is prevented or minimised at noise sensitive places	
	(h)	Waste production and disposal must be minimised and waste must be managed so it	



	does not harm the environment or create a nuisance from the operation of the activity.	
14.	Chemicals and other liquids such as fuels, solvents, oils, batteries and coolants must be kept within a secondary containment system that is impervious to the materials stored within it and must be managed to prevent the release of contaminants to waters or land	At all times
15.	All waste generated in carrying out the activity must be reused, recycled or lawfully disposed of offsite	At all times
16.	The release of dust and/or particulate matter resulting from the activity must not cause environmental harm or cause environmental nuisance at any nuisance sensitive or commercial place	At all times
17.	A contaminant must not be placed in a position where it could reasonably be expected to move or wash into a roadside gutter, stormwater drain or waters	At all times
	Contaminants from the activities must not be released to land. Examples of methods that could be used to manage contaminants include:	At all times
	 (e) Using an impervious groundsheet to catch drips during maintenance of vehicles. The groundsheet should be large enough to catch any spill from the particular vehicle or component being worked on; 	
18.	(f) Using dry methods in cleaning the groundsheet;	
	(g) Using a waste oil collection tray during oil changes; and	
	(h) Collecting wastewater and other liquids from cleaning and disposing of properly	
	Prevent/minimise the emission of noise that causes or is likely to cause environmental nuisance at sensitive or commercial place.	At all times
19.	All work must be undertaken within the prescribed timeframe as mentioned in <i>Environmental Protection Act 1994</i> , i.e. on a business day or Saturday, between 6.30am and 6.30pm.	
ENGINEERING		
General		
20.	Any washdown activities shall require a separate Plumbing and Drainage Application and approval for the washdown bay water treatment system in accordance with the <i>Plumbing and Drainage Act 2002</i>	As specified
21.	The owner/developer shall meet the requirements of the Queensland Fire Service for provision of fire fighting for the	At all times



	development	
Waste		
22.	Refuse container storage areas are: (h) located on-site; and (i) not located within any required setback or landscaping areas; and (j) not located within a flood hazard area; and (k) screened from public view, by a solid fence or wall that is 1.8 metres in height, measured from ground level; and (l) provided on an imperviously sealed pad that drains to an approved waste disposal system; and (m) provided with a tap; and (n) large enough to accommodate at least one standard industrial refuse bin of a size appropriate to the nature and scale of the refuse generated by the use	Prior to commencement of use and then maintained
23.	Development provides for the on-site collection, treatment and disposal of liquid waste and other potential contamination sources and provides for spills to be wholly contained and retained on-site for subsequent removal and disposal by an approved means	At all times
24.	A dedicated refuse storage area is to be provided for the caretaker's dwelling compliant with the following: (g) located directly adjacent the dwelling; (h) not located within any required setbacks from an adjoining land use or road boundary; and (i) screened from view by a minimum 1.8-metre-high solid fence or wall; and (j) provided on an imperviously sealed pad that drains to an approved waste disposal system; and (k) provided with a lockable tap within 5 metres; and (l) large enough to accommodate at least one standard commercial refuse bin (if required) that is of a size appropriate to the nature and scale of the use	Completed within two (2) months of this approval, then maintained at all times
Filling and	Excavation	
25.	 Prior to commencement of works, undertake all civil works in general compliance with the approved plans ensuring: g) All fill material to be placed on the site is to comprise only natural earth and rock and is to be free of contaminants and noxious, hazardous, deleterious and organic materials. h) Filling does not exceed 0.3 metres above natural ground level at any point. i) Excavation or filling does not change existing ground levels by 1 metre or more of any part of the land or where any drainage paths are affected. j) Where earthworks result in a ground surface level at the boundary of an allotment which differs by 	Prior to the commencement of works; or where existing, any compliance rectification works to be completed within two (2) months of this approval



	more than 100 millimetres from the ground surface level at the corresponding location on an adjoining lot, a retaining structure is to be provided, either to retain the new work to prevent collapse onto adjoining land, or to retain the pre-existing earth material on adjoining land to prevent collapse k) Retaining structures which are equal to or more than 1-metre-high are to be constructed in accordance with a design certified by a RPEQ l) Provide RPEQ certification of compliance that the earthworks have been completed in accordance with the approved earthworks plan	
26.	Any fill, including fill batters and earth bunds/diversion channels, must be solely contained within the development site. Fill cannot be placed on adjacent properties without providing Council with written permission from the respective property owner(s)	At all times
27.	While site/building works is occurring and until all exposed soil areas are permanently stabilised against erosion, minimise on-site erosion and the release of sediment or sediment laden stormwater from the site and works areas at all times in accordance with IECA Australasia Best Practice Erosion and Sediment Control Guidelines (November 2008) and to the satisfaction of Council	While site/building works is occurring and until all exposed soil areas are permanently stabilised against erosion
28.	As the excavation and filling of each section of the <i>site</i> is completed it is to be rehabilitated ensuring: c) The final surface of the <i>site</i> is topsoiled, sloped, drained and vegetated or otherwise treated to minimise erosion, infiltration and to prevent ponding of stormwater. d) Rehabilitation ensures that the <i>site</i> is stable and poses no threat to ground or surface water quality	
Access, G	rades, Manoeuvring, Carparks and Signs	
29.	Provide appropriate dust suppression measures onsite and on access road to prevent dust nuisance	At all times
30.	All vehicular access to the site shall be contained within the sealed portions of the road and the subject site's driveways and shall respect all legislative road use requirements for the two-way road.	At all times
31.	Construct a hardstand for nominated areas where heavy vehicles will be driven and parked. Construct a pavement of minimum local access street classification standards (including associated drainage) to all areas where light motor vehicles will be driven or parked. Light vehicle access and carpark areas are to have a durable, dust free surface. This requires all surfaces to be sealed, concreted or paved; Note: The submitted drawings are not consistent with the planning scheme requirements regarding light	Completed within six (6) months of Council approval of the Traffic Management Layout plan and then maintained for the life of the development



	vehicle access and carpark areas.	
32.	All vehicular activities in relation to the use of the development shall be accommodated within each site including but not limited to; d) All loading and unloading; e) Any commercial vehicle servicing the site;	At all times
	f) Any customers, visitors to the site	
33.	The site entry, exits and internal driveways shall be signed and delineated in accordance with the Manual of Uniform Traffic Control Devices and Austroads;	Completed within six (6) months of Council approval of the Traffic Management Layout plan and then maintained for the life of the development
	The developer shall provide a fully detailed traffic management layout within two (2) months for Council approval demonstrating:	Within two (2) months of approval
	 Safety controls and/or segregation of Light Vehicle parking bays and parking aisle from Heavy Vehicle circulation ways 	
34.	g) Fully dimensioned internal driveways and car parks in compliance with AS/NZS 2890 (Off-street Car Parking) unless otherwise approved	
	h) Location and type of all road and directional signage for both the site and entry/exits in compliance with the Manual of Uniform Traffic Control Devices and Austroads	
	Safe pedestrian movements from parking bays to all structures	
	j) Review conflicts of vehicle paths.	
	Once a traffic management layout has been approved by Council, the developer shall construct/implement all works within six (6) months of approval ensuring;	Within six (6) months of approval
35.	g) Construct a pavement (including associated drainage) to any new areas where motor vehicles will be driven or parked. Vehicle access and carpark areas are to have a durable, dust free surface. This requires all surfaces to be sealed, concreted or paved.	
	h) Manoeuvring on-site for all types of vehicles to be used for this development.i) The internal driveways and car parks shall be	
	provided in accordance with AS/NZS 2890.1 (Off- street Car Parking). j) Disabled car parking shall be provided in accordance with AS 1428.1-2009.	
	k) accordance with AS 1428.1-2009.	
	I) The internal paved areas are to be signed and	



	delineated in accordance with the approved plans and Manual of Uniform Traffic Control Devices.	
36.	The developer shall ensure that the dedicated caretaker carparks are directly adjacent the dwelling and that pedestrians are not required to cross any parking aisles or heavy vehicle circulation ways to gain access to the main caretaker's entrance	Within three (3) months of approval
37.	Prior to commencement of use, obtain a 'Works on Council Property' approval from Council and construct all crossovers demonstrated on approved layout plans	Prior to commencement of use
Stormwate	er	
38.	Complete and implement the works in accordance with the approved Stormwater Management Plan Document – Concept Post Development Stormwater Management Plan – MT190-0123/PSM2	Within three (3) months of approval
39.	Maintain the dimensions of detention basins in accordance with the approved plan to ensure non-worsening of the existing flow regime to properties that are upstream and downstream of the site.	At all times
Sewerage		
40.	A separate Plumbing and Drainage Application and Approval is required for any new on-site sewerage disposal system and/or wastewater treatment systems in accordance with the <i>Plumbing and Drainage Act 2002</i>	Within one (1) month of Council approval
	Note: Where the approved development's demand exceeds 21 Equivalent Persons, a permit for an Environmentally Relevant Activity (ERA) 63 will be required from the Department of Environment and Heritage Protection.	
COMPLIAN	NCE WITH CONDITIONS	
41.	Within six (6) months of approval the owner/developer is to contact Council to arrange a compliance inspection of the property to assess compliance with the Assessment Manager's Conditions of Approval and the approved plans.	Within six (6) months of approval

RECONFIGURATION OF A LOT and OPERATIONAL WORKS		
NUMBER	CONDITION	TIMING
PLANNING	3	
General		
1.	The development shall be carried out generally in accordance with the approved documents, plans and drawings attached to this approval except where conditions of this approval dictate otherwise.	At all times



	For clarity, any change to the development that is not generally in accordance with the approved plans and drawings must be approved by Council pursuant to a 'change application" under Chapter 3, Part 5, Division2, Subdivision 2 of the Planning Act 2016	
2.	The developer/owner is required to reinstate the true eastern property boundary and remove encroachments from Lot 28 on RP734222 or alternatively negotiate purchase of the subject portion from owner of Lot 28 on RP734222 with the formal survey plan lodged for Council endorsement to reflect one or the other	Prior to Council endorsement of formal survey plan.
ENGINEER	RING	
General		
3.	The developer shall ensure every allotment has its own independent energy supply by: (c) Connecting to the reticulated electricity infrastructure network; or (d) An alternative energy supply is provided in	Prior to Council endorsement of formal survey plan.
	accordance with the standards of the relevant regulatory authority.	
4.	The developer is to demonstrate to Council's satisfaction, that electricity and telecommunications are available to serve all allotments or that an agreement exists between the applicant and the service provider. Any works or installation of infrastructure in relation to provision of these services shall be at the owner/developer's expense	Prior to endorsement of survey plans
5.	The developer shall supply each allotment with its own independent telecommunications connection.	Prior to Council endorsement of formal survey plan.
6.	Any shared services traversing another allotment(s) will require the creation of an easement as part of the formal survey plan(s) for subdivision	Prior to Council endorsement of formal survey plan
General Co	ont.	
7.	The installation and maintenance of underground services shall meet all standards set out in the current 'City of Mount Isa Planning Scheme' Engineering Works and Services Policy, Australian Standards, Building Code of Australia and all relevant legislation	At all times
8.	Each lot's public utilities are located and installed so that they do not interfere with public access by pedestrians or vehicles on public roads	At all times
Access, G	rades, Maneuvering, Carparks and Signs	
9.	A dedicated access between the road carriageway and the property boundary (crossover) shall be provided to each allotment. Crossovers shall be installed as per the following: (d) Any new crossovers/driveways must comply with	Prior to Council endorsement of formal survey plan



	regulations and permits in relation to works on Council property and the developer shall obtain a 'Works on Council Property' approval (e) Any driveway/crossover must provide a minimum 1.0m clearance from any electricity poles (f) Crossovers shall be installed at all approved accesses to each created allotment. All crossovers shall be designed and constructed in accordance with the IPWEAQ standard drawings for commercial driveways	
Stormwate	er	
10.	The developer/owner shall formally create easements over the stormwater disposal system and associated drainage servicing all four (4) allotments. The easement documentation must clearly identify each lot's responsibilities of the ongoing maintenance and disbursement of associated costs.	Prior to Council endorsement of formal survey plan
	All costs associated with the creation of the easement (including registration) shall be at the developer/owner's expense and at no cost to Council.	
11.	The developer shall implement all stormwater management works to the satisfaction of Council.	Prior to Council endorsement of formal survey plan
Water		
12.	The developer shall provide each created allotment with its own independent appropriately sized single water service connection and meter assembly / meter box to service the development.	Prior to Council endorsement of formal survey plan
	Note: Any new or changes to existing water services require an 'Application for Water Service' to be lodged with Council.	
13.	Prior to endorsement of survey plans, the developer shall provide separate water connections to each allotment in accordance with the Engineering Works and Services Planning Scheme Policy and at the owner/developer's expense. All house drainage and water services, that service the buildings, are to be contained within the boundaries of each separate allotment.	Prior to Council endorsement of formal survey plan
Sewerage		
14.	Prior to endorsement of survey plans , an as-built services plan for stormwater, water and sewer infrastructure shall be provided to Council at the developer's expense.	Prior to endorsement of plans
COMPLIAN	NCE WITH CONDITIONS	
15.	Prior to the Endorsement of the Survey Plan, the owner/developer is to contact Council to arrange a compliance inspection of the property to assess compliance with the Assessment Manager's Conditions of Approval and the approved plans	Prior to endorsement of plans

VOTE CARRIED OM04/10/20



Mayor Cr Slade returned to Chambers and resumed the chair at 12:23pm.

7.3 - Application to Purchase Part of Unallocated State Land described as Area B on Lot 2 on plan AP5118 (forms part of land commonly referred to as Imparja Hill, Mount Isa)

Folder ID 120132

Provided by Land Use Coordinator, Development and Land Use

Executive Summary

Council has received a request from the Department of Natural Resources, Mines and Energy for views and/or comments for an application to purchase part of Unallocated State Land, described as Lot 2 on plan AP5118 (commonly referred to as Imparja Hill), area indicated as Area B in drawing CNS20/027 which adjoins the eastern boundary of Lot 6 on plan MPH4568, Mount Isa.

Officer's Recommendation

THAT Council advise the Department of Natural Resources, Mines and Energy that Council offers NO OBJECTION to the application to purchase part of Lot 2 on plan AP5118 (shown as Area B in drawing CNS20/027) subject to the following conditions:

- 1. Area B shall be amalgamated into land, described as Lot 6 on plan MPH4568, and not created as a stand-alone parcel; and
- 2. Due to the existing topography, access to the rear of Lot 6 on plan MPH4568 is only achievable by traversing Unallocated State Land Lot 2 on plan AP5118 and should the State offer formal access to this area via Unallocated State Land Lot 2 on plan AP5118, Council would not agree to the creation of a dedicated/gazetted road; only access via an access easement; and
- 3. Building approval/s and final certification/s are to be obtained for all structures located in proposed **Area**B on drawing CNS20/027 or alternatively to be removed/demolished; and
- 4. All vehicles and debris not wholly contained within Area B in drawing CNS20/027 are to be removed from the Scenic Rim Overlay Area (as referenced in the City of Mount Isa Planning Scheme 2020); and
- 5. All costs associated with the above requirements are to be borne by the applicant or the State and at no cost to Council.

Moved Cr Fortune Seconded Cr Tully

THAT Council advise the Department of Natural Resources, Mines and Energy that Council offers NO OBJECTION to the application to purchase part of Lot 2 on plan AP5118 (shown as Area B in drawing CNS20/027) subject to the following conditions:

- 1. Area B shall be amalgamated into land, described as Lot 6 on plan MPH4568, and not created as a stand-alone parcel; and
- Due to the existing topography, access to the rear of Lot 6 on plan MPH4568 is only achievable by traversing Unallocated State Land Lot 2 on plan AP5118 and should the State offer formal access to this area via Unallocated State Land Lot 2 on plan AP5118, Council would not agree to the creation of a dedicated/gazetted road; only access via an access easement; and
- 3. Building approval/s and final certification/s are to be obtained for all structures located in proposed **Area B** on drawing CNS20/027 or alternatively to be removed/demolished; and
- 4. All vehicles and debris not wholly contained within Area B in drawing CNS20/027 are to be removed from the Scenic Rim Overlay Area (as referenced in the City of Mount Isa Planning Scheme 2020); and
- 5. All costs associated with the above requirements are to be borne by the applicant or the State and at no cost to Council.

VOTE CARRIED OM05/10/20



7.4 - Application for Conversion to Freehold

Folder ID 117847

Provided by Land Use Coordinator, Development and Land Use

Executive Summary

The Department of Natural Resources, Mines and Energy has requested Council's views or requirements in relation to an application for conversion to freehold tenure over the area described as Lot 34 on Crown Plan M758146, Mount Isa.

Officer's Recommendation

<u>THAT</u> Council advise the Department of Natural Resources, Mines and Energy that Council SUPPORTS this application for conversion to Freehold tenure over the land described as Lot 34 on Crown Plan M758146, Mount Isa, with all costs associated with the Freehold conversion to be met by the applicant.

Moved Cr Fortune

Seconded Deputy Mayor Cr Barwick

Officer's Recommendation

<u>THAT</u> Council advise the Department of Natural Resources, Mines and Energy that Council SUPPORTS this application for conversion to Freehold tenure over the land described as Lot 34 on Crown Plan M758146, Mount Isa, with all costs associated with the Freehold conversion to be met by the applicant.

VOTE CARRIED OM06/10/20

Item 8 - Works and Construction - Cr Mick Tully

8.1 - Engineering Services, Monthly Report - September 2020

Folder ID 4650

Provided by A/Director Engineering Services, Engineering Services

Executive Summary

September 2020 Engineering Services Monthly Report presented to Council for information and consideration.

Officer Recommendation

THAT Council receives and accepts the September 2020 Engineering Services Monthly Report.

Moved Cr Tully Seconded Cr MacRae

THAT Council receives and accepts the September 2020 Engineering Services Monthly Report.

VOTE CARRIED OM07/10/20

Item 9 - Beautification, Parks and Gardens - Cr Kim Coghlan

9.1 - Parks and Gardens Monthly Report - September 2020

Folder ID 5512

Provided by A/Director, Engineering Services

Executive Summary

September 2020 Parks and Gardens Monthly Report presented to Council for information and consideration.



Officer's Recommendation

THAT Council receives and accepts the September 2020 Parks and Gardens Monthly Report.

MovedCr CoghlanSecondedCr Fortune

THAT Council receives and accepts the September 2020 Parks and Gardens Monthly Report.

VOTE CARRIED OM08/10/20

9.2 - Gallipoli Park Pump Track and Recreation Development - Project Execution

Folder ID 5108

Provided by Technical Officer, Technical Services

Executive Summary

The project team have successfully commenced the Requirements Stage of the project as per OM07/08/20, with the Community Consultation phase completed on 6 September 2020, and are now seeking Council support to proceed with the execution of the project.

Officer's Recommendation

THAT Council accept the community consultation findings report; and

THAT Council mitigate general community concern for noise levels by replacing the proposed multi-use court with a learn-to-ride style bike track to cater for young children/families; and

THAT Council fully endorse the submission of a Development Application to proceed with the Gallipoli Park Pump Track and Recreation Project.

Moved Cr MacRae

Seconded Deputy Mayor Cr Barwick

THAT Council accept the community consultation findings report; and

THAT Council mitigate general community concern for noise levels by replacing the proposed multi-use court with a learn-to-ride style bike track to cater for young children/families; and

THAT Council fully endorse the submission of a Development Application to proceed with the Gallipoli Park Pump Track and Recreation Project.

VOTE CARRIED OM09/10/20

Item 10 - Tourism, Events, Sport and Recreation, Library - Cr Peta MacRae

10.1 - Library Monthly Report - September 2020

Folder ID 4650

Provided by Coordinator, Library Services

Executive Summary

September 2020 Library Monthly Report presented to Council for information and consideration.

Officer's Recommendation

THAT Council receives and accepts the September 2020 Library Monthly Report.



MovedCr MacRaeSecondedCr Tully

THAT Council receives and accepts the September 2020 Library Monthly Report.

VOTE CARRIED OM10/10/20

10.2 – Tourism and Events Monthly Report – September 2020

Folder ID 4650

Provided by Coordinator, Promotions and Development

Executive Summary

September 2020 Tourism and Events Monthly Report presented to Council for information and consideration.

Officer's Recommendation

THAT Council receives and accepts the September 2020 Tourism and Events Monthly Report

Moved Cr MacRae Seconded Cr Fortune

THAT Council receives and accepts the September 2020 Tourism and Events Monthly Report

VOTE CARRIED OM11/10/20

Cr Tully left the Council Chambers at 12:45pm due to a declarable conflict of interest in Item 10.3, taking no part in the debate or decision on the matter.

10.3 – 2021 International Legends of League Mount Isa Event

Folder ID 4644

Provided by Community Development Officer, Promotions and Development

Executive Summary

A proposal has been received from The International Legends of League (ILOL) to again host the Australian Legends of League rugby league games in Mount Isa in March 2021, after the success of the 2019 Mount Isa event. International Legends of League are seeking financial support from Council toward the event.

Officer's Recommendation

THAT Council approve "in-principle support" of the International Legends of League's proposed 2021 event and;

<u>THAT</u> Council authorise the CEO to negotiate and finalise the details of the event, including costs, conditional to provision at the midyear budget review.

MovedCr MacRaeSecondedCr Coghlan

THAT Council approve "in-principle support" of the International Legends of League's proposed 2021 event and;

THAT Council authorise the CEO to negotiate and finalise the details of the event, including costs, conditional to provision at the midyear budget review.

VOTE CARRIED OM12/10/20



Cr Tully returned to Chambers at 12:46pm.

<u>10.4 – North Queensland Sports Foundation 2020 North Queensland Sportstar Awards – Councillor Delegation</u>

Folder ID 5108

Provided by Community Development Officer, Promotions and Development

Executive Summary

The North Queensland Sports Foundation (NQSF) have launched the 2020 Sportstar Awards Volunteer Awards, acknowledging the great work of volunteers in the sporting arena. This year's awards opened on 23 September 2020 with Council electing to close local nominations on 19 October 2020 to enable the nominations to be assessed and one nominee per category submitted to NQSF by the closing date of 23 October 2020.

Officer's Recommendation

THAT Council nominate Cr Peta MacRae and Cr Paul Stretton to assess the local nominations for the 2020 Sportstar Awards Volunteer Awards and select one nominee per category for submission to the North Queensland Sports Foundation.

Moved Cr MacRae Seconded Cr Fortune

THAT Council nominate Cr Peta MacRae and Cr Paul Stretton to assess the local nominations for the 2020 Sportstar Awards Volunteer Awards and select one nominee per category for submission to the North Queensland Sports Foundation.

VOTE CARRIED OM13/10/20

10.5 - North Queensland Sports Foundation MovelT NQ Program

Folder ID 5108

Provided by Community Development Officer, Promotions and Development

Executive Summary

The North Queensland Sports Foundation (NQSF) have established a partnership with the Western Queensland Primary Health Network (WQPHN), which will allow expansion of the MoveIT NQ project into Mount Isa in 2020/21. The MoveIT program aims to introduce and deliver programs, specifically designed to suit the needs of the Mount Isa community and increase physical activity.

Officer's Recommendation

THAT Council endorse the provision of free community activities through local providers as part of the "MovelT NQ Mount Isa" program 2020/21, with \$15,000 of funding provided by the North Queensland Sports Foundation towards the program.

Moved Cr MacRae

Seconded Deputy Mayor Cr Barwick

<u>THAT</u> Council endorse the provision of free community activities through local providers as part of the "MoveIT NQ Mount Isa" program 2020/21, with \$15,000 of funding provided by the North Queensland Sports Foundation towards the program.

VOTE CARRIED OM14/10/20



Item 11 - Environmental Management – Cr Paul Stretton

11.1 - Approval of Environmental Charge Projects for Financial Year 2020/2021

Folder ID 119116

Provided by Environmental Officer, Environmental Services

Executive Summary

As a part of Council's Environmental Management Plan, the 2020/2021 Annual Implementation Plan for the Environmental Charge and the Environmental Charge Policy, Council is required to undertake Environmental Charge Projects. The Environmental Charge reserve fund will fund these projects and must align with the requirements of the Environmental Charge Policy. For the 2020/2021 financial year, ten (10) Environmental Charge projects have been identified, totalling a budget of \$755,000 to implement all projects this financial year.

Officer's Recommendation

THAT Council approve the Environmental Charge Projects for the 2020/2021 Financial Year for the total budget of \$755,000 to undertake all projects; and

THAT Council will undertake additional community consultation regarding the relocation of the bat colony.

Moved Cr Stretton Seconded Cr Fortune

Officer's Recommendation

THAT Council approve the Environmental Charge Projects for the 2020/2021 Financial Year for the total budget of \$755,000 to undertake all projects; and

THAT Council will undertake additional community consultation regarding the relocation of the bat colony.

VOTE CARRIED OM15/10/20

Item 12 - Corporate and Financial Services, Economic Development, Promotions and Development - Deputy Mayor, Cr Phil Barwick

12.1 - Corporate and Financial Services Monthly Report - September 2020

Folder ID 4755

Provided by Manager, Corporate and Financial Services

Executive Summary

September 2020 Corporate and Financial Services Monthly Report presented to Council for information and consideration.

Officer's Recommendation

THAT Council receives and accepts the September 2020 Corporate and Financial Services Monthly Report.

Moved Deputy Mayor Cr Barwick

Seconded Cr MacRae

THAT Council receives and accepts the September 2020 Corporate and Financial Services Monthly Report.

VOTE CARRIED OM16/10/20



Item 13 - Executive Services - Interim Chief Executive Officer, David Keenan

13.1 - 2020-2021 Annual Operational Plan Update

Folder ID 4987

Provided by Interim Chief Executive Officer, Executive Services

Executive Summary

Under Section 174 (3) of the *Local Government Regulation 2012*, the Chief Executive Officer must present a written assessment to Council, on a quarterly basis, of progress towards implementing the Annual Operational Plan.

Officer's Recommendation

THAT Council adopt the first quarter 2020-2021 Annual Operational Plan as presented.

Moved Deputy Mayor Cr Barwick

Seconded Cr Fortune

THAT Council adopt the first quarter 2020-2021 Annual Operational Plan as presented.

VOTE CARRIED OM17/10/20

13.2 - Updated Councillor Acceptable Request Guidelines V4

Folder ID 117215

Provided by Corporate Governance Coordinator, Executive Services

Executive Summary

Review of the Councillor Acceptable Request Guidelines V4.

Officer's Recommendation

THAT Council adopt the Councillor Acceptable Request Guidelines V4.

Moved Cr Fortune Seconded Cr Tully

THAT Council adopt the Councillor Acceptable Request Guidelines V4.

VOTE CARRIED OM18/10/20

13.3 – Human Rights Policy

Folder ID 117215

Provided by Corporate Governance Coordinator, Executive Services

Executive Summary

Implementation of a new Human Rights Policy.

Officer's Recommendation

THAT Council adopt the Human Rights Policy V1.

Moved Deputy Mayor Cr Barwick

Seconded Cr Tully

THAT Council adopt the Human Rights Policy V1.



VOTE CARRIED OM19/10/20

13.4 - Update of Councillor Gifts and Benefits Policy V2

Folder ID 117215

Provided by Corporate Governance Coordinator, Executive Services

Executive Summary

Review and update of Councils Councillor Gifts and Benefits Policy V2.

Moved Cr Fortune

Seconded Deputy Mayor Cr Barwick

Officer's Recommendation

THAT Council adopt the updated Councillor Gifts and Benefits Policy V2.

VOTE CARRIED OM20/10/20

Item 14 General Business

Nil

Council Adjourned 1:00 pm Council Reconvened 1:15 pm

Close of Meeting

Moved Mayor Cr Slade

Seconded Deputy Mayor Cr Barwick

THAT pursuant to Section 275 of the *Local Government Regulation 2012*, Council resolved that the meeting be closed to the public at 1:16pm for discussion of the following matters:

- (a) "the appointment, dismissal or discipline of the chief executive officer".
- (c) "the local government's budget".
- (g) "negotiations relating to a commercial matter involving the local government for which a public discussion would likely to prejudice the interests of the local government".

VOTE CARRIED OM21/10/20

Opening of Meeting

Moved Mayor Cr Slade Seconded Cr Fortune

<u>THAT</u> pursuant to *Section 275 of the Local Government Regulation 2012*, Council re-open the meeting to the public at 1:41pm.

VOTE CARRIED OM22/10/20



Item 15 Confidential Reports

15.1 – Complaint regarding the Public Official and Senior Executive Employee

Folder ID 5524

Provided by Interim Executive Manager, Executive Services

Executive Summary

For Council to consider a report from the Integrity and Governance Standing Committee.

Officer's Recommendation

THAT Council note this report and the action taken to address concerns raised; and

THAT Council note that processes were developed and are now implemented to ensure compliance with the procurement strategy and good governance;

and

THAT the CEO provide an update to Council within 12 months in relation to procurement and good governance;

and

THAT the Integrity and Governance Standing Committee be disbanded.

Moved Deputy Mayor Cr Barwick

Seconded Cr Fortune

THAT Council note this report and the action taken to address concerns raised;

and

THAT Council note that processes were developed and are now implemented to ensure compliance with the procurement strategy and good governance;

and

THAT the CEO provide an update to Council within 12 months in relation to procurement and good governance;

and

THAT the Integrity and Governance Standing Committee be disbanded.

VOTE CARRIED OM23/10/20

15.2 - Community Grants and Sponsorship Round 1 2019-20

Folder ID 5098

Provided by Community Development Officer, Promotion and Development

Executive Summary

On 31 August 2020, Round 1 of the 2020/21 Community Grants and Sponsorship closed with Council receiving a total of 7 applications; 5 for Community Grants and 2 for Sponsorship. All applications go through a comprehensive process, and procedures have been developed to ensure a fair, open and transparent selection is determined.

Officer's Recommendation

THAT Council award the following organisations to receive the Community Grants and Sponsorship, Round 1 August 2020 funding to:

Community Grants:Mount Isa Filipino Aust. Assoc. Inc.
Mount Isa AFL Inc.

Project/Event
Upgrades to Food Van
Line Marking Equipment Upgrade

Amount \$ 3,200.00 \$ 1,835.45



Jemena Northern Outback

North West Canoe Club Project Outriggers \$ 5,000.00

Mount Isa Judo Academy New Signage and Security Lights \$ 4,816.00

Total \$ 14,851.45

Sponsorship:

Commerce North West Inc. 2020

Business Awards \$ 3,500.00

Zonta Club of Mount Isa International Women's Day

Dinner 2021 \$ 5,000.00

Total \$ 8,500.00

**All amounts are Exclusive of GST (if applicable)

Moved Deputy Mayor Cr Barwick

Seconded Cr Tully

THAT Council award the following organisations to receive the Community Grants and Sponsorship, Round 1 August 2020 funding to:

Community Grants: Project/Event Amount Mount Isa Filipino Aust. Assoc. Inc. Upgrades to Food Van \$ 3,200.00 Mount Isa AFL Inc. Line Marking Equipment Upgrade \$ 1,835.45 North West Canoe Club **Project Outriggers** \$ 5,000.00 Mount Isa Judo Academy New Signage and Security Lights \$ 4,816.00 Total \$ 14,851.45

Sponsorship:

Commerce North West Inc. 2020 Jemena Northern Outback

Business Awards \$3,500.00

Zonta Club of Mount Isa International Women's Day

Dinner 2021 \$ 5,000.00 **Total \$ 8,500.00**

**All amounts are Exclusive of GST (if applicable)

VOTE CARRIED OM24/10/20

15.3 - Asphalting Works at locations within Mount Isa City

Folder ID 96569

Provided by Acting Director, Engineering Services

Executive Summary

A recent inspection of eight streets at locations within the Mount Isa City revealed the need for asphalt overlay repairs due to deterioration of the street surfaces. This work needs to be carried expediently while maintaining a focus on the 'The Sound Contracting Principle – Value for Money'.

Officer's Recommendation

THAT Council awards the combined asphalting works at locations within Mount Isa City 2020-4 Contract to Zafa Asphalting Pty Ltd for the sum of \$503,661 (gst exclusive).

Moved Cr Fortune Seconded Cr Coghlan

<u>THAT</u> Council awards the combined asphalting works at locations within Mount Isa City 2020-4 Contract to Zafa Asphalting Pty Ltd for the sum of \$503,661 (gst exclusive).

VOTE CARRIED OM25/10/20



15.4 - Funding Milestone 2 - Mount Isa Family Fun Precinct Redevelopment (Stage 2)

Folder ID 5108

Provided by Acting Coordinator, Technical Services

Executive Summary

On 20 April 2020, Mount Isa City Council was notified through correspondence from the Minister for State Development, Manufacturing, Infrastructure and Planning that it had passed the Business Case phase of the Queensland Government's Building Our Regions program (Round 5) and was successful in being awarded \$3,756,500 for the Project. As per our contractual arrangement under the Funding Dead of Agreement, Council is required to present the following resolution within three (3) months of signing.

Officer's Recommendation

THAT Council confirms:

- it has budgeted its financial contribution to the project;
- is committed to delivering the project; and
- acknowledges responsibility for any funding shortfall if costs or other contributors change.

Moved Cr Tully Seconded Cr Fortune

THAT Council confirms:

- it has budgeted its financial contribution to the project;
- is committed to delivering the project; and
- acknowledges responsibility for any funding shortfall if costs or other contributors change.

VOTE CARRIED OM26/10/20

15.5 - Materials Order for Soffit Replacement to Civic Centre

Folder ID 4704

Provided by Acting Director, Engineering Services

Executive Summary

The Civic Centre has been identified as having a number of serious deficiencies that have ultimately resulted in a significant loss of safety and functionality. The area requiring most urgent attention is the replacement of the soffits and their immediate framing members following failures of the fixing and subsequent danger to passers-by from falling cladding and framing. This work needs to be carried expediently while maintaining a focus on the 'The Sound Contracting Principle – Value for Money'.

Officer's Recommendation

THAT the ordering of the soffit material to the Civic Centre be separated from the main construction contract to permit a fast track construction of the repairs and avoid builder's margin on a single supplier product.

Moved Cr Tully Seconded Cr Fortune

THAT the ordering of the soffit material to the Civic Centre be separated from the main construction contract to permit a fast track construction of the repairs and avoid builder's margin on a single supplier product.



VOTE CARRIED OM27/10/20

There being no further business the meeting closed at 1:46pm.

Signed by the Chair of the Ordinary Meeting held on Wednesday, 11 November 2020.

Her Worship Mayor Cr Danielle Slade Mayor of Mount Isa



Agenda Notice

Mayor Her Worship Mayor Cr Danielle Slade (Chair)

Councillors Deputy Mayor Cr Phil Barwick

Cr George Fortune Cr Kim Coghlan Cr Mick Tully Cr Paul Stretton Cr Peta MacRae

Notice is hereby given that the Ordinary Meeting of the Mount Isa City Council will be held at the Council Chambers, 23 West Street, Mount Isa on Wednesday, 14 October 2020 commencing at 12:00 pm.

Council Meeting Agenda is attached.

David Keenan Interim Chief Executive Officer

Dated: 12 October 2020 Copied to: Staff required to attend.

Local Government Regulation 2012, Chapter 8 Administration Part 2 Local government meetings and committees

274 Meetings in public unless otherwise resolved

A meeting is open to the public unless the local government or committee has resolved that the meeting is to be closed under section 275.

275 Closed meetings

A local government or committee may resolve that a meeting be closed to the public if its councillors or members consider it necessary to close the meeting to discuss—

- (a) the appointment, discipline or dismissal of the chief executive officer or a senior executive employee;
- (b) industrial matters affecting employees;
- (c) the local government's budget;
- (d) rating concessions;
- (e) legal advice obtained by the local government or legal proceedings involving the local government including, for example, legal proceedings that may be taken by or against the local government;
- (f) matters that may directly affect the health and safety of an individual or group of individuals;
- (g) negotiations relating to a commercial matter involving the local government for which a public discussion would be likely to prejudice the interests of the local government;
- (h) negotiations relating to the taking of land by the local government under the Acquisition of Land Act 1967;
- (i) a matter the local government is required to keep confidential under a law of, or formal arrangement with, the Commonwealth or a State.
- (2) A resolution that a meeting be closed must state the nature of the matters to be considered while the meeting is closed.
- (3) A local government or committee must not make a resolution (other than a procedural resolution) in a closed meeting.

Agenda Contents

Item 1 - Opening of the Meeting / Attendance and Apologies / Acknowledgement of Country

Chair to open the meeting, welcoming those in attendance.

Chair to make note of attendance and apologies for the record of the minutes.

Chair to provide the meeting with an acknowledgement of country.

NOTE: Council's Ordinary Meeting is recorded in accordance with Council's 'Recording of Council Meetings Policy'. Individuals may be recorded and by remaining in the public gallery it is assumed consent is given if their image is inadvertently broadcast.

Item 2 - Council of Clergy Prayer

Council of Clergy Representative Tim Grant of the Baptist Church to provide the meeting with a prayer.

Item 3 - Public Forum

The business of the Agenda is suspended by the Chair to give the public in attendance the opportunity to address the Council.

Item 4 - Conflict of Interest / Material Personal Interest

Councillors are invited to declare any interests in relation to the Agenda, including any late items presented. Councillor interests are noted against the relevant items by the Minutes Clerk for action during the meeting.

Item 5 - Deputations

5.1 - Ms Debra Cassinelli

Folder ID 6435

Chair Mayor, Cr Danielle Slade

Details of Deputation

Ms Cassinelli to present to Council a plan to improve Charlie Stein Park, Pioneer.

Item 6 - Previous Council Meeting Minutes

6.1 - 23 September 2020 Ordinary Meeting Minutes

Folder ID 6435

Chair Mayor, Cr Danielle Slade

Executive Summary

Minutes of the Ordinary Meeting held 23 September 2020 presented to Council to be confirmed.

Officer's Recommendation

THAT the Minutes of the Ordinary Meeting held on 23 September 2020, as received, be confirmed.

6.2 - 30 September 2020 Special Meeting Minutes

Folder ID 6435

Chair Mayor, Cr Danielle Slade

Executive Summary

Minutes of the Special Meeting held 30 September 2020 presented to Council to be confirmed.

Officer's Recommendation

THAT the Minutes of the Special Meeting held on 30 September 2020, as received, be confirmed.

Item 7 - Development and Land Use - Cr George Fortune

7.1 - Development and Land Use Quarterly Report - Quarter 1 - July 2020 - September 2020

File 42235

Provided by Manager, Development and Land Use

Executive Summary

Quarter 1 – July 2020 – September 2020 Development and Land Use Quarterly Report presented to Council for information and consideration.

Officer's Recommendation

<u>THAT</u> Council receives and accepts the Quarter 1 – July 2020 – September 2020 Development and Land Use Quarterly Report.

7.2 - Material Change of Use for Medium Impact Industry, Transport Depot & Caretaker's Dwelling, Reconfiguration of a Lot (1 into 4) & Operational Works (associated with Reconfiguration of a Lot) DA P03-20

File 117956

Provided by Planning Officer, Development and Land Use

Executive Summary

Council has received a development application for retrospective approval of two (2) industrial workshops and a transport depot & caretaker's dwelling. The application also includes the proposal to subdivide the premises into four (4) individual parcels and undertake associated operational works.

Officer's Recommendation

THAT Council APPROVE the retrospective Development Application for a Material Change of Use for two (2) Industrial/Mechanical Workshops, a Haulage Transport Depot & Caretaker's Dwelling, Reconfiguration of a Lot (1 into 4) & Operational Works (associated with Reconfiguration of a Lot) at 23-35 Northridge Road, Mount Isa subject to the following conditions:

MATERIAL CHANGE OF USE		
NUMBER	CONDITION	TIMING
PLANNING	-	
General		
1.	The development shall be carried out generally in accordance with the approved documents, plans and drawings attached to this approval except where conditions of this approval dictate otherwise	At all times
1.	For clarity, any change to the development that is not generally in accordance with the approved plans and drawings must be approved by Council pursuant to a 'change application" under Chapter 3, Part 5, Division2, Subdivision 2 of the Planning Act 2016	
2.	The owner/developer shall bear the cost of all alterations necessary to public utility mains, services or installations necessitated by this approval and such works shall be to Council specifications and satisfaction	At all times
3.	Any gates situated along the road boundary must open inwards onto the applicants/owner's property and not outwards onto Council's road reserve/verge	At all times
Amenity		
4.	At no time will vehicles (including trailers) associated with the uses occurring onsite be permitted to be parked, stored or operated on or within the road reserve	At all times

5.	Front fencing and front gates are to remain constructed of a fencing material that is at a minimum of 50% transparent	At all times
6.	Services and utilities such as air conditioners, hot water systems, garbage bin storage areas and clothes lines located on the first storey of the caretaker's dwelling/office are not to be visible from public view	As specified
7.	The combined 72 onsite carparking spaces as per plans, Shed 1 Carparking Layout Plan June 2020, Shed 2 Carparking Layout Plan June 2020 & Shed 3 Carparking Layout Plan June 2020, shall be provided and maintained for the life of the development	At all times
Landscap	ing	
8.	Landscaping is to be installed as per plan – Overall Site Plan - April 2020 – MT190-0123/C1	Within three (3) months of approval
9.	An automatic water irrigation system for all approved landscaping (including the verge) shall be installed to promote sustainability and shall be maintained by the owner for the life of the development	At all times
10.	The owner shall provide ongoing maintenance of the landscaping to ensure it is neat and tidy and not overgrown and/or unsightly for the life of the development	At all times
11.	Where the owner/developer is proposing to landscape the verge with anything other than turf, a Landscaping Plan is required to provided prior to installation for Council approval. Landscaping Plan(s) to include proposed species, pot sizes and areas of hard landscaping (if any)	As specified
12.	Landscaping shall be in accordance with the Landscaping Code of the City of Mount Isa Planning Scheme 2020	At all times
ENVIRON	MENTAL SERVICES	
	The operator must achieve the 'general environmental duty' to mitigate any environmental harm and/or nuisance described under the <i>Environmental Protection Act 1994</i> .	At all times
	(a) there is no discharge to land or water of contaminants that may harm the environment or create a nuisance from the operation of the activity	
13.	(b) there is no discharge to air of contaminants that may harm the environment or create a nuisance from the operation of the activity	
	(c) noise nuisance is prevented or minimised at noise sensitive places	
	(d) Waste production and disposal must be minimised and waste must be managed so it does not harm the environment or create a nuisance from the operation of the activity.	
14.	Chemicals and other liquids such as fuels, solvents, oils, batteries and coolants must be kept within a secondary containment system that is impervious to the materials stored within it and must be managed to prevent the release of contaminants to waters or land	At all times

15.	All waste generated in carrying out the activity must be reused, recycled or lawfully disposed of offsite	At all times
16.	The release of dust and/or particulate matter resulting from the activity must not cause environmental harm or cause environmental nuisance at any nuisance sensitive or commercial place	At all times
17.	A contaminant must not be placed in a position where it could reasonably be expected to move or wash into a roadside gutter, stormwater drain or waters	At all times
	Contaminants from the activities must not be released to land. Examples of methods that could be used to manage contaminants include:	At all times
18.	 (a) Using an impervious groundsheet to catch drips during maintenance of vehicles. The groundsheet should be large enough to catch any spill from the particular vehicle or component being worked on; 	
10.	(b) Using dry methods in cleaning the groundsheet;	
	(c) Using a waste oil collection tray during oil changes; and	
	(d) Collecting wastewater and other liquids from cleaning and disposing of properly	
19.	Prevent/minimise the emission of noise that causes or is likely to cause environmental nuisance at sensitive or commercial place.	At all times
13.	All work must be undertaken within the prescribed timeframe as mentioned in <i>Environmental Protection Act 1994</i> , i.e. on a business day or Saturday, between 6.30am and 6.30pm.	
ENGINEER	ENGINEERING	
General		
20.	Any washdown activities shall require a separate Plumbing and Drainage Application and approval for the washdown bay water treatment system in accordance with the <i>Plumbing and Drainage Act 2002</i>	As specified
21.	The owner/developer shall meet the requirements of the Queensland Fire Service for provision of fire fighting for the development	At all times
Waste	ste	
22.	Refuse container storage areas are: (a) located on-site; and (b) not located within any required setback or landscaping areas; and (c) not located within a flood hazard area; and (d) screened from public view, by a solid fence or wall that is 1.8 metres in height, measured from ground level; and (e) provided on an imperviously sealed pad that	Prior to commencement of use and then maintained
	drains to an approved waste disposal system; and (f) provided with a tap; and	

	(g) large enough to accommodate at least one standard industrial refuse bin of a size appropriate to the nature and scale of the refuse generated by the use	
23.	Development provides for the on-site collection, treatment and disposal of liquid waste and other potential contamination sources and provides for spills to be wholly contained and retained on-site for subsequent removal and disposal by an approved means	At all times
24.	A dedicated refuse storage area is to be provided for the caretaker's dwelling compliant with the following: (a) located directly adjacent the dwelling; (b) not located within any required setbacks from an adjoining land use or road boundary; and (c) screened from view by a minimum 1.8-metre-high solid fence or wall; and (d) provided on an imperviously sealed pad that drains to an approved waste disposal system; and (e) provided with a lockable tap within 5 metres; and (f) large enough to accommodate at least one standard commercial refuse bin (if required) that is of a size appropriate to the nature and scale of the use	Completed within two (2) months of this approval, then maintained at all times
Filling and	Excavation	
25.	 Prior to commencement of works, undertake all civil works in general compliance with the approved plans ensuring: a) All fill material to be placed on the site is to comprise only natural earth and rock and is to be free of contaminants and noxious, hazardous, deleterious and organic materials. b) Filling does not exceed 0.3 metres above natural ground level at any point. c) Excavation or filling does not change existing ground levels by 1 metre or more of any part of the land or where any drainage paths are affected. d) Where earthworks result in a ground surface level at the boundary of an allotment which differs by more than 100 millimetres from the ground surface level at the corresponding location on an adjoining lot, a retaining structure is to be provided, either to retain the new work to prevent collapse onto adjoining land, or to retain the pre-existing earth material on adjoining land to prevent collapse e) Retaining structures which are equal to or more than 1-metre-high are to be constructed in accordance with a design certified by a RPEQ f) Provide RPEQ certification of compliance that the earthworks have been completed in accordance with the approved earthworks plan 	Prior to the commencement of works; or where existing, any compliance rectification works to be completed within two (2) months of this approval
26.	Any fill, including fill batters and earth bunds/diversion channels, must be solely contained within the development site. Fill cannot be placed on adjacent properties without providing Council with written permission from the respective property owner(s)	At all times
27.	While site/building works is occurring and until all exposed soil areas are permanently stabilised against erosion, minimise on-site erosion and the release of	While site/building works is

	sediment or sediment laden stormwater from the site and works areas at all times in accordance with IECA Australasia Best Practice Erosion and Sediment Control Guidelines (November 2008) and to the satisfaction of Council	occurring and until all exposed soil areas are permanently stabilised against erosion
28.	As the excavation and filling of each section of the <i>site</i> is completed it is to be rehabilitated ensuring: a) The final surface of the <i>site</i> is topsoiled, sloped, drained and vegetated or otherwise treated to minimise erosion, infiltration and to prevent ponding of stormwater. b) Rehabilitation ensures that the <i>site</i> is stable and poses no threat to ground or surface water quality	
Access, G	rades, Manoeuvring, Carparks and Signs	
29.	Provide appropriate dust suppression measures onsite and on access road to prevent dust nuisance	At all times
30.	All vehicular access to the site shall be contained within the sealed portions of the road and the subject site's driveways and shall respect all legislative road use requirements for the two-way road.	At all times
31.	Construct a hardstand for nominated areas where heavy vehicles will be driven and parked. Construct a pavement of minimum local access street classification standards (including associated drainage) to all areas where light motor vehicles will be driven or parked. Light vehicle access and carpark areas are to have a durable, dust free surface. This requires all surfaces to be sealed, concreted or paved; Note: The submitted drawings are not consistent with the planning scheme requirements regarding light vehicle access and carpark areas.	Completed within six (6) months of Council approval of the Traffic Management Layout plan and then maintained for the life of the development
32.	All vehicular activities in relation to the use of the development shall be accommodated within each site including but not limited to; a) All loading and unloading; b) Any commercial vehicle servicing the site;	At all times
33.	c) Any customers, visitors to the site The site entry, exits and internal driveways shall be signed and delineated in accordance with the Manual of Uniform Traffic Control Devices and Austroads;	Completed within six (6) months of Council approval of the Traffic Management Layout plan and then maintained for the life of the development
34.	The developer shall provide a fully detailed traffic management layout within two (2) months for Council approval demonstrating: a) Safety controls and/or segregation of Light Vehicle parking bays and parking aisle from Heavy Vehicle circulation ways b) Fully dimensioned internal driveways and car parks in compliance with AS/NZS 2890 (Off-street Car Parking) unless otherwise approved	Within two (2) months of approval

	c) Location and type of all road and directional signage for both the site and entry/exits in compliance with the Manual of Uniform Traffic Control Devices and Austroads d) Safe podestrian movements from parking bays to all	
	d) Safe pedestrian movements from parking bays to all structures	
	e) Review conflicts of vehicle paths.	Mithin air (C)
35.	 Once a traffic management layout has been approved by Council, the developer shall construct/implement all works within six (6) months of approval ensuring; a) Construct a pavement (including associated drainage) to any new areas where motor vehicles will be driven or parked. Vehicle access and carpark areas are to have a durable, dust free surface. This requires all surfaces to be sealed, concreted or paved. b) Manoeuvring on-site for all types of vehicles to be used for this development. c) The internal driveways and car parks shall be provided in accordance with AS/NZS 2890.1 (Offstreet Car Parking). d) Disabled car parking shall be provided in accordance with AS 1428.1-2009. e) accordance with AS 1428.1-2009. f) The internal paved areas are to be signed and delineated in accordance with the approved plans and Manual of Uniform Traffic Control Devices. 	Within six (6) months of approval
36.	The developer shall ensure that the dedicated caretaker carparks are directly adjacent the dwelling and that pedestrians are not required to cross any parking aisles or heavy vehicle circulation ways to gain access to the main caretaker's entrance	
37.	Prior to commencement of use, obtain a 'Works on Council Property' approval from Council and construct all crossovers demonstrated on approved layout plans	
Stormwate	er	
38.	Complete and implement the works in accordance with the approved Stormwater Management Plan Document – Concept Post Development Stormwater Management Plan – MT190-0123/PSM2	Within three (3) months of approval
Maintain the dimensions of detention basins in accordance with the approved plan to ensure non-worsening of the existing flow regime to properties that are upstream and downstream of the site.		At all times
Sewerage		
40.	A separate Plumbing and Drainage Application and Approval is required for any new on-site sewerage disposal system and/or wastewater treatment systems in accordance with the <i>Plumbing and Drainage Act 2002</i>	Within one (1) month of Council approval
	Note: Where the approved development's demand exceeds 21 Equivalent Persons, a permit for an Environmentally Relevant Activity (ERA) 63 will be	

required from the Department of Environment and Heritage Protection.		
COMPLIANCE WITH CONDITIONS		
41.	Within six (6) months of approval the owner/developer is to contact Council to arrange a compliance inspection of the property to assess compliance with the Assessment Manager's Conditions of Approval and the approved plans.	Within six (6) months of approval

NUMBER	CONDITION	TIMING
		TIMING
PLANNING		
General		
	The development shall be carried out generally in accordance with the approved documents, plans and drawings attached to this approval except where conditions of this approval dictate otherwise.	At all times
1.	For clarity, any change to the development that is not generally in accordance with the approved plans and drawings must be approved by Council pursuant to a 'change application" under Chapter 3, Part 5, Division2, Subdivision 2 of the Planning Act 2016	
2.	The developer/owner is required to reinstate the true eastern property boundary and remove encroachments from Lot 28 on RP734222 or alternatively negotiate purchase of the subject portion from owner of Lot 28 on RP734222 with the formal survey plan lodged for Council endorsement to reflect one or the other	Prior to Council endorsement of formal survey plan.
ENGINEER	RING	
General		
3.	The developer shall ensure every allotment has its own independent energy supply by: (a) Connecting to the reticulated electricity infrastructure network; or	Prior to Council endorsement of formal survey plan.
0.	(b) An alternative energy supply is provided in accordance with the standards of the relevant regulatory authority.	piari.
4.	The developer is to demonstrate to Council's satisfaction, that electricity and telecommunications are available to serve all allotments or that an agreement exists between the applicant and the service provider. Any works or installation of infrastructure in relation to provision of these services shall be at the owner/developer's expense	Prior to endorsement of survey plans
5.	The developer shall supply each allotment with its own independent telecommunications connection.	Prior to Council endorsement of formal survey plan.
6.	Any shared services traversing another allotment(s) will require the creation of an easement as part of the formal survey plan(s) for subdivision	Prior to Council endorsement of formal survey plan

	The Section of the Section of the Investment of		
7.	The installation and maintenance of underground services shall meet all standards set out in the current 'City of Mount Isa Planning Scheme' Engineering Works and Services Policy, Australian Standards, Building Code of Australia and all relevant legislation	At all times	
8.	Each lot's public utilities are located and installed so that they do not interfere with public access by pedestrians or vehicles on public roads	At all times	
Access, G	rades, Maneuvering, Carparks and Signs		
9.	A dedicated access between the road carriageway and the property boundary (crossover) shall be provided to each allotment. Crossovers shall be installed as per the following: (a) Any new crossovers/driveways must comply with regulations and permits in relation to works on Council property and the developer shall obtain a 'Works on Council Property' approval (b) Any driveway/crossover must provide a minimum 1.0m clearance from any electricity poles (c) Crossovers shall be installed at all approved accesses to each created allotment. All crossovers shall be designed and constructed in accordance with the IPWEAQ standard drawings for commercial driveways	Prior to Council endorsement of formal survey plan	
Stormwate	er		
10.	The developer/owner shall formally create easements over the stormwater disposal system and associated drainage servicing all four (4) allotments. The easement documentation must clearly identify each lot's responsibilities of the ongoing maintenance and disbursement of associated costs.	Prior to Council endorsement of formal survey plan	
11.	All costs associated with the creation of the easement (including registration) shall be at the developer/owner's expense and at no cost to Council. The developer shall implement all stormwater management works to the satisfaction of Council.	Prior to Council endorsement of	
Water		formal survey plan	
vvater		Prior to Council	
12.	The developer shall provide each created allotment with its own independent appropriately sized single water service connection and meter assembly / meter box to service the development.	Prior to Council endorsement of formal survey plan	
	Note: Any new or changes to existing water services require an 'Application for Water Service' to be lodged with Council.		
13.	Prior to endorsement of survey plans, the developer shall provide separate water connections to each allotment in accordance with the Engineering Works and Services Planning Scheme Policy and at the owner/developer's expense. All house drainage and water services, that service the buildings, are to be contained within the boundaries of each separate allotment.	Prior to Council endorsement of formal survey plar	
Sewerage			
14.	Prior to endorsement of survey plans , an as-built services plan for stormwater, water and sewer infrastructure shall be provided to Council at the developer's expense.	Prior to endorsement of plans	
COMPLIAN	COMPLIANCE WITH CONDITIONS		

Ī			Prior to endorsem
		owner/developer is to contact Council to arrange a compliand	of plans
	15.	inspection of the property to assess compliance with the	
		Assessment Manager's Conditions of Approval and the	
		approved plans	

7.3 - Application to Purchase Part of Unallocated State Land described as Area B on Lot 2 on plan AP5118 (forms part of land commonly referred to as Imparja Hill, Mount Isa)

File 120132

Provided by Land Use Coordinator, Development and Land Use

Executive Summary

Council has received a request from the Department of Natural Resources, Mines and Energy for views and/or comments for an application to purchase part of Unallocated State Land, described as Lot 2 on plan AP5118 (commonly referred to as Imparja Hill), area indicated as Area B in drawing CNS20/027 which adjoins the eastern boundary of Lot 6 on plan MPH4568, Mount Isa.

Officer's Recommendation

<u>THAT</u> Council advise the Department of Natural Resources, Mines and Energy that Council offers NO OBJECTION to the application to purchase part of Lot 2 on plan AP5118 (shown as Area B in **drawing CNS20/027)** subject to the following conditions:

- 1. Area B shall be amalgamated into land, described as Lot 6 on plan MPH4568, and not created as a standalone parcel; and
- 2. Due to the existing topography, access to the rear of Lot 6 on plan MPH4568 is only achievable by traversing Unallocated State Land Lot 2 on plan AP5118 and should the State offer formal access to this area via Unallocated State Land Lot 2 on plan AP5118, Council would not agree to the creation of a dedicated/gazetted road; only access via an access easement; and
- 3. Building approval/s and final certification/s are to be obtained for all structures located in proposed Area B on drawing CNS20/027 or alternatively to be removed/demolished; and
- 4. All vehicles and debris not wholly contained within Area B in drawing CNS20/027 are to be removed from the Scenic Rim Overlay Area (as referenced in the City of Mount Isa Planning Scheme 2020); and
- 5. All costs associated with the above requirements are to be borne by the applicant or the State and at no cost to Council.

7.4 - Application for Conversion to Freehold

File 117847

Provided by Land Use Coordinator, Development and Land Use

Executive Summary

The Department of Natural Resources, Mines and Energy has requested Council's views or requirements in relation to an application for conversion to freehold tenure over the area described as Lot 34 on Crown Plan M758146, Mount Isa.

Officer's Recommendation

<u>THAT</u> Council advise the Department of Natural Resources, Mines and Energy that Council SUPPORTS this application for conversion to Freehold tenure over the land described as Lot 34 on Crown Plan M758146, Mount Isa, with all costs associated with the Freehold conversion to be met by the applicant.

Item 8 - Works and Construction - Cr Mick Tully

8.1 - Engineering Services, Monthly Report - September 2020

Folder ID 4650

Provided by A/Director Engineering Services, Engineering Services

Executive Summary

September 2020 Engineering Services Monthly Report presented to Council for information and consideration.

Officer Recommendation

THAT Council receives and accepts the September 2020 Engineering Services Monthly Report.

Item 9 - Youth, Beautification, Parks and Gardens - Cr Kim Coghlan

9.1 - Parks and Gardens Monthly Report - September 2020

Folder ID 5512

Provided by A/Director, Engineering Services

Executive Summary

September 2020 Parks and Gardens Monthly Report presented to Council for information and consideration.

Officer's Recommendation

THAT Council receives and accepts the September 2020 Parks and Gardens Monthly Report.

LATE 9.2 - Gallipoli Park Pump Track and Recreation Development – Project Execution

Folder ID 5108

Provided by Technical Officer, Technical Services

Executive Summary

The project team have successfully commenced the Requirements Stage of the project as per OM07/08/20, with the Community Consultation phase completed on 6 September 2020, and are now seeking Council support to proceed with the execution of the project.

Officer's Recommendation

THAT Council accept the community consultation findings report; and

THAT Council mitigate general community concern for noise levels by replacing the proposed multi-use court with a learn-to-ride style bike track to cater for young children/families; and

THAT Council fully endorse the submission of a Development Application to proceed with the Gallipoli Park Pump Track and Recreation Project.

Item 10 - Tourism, Events, Sport and Recreation, Library - Cr Peta MacRae

10.1 - Library Monthly Report - September 2020

Folder ID 4650

Provided by Coordinator, Library Services

Executive Summary

September 2020 Library Monthly Report presented to Council for information and consideration.

Officer's Recommendation

THAT Council receives and accepts the September 2020 Library Monthly Report.

10.2 – Tourism and Events Monthly Report – September 2020

Folder ID 4650

Provided by Coordinator, Promotions and Development

Executive Summary

September 2020 Tourism and Events Monthly Report presented to Council for information and consideration.

Officer's Recommendation

THAT Council receives and accepts the September 2020 Tourism and Events Monthly Report

10.3 - 2021 International Legends of League Mount Isa Event

Folder ID 4644

Provided by Community Development Officer, Promotions and Development

Executive Summary

A proposal has been received from The International Legends of League (ILOL) to again host the Australian Legends of League rugby league games in Mount Isa in March 2021, after the success of the 2019 Mount Isa event. International Legends of League are seeking financial support from Council toward the event.

Officer's Recommendation

THAT Council approve "in-principle support" of the International Legends of League's proposed 2021 event and;

THAT Council authorise the CEO to negotiate and finalise the details of the event, including costs, conditional to provision at the midyear budget review.

10.4 - North Queensland Sports Foundation 2020 North Queensland Sportstar Awards - Councillor Delegation

Folder ID 5108

Provided by Community Development Officer, Promotions and Development

Executive Summary

The North Queensland Sports Foundation (NQSF) have launched the 2020 Sportstar Awards Volunteer Awards, acknowledging the great work of volunteers in the sporting arena. This year's awards opened on 23 September 2020 with Council electing to close local nominations on 19 October 2020 to enable the nominations to be assessed and one nominee per category submitted to NQSF by the closing date of 23 October 2020.

Officer's Recommendation

THAT Council nominate Cr Peta MacRae and Cr Paul Stretton to assess the local nominations for the 2020 Sportstar Awards Volunteer Awards and select one nominee per category for submission to the North Queensland Sports Foundation.

10.5 - North Queensland Sports Foundation MovelT NQ Program

Folder ID 5108

Provided by Community Development Officer, Promotions and Development

Executive Summary

The North Queensland Sports Foundation (NQSF) have established a partnership with the Western Queensland Primary Health Network (WQPHN), which will allow expansion of the MoveIT NQ project into Mount Isa in 2020/21. The MoveIT program aims to introduce and deliver programs, specifically designed to suit the needs of the Mount Isa community and increase physical activity.

Officer's Recommendation

THAT Council endorse the provision of free community activities through local providers as part of the "MoveIT NQ Mount Isa" program 2020/21, with \$15,000 of funding provided by the North Queensland Sports Foundation towards the program.

Item 11 - Environmental Management - *Cr Paul Stretton*

11.1 - Approval of Environmental Charge Projects for Financial Year 2020/2021

Folder ID 119116

Provided by Environmental Officer, Environmental Services

Executive Summary

As a part of Council's Environmental Management Plan, the 2020/2021 Annual Implementation Plan for the Environmental Charge and the Environmental Charge Policy, Council is required to undertake Environmental Charge Projects. The Environmental Charge reserve fund will fund these projects and must align with the requirements of the Environmental Charge Policy. For the 2020/2021 financial year, ten (10) Environmental

Charge projects have been identified, totaling a budget of \$755,000 to implement all projects this financial year.

Officer's Recommendation

THAT Council approve the Environmental Charge Projects for the 2020/2021 Financial Year for the total budget of \$755,000 to undertake all projects; and

THAT Council will undertake additional community consultation regarding the relocation of the bat colony.

Item 12 – Corporate and Financial Services, Economic Development, Promotions and Development - Deputy Mayor, Cr Phil Barwick

12.1 - Corporate and Financial Services Monthly Report - September 2020

Folder ID 4755

Provided by Manager, Corporate and Financial Services

Executive Summary

September 2020 Corporate and Financial Services Monthly Report presented to Council for information and consideration.

Officer's Recommendation

THAT Council receives and accepts the September 2020 Corporate and Financial Services Monthly Report.

Item 13 - Executive Services - Interim Chief Executive Officer, David Keenan

13.1 - 2020-2021 Annual Operational Plan Update

Folder ID 4987

Provided by Interim Chief Executive Officer, Executive Services

Executive Summary

Under Section 174 (3) of the *Local Government Regulation 2012*, the Chief Executive Officer must present a written assessment to Council, on a quarterly basis, of progress towards implementing the Annual Operational Plan.

Officer's Recommendation

THAT Council adopt the first guarter 2020-2021 Annual Operational Plan as presented.

13.2 - Updated Councillor Acceptable Request Guidelines V4

Folder ID 117215

Provided by Corporate Governance Coordinator, Executive Services

Executive Summary

Review of the Councillor Acceptable Request Guidelines V4.

Officer's Recommendation

THAT Council adopt the Councillor Acceptable Request Guidelines V4

13.3 - Human Rights Policy

Folder ID 117215

Provided by Corporate Governance Coordinator, Executive Services

Executive Summary

Implementation of a new Human Rights Policy.

Officer's Recommendation

THAT Council adopt the Human Rights Policy V1

15.3 - Asphalting Works at locations within Mount Isa City

Folder ID 96569

Provided by Acting Director, Engineering Services

Executive Summary

A recent inspection of eight streets at locations within the Mount Isa City revealed the need for asphalt overlay repairs due to deterioration of the street surfaces. This work needs to be carried expediently while maintaining a focus on the 'The Sound Contracting Principle – Value for Money'.

Reason for Confidentiality

This report is **CONFIDENTIAL** in accordance with *Section 275(1)(g)* of the Local Government Regulation 2012, which permits the meeting to be closed to the public for business relating to the following

(g) "negotiations relating to a commercial matter involving the local government for which a public discussion would likely to prejudice the interests of the local government".

15.4 – Funding Milestone 2 - Mount Isa Family Fun Precinct Redevelopment (Stage 2) Folder ID 5108

Provided by Acting Coordinator, Technical Services

Executive Summary

On 20 April 2020, Mount Isa City Council was notified through correspondence from the Minister for State Development, Manufacturing, Infrastructure and Planning that it had passed the Business Case phase of the Queensland Government's Building Our Regions program (Round 5) and was successful in being awarded \$3,756,500 for the Project. As per our contractual arrangement under the Funding Dead of Agreement, Council is required to present the following resolution within three (3) months of signing.

Reason for Confidentiality

This report is **CONFIDENTIAL** in accordance with *Section 275(1)(c)* of the Local Government Regulation 2012, which permits the meeting to be closed to the public for business relating to the following

(c) "the local government's budget".

15.5 - Materials Order for Soffit Replacement to Civic Centre

Folder ID 4704

Provided by Acting Director, Engineering Services

Executive Summary

The Civic Centre has been identified as having a number of serious deficiencies that have ultimately resulted in a significant loss of safety and functionality. The area requiring most urgent attention is the replacement of the soffits and their immediate framing members following failures of the fixing and subsequent danger to passers-by from falling cladding and framing. This work needs to be carried expediently while maintaining a focus on the 'The Sound Contracting Principle – Value for Money'.

Reason for Confidentiality

This report is **CONFIDENTIAL** in accordance with Section 275(1)(g) of the Local Government Regulation 2012, which permits the meeting to be closed to the public for business relating to the following

(g) "negotiations relating to a commercial matter involving the local government for which a public discussion would likely to prejudice the interests of the local government".

Meeting close



Minutes of the Ordinary Meeting Of the Mount Isa City Council Wednesday, 23 September 2020 Unconfirmed Minutes

Location: Council Chambers, 23 West Street, Mount Isa

Commenced: 12:00 pm

Attendees:

Mayor Her Worship Mayor Cr Danielle Slade (Chair)

Councillors Deputy Mayor Cr Phil Barwick

Cr George Fortune Cr Mick Tully Cr Paul Stretton Cr Peta MacRae

Executive Mrs S Ibardolaza

Mr C Johnstone

- A/Director Engineering Services

- Chief Executive Officer

Ms K MacClure

- Director Financial and Corporate Services

Staff Ms L Jameson - Media Officer

Minutes Clerk Mrs C Baxter - Senior Executive Assistant Executive Services

Apologies Cr Kim Coghlan

Mr J Hart

- Director Compliance and Utilities Services

Item 1 - Mayor's Welcome / Attendance and Apologies / Acknowledgement of Country

Her Worship Mayor Cr Danielle Slade opened the meeting and welcomed all those present. Mayor Cr Slade provided the meeting with an acknowledgement of country. Mayor Cr Slade advised this Ordinary Meeting is being recorded in accordance with Council's 'Recording of Council Meeting' Policy.

Moved Mayor Cr Slade Seconded Deputy Mayor Barwick

<u>THAT</u> in accordance with Section 276 of the Local Government Regulation 2012, the following participants will be taking part in this meeting via teleconference and will be noted as in attendance:

Interim Executive Manager, Justin Commons

VOTE CARRIED OM18/09/20



Item 2 - Council of Clergy Opening Prayer

The Council of Clergy Representative Laurilso-Ahu of the Lutheran Church opened the meeting with a prayer.

Item 3 - Public Forum

Nil

Item 4 - Conflict of Interest / Material Personal Interest

Councillors are invited to declare any interests in relation to the Agenda, including any late items presented. Councillor interests are noted against the relevant items by the Minutes Clerk for action during the meeting.

Mayor Cr Slade declared a perceived conflict of interest in 14.1 – Correspondence – Request to establish ALP Sub Committee of the 100 Years Celebration Committee she is a member of the ALP.

Cr Tully declared a perceived conflict of interest in 15.2 – Council Engaged Legal Representative Firm as he has a relation with a connection to McInnes Wilson Lawyers.

Item 5 - Presentations

5.1 Young People Ahead Youth and Community Services Inc. (YPA)

Folder ID 6435

Details of Deputation

Mr Alvin Hava presented to Council regarding Lake Moondarra Youth Camp options.

Item 6 - Previous Council Meeting Minutes

6.1 - 9 September 2020 Ordinary Meeting Minutes

Folder ID 6435

Chair Mayor, Cr Danielle Slade

Executive Summary

Minutes of the Ordinary Meeting held 9 September 2020 presented to Council to be confirmed.

Officer's Recommendation

THAT the Minutes of the Ordinary Meeting held on 9 September 2020, as received, be confirmed.

Moved Cr Stretton

Seconded Deputy Mayor Cr Barwick

THAT the Minutes of the Ordinary Meeting held on 9 September 2020 be amended to include the following transcript read by Mayor Cr Slade during Item 14.1 Mount Isa City Council Youth Portfolio.

"As I see it, on Saturday 28th March, the people of Mount Isa elected a Mayor and Councillors to run the affairs of the city for the next four years. I accepted the results of the election, as I should have, and its quite apparent that some people have not accepted me as the Mayor of this City and the Chairman of this Council. All the portfolios and representations of Council external committees were decided upon by those members of the Progress Mount Isa Team without any consultation with me, as Mayor of this City.



But in your haste to fill these positions you left out one portfolio, mainly Youth. It is concerning that the Councillor who held the position of Youth on the previous Council had forgotten it. In fact, it concerning that all of the Progress Mount Isa Team forgot it.

I am the Mayor of Mount Isa, in fact, I am the Chairman of the Mount Isa City Council. Can anybody really believe that the chairman of any board would be kept in the dark of the activities of his or her board. Councillors, this Council can't continue the way we are going. We have been elected to run the affairs of Mount Isa. We have been elected to ensure this great city prospers. And it won't unless we start working together.

We can all have our differences, and we should have discussions and debate, but at the end of the day decisions have to be taken on what's best for Mount Isa.

I love this city, as I'm sure each and every one of you do and share the same passion. Things have to change and I give notice that unless there is an improvement in the way this Council operates, and this includes all areas, then I will call upon the Minster for Local Government to appoint a special advisor to look into the way this Council is being operated.

Mount Isa is hurting. And Mount Isa was hurting long before this pandemic came into play. It's our role now to stand up and help rebuild this city, it's our role to ensure this Council is the best Council in the country, and we owe this to our staff. It's our role to ensure that we fix the issues and leave a legacy of cost saving.

Now this statement is a genuine, a genuine attempt by me, as Mayor of Mount Isa, the Chairman of Mount Isa City Council, to appeal for some unity and for us all to work together.

I'm not suggesting we agree on every issue, but I am suggesting, and maybe demanding, that we show each other respect, kindness and make our decisions based on what's best for the people of Mount Isa.

And with that said, I would like to put forward the motion 'THAT Council discuss and distribute the portfolios for the Mount Isa City Council and the external committees at a meeting when all Councillors can be available under open business'. Will anyone second this motion"

VOTE CARRIED OM19/09/20

6.2 - 16 September 2020 Special Meeting Minutes

Folder ID 6435

Chair Mayor, Cr Danielle Slade

Executive Summary

Minutes of the Special Meeting held 16 September 2020 presented to Council to be confirmed.

Officer's Recommendation

THAT the Minutes of the Special Meeting held on 16 September 2020, as received, be confirmed.

MovedCr MacRaeSecondedCr Tully

THAT the Minutes of the Special Meeting held on 16 September 2020, as received, be confirmed.

VOTE CARRIED OM20/09/20

Item 7 - Business Development and Town Planning – Cr George Fortune

Nil reports for consideration.



Item 8 - Works and Construction - Cr Mick Tully

Nil reports for consideration.

Item 9 - Beautification, Parks and Gardens - Cr Kim Coghlan

Nil reports for consideration.

Item 10 - Tourism, Events, Sport and Recreation, Library - Cr Peta MacRae

Nil reports for consideration.

Item 11 - Environmental Management – Cr Paul Stretton

11.1 - Water and Sewer Report Monthly Report - August 2020

Folder ID 5977

Provided by Team Leader Water and Sewerage Services, Leigh Yarnell

Executive Summary

August 2020 Water and Sewer Monthly Report presented to Council for information and consideration.

Officer's Recommendation

THAT Council receives and accepts the August 2020 Water and Sewer Monthly Report.

Moved Cr Stretton Seconded Cr MacRae

THAT Council receives and accepts the August 2020 Water and Sewer Monthly Report.

VOTE CARRIED OM21/09/20

11.2 - Waste Management Monthly Report - August 2020

Folder ID 18570

Provided by Team Leader Waste Management, Sam Wylie

Executive Summary

August 2020 Waste Management Monthly Report presented to Council for information and consideration.

Officer's Recommendation

THAT Council receives and accepts the August 2020 Waste Management Monthly Report.

Moved Cr Stretton Seconded Cr Tully

THAT Council receives and accepts the August 2020 Waste Management Monthly Report.

VOTE CARRIED OM22/09/20



11.3 – Environmental Services Monthly Report – August 2020

Folder ID 5456

Provided by Coordinator Environmental Services, Priviledge Mapiye

Executive Summary

August 2020 Environmental Services Monthly Report presented to Council for information and consideration.

Officer's Recommendation

THAT Council receives and accepts the August 2020 Environmental Services Monthly Report.

Moved Cr Stretton Seconded Cr Fortune

THAT Council receives and accepts the August 2020 Environmental Services Monthly Report.

VOTE CARRIED OM23/09/20

11.4 - Local Laws Monthly Report - August 2020

Folder ID 5977

Provided by Local Laws Specialist, Lani Vincent

Executive Summary

August 2020 Local Laws Monthly Report presented to Council for information and consideration.

Officer's Recommendation

THAT Council receives and accepts the August 2020 Local Laws Monthly Report.

Moved Cr Stretton

Seconded Deputy Mayor Cr Barwick

THAT Council receives and accepts the August 2020 Local Laws Monthly Report.

VOTE CARRIED OM24/09/20

Item 12 - Corporate and Financial Services, Economic Development, Promotions and Development - Deputy Mayor, Cr Phil Barwick

12.1 - Customer Service Monthly Report - August 2020

Folder ID 4755

Provided by Coordinator Customer Service, Donna Olivero

Executive Summary

August 2020 Customer Service Monthly Report presented to Council for information and consideration.

Officer's Recommendation

THAT Council receives and accepts the August 2020 Customer Service Monthly Report.

Moved Deputy Mayor Cr Barwick

Seconded Cr Tully

THAT Council receives and accepts the August 2020 Customer Service Monthly Report.

VOTE CARRIED OM25/09/20



12.2 - Corporate and Financial Services Monthly Report - August 2020

Folder ID 4755

Provided by Manager Corporate and Financial Services, Philip Mason

Executive Summary

August 2020 Corporate and Financial Services Monthly Report presented to Council for information and consideration.

Officer's Recommendation

THAT Council receives and accepts the August 2020 Corporate and Financial Services Monthly Report.

Moved Deputy Mayor Cr Barwick

Seconded Cr Tully

THAT Council receives and accepts the August 2020 Corporate and Financial Services Monthly Report.

VOTE CARRIED OM26/09/20

12.3 - Promotions and Development Monthly Report - August 2020

Folder ID 4650

Provided by Coordinator Promotions and Development, Jodie Sully

Executive Summary

August 2020 Promotions and Development Monthly Report presented to Council for information and consideration.

Officer's Recommendation

THAT Council receives and accepts the August 2020 Promotions and Development Monthly Report.

Moved Deputy Mayor Cr Barwick

Seconded Cr MacRae

THAT Council receives and accepts the August 2020 Promotions and Development Monthly Report.

VOTE CARRIED OM27/09/20

Item 13 - Executive Services - Chief Executive Officer, Sharon Ibardolaza

13.1 – MICCOE Pty Ltd & Outback at Isa Pty Ltd- Company Secretary

Folder ID 4558

Provided by Chief Executive Officer, Sharon Ibardolaza

Executive Summary

As per the MICCOE Pty Ltd constitution, Mount Isa City Council is responsible for the appointment of the board company secretary position.

Officer's Recommendation

<u>THAT</u> Council accepts the resignation of current company secretary, Ms Sharon Ibardolaza and appoints Ms Imelda Edith Reyes-McKeown as the MICCOE Pty Ltd & Outback at Isa Pty Ltd Company Secretary effective from 23 September 2020.

Moved Deputy Mayor Cr Barwick

Seconded Cr Tully



<u>THAT</u> Council accepts the resignation of current company secretary, Ms Sharon Ibardolaza and appoints Ms Imelda Edith Reyes-McKeown as the MICCOE Pty Ltd & Outback at Isa Pty Ltd Company Secretary effective from 23 September 2020.

VOTE CARRIED OM28/09/20

Interim Executive Manager, Justin Commons joined the meeting at 12:43pm via teleconference.

13.2 - Corporate Governance Policies

Folder ID 117215

Provided by Interim Executive Manager, Justin Commons

Executive Summary

Corporate Governance is critical to the good governance of Council. The attached suite of Corporate Governance policy documents are presented to Council for adoption.

Officer's Recommendation

THAT

(1) Council adopt the - Corporate Governance Framework V1

Enterprise Risk Management Framework V3 Enterprise Risk Management Policy V2 Risk Management Appetite Statement V1

Fraud and Corruption Prevention Framework V2 Fraud and Corruption Prevention Policy V2

Complaints Policy V1

(2) Council note the Enterprise Risk Management Procedures.

Moved Deputy Mayor Cr Barwick

Seconded Cr Tully

THAT

(1) Council adopt the - Corporate Governance Framework V1

Enterprise Risk Management Framework V3 Enterprise Risk Management Policy V2 Risk Management Appetite Statement V1

Fraud and Corruption Prevention Framework V2 Fraud and Corruption Prevention Policy V2

Complaints Policy V1

(2) Council note the Enterprise Risk Management Procedures.

VOTE CARRIED OM29/09/20

Interim Executive Manager, Justin Commons left the meeting at 12:45pm.



Item 14 General Business

Folder ID 6435

Cr Fortune declared a perceived conflict of interest in Item 14.1 Correspondence – Request to establish ALP Sub Committee of the 100 Years Celebration Committee as he is a former member of the ALP and his resignation is yet to be formalised.

Mayor Cr Slade and Cr Fortune left Chambers at 12:46pm due to a perceived conflict in Items 14.1 taking no part in the debate or decision on the matter.

Deputy Mayor Barwick assumed the chair during Mayor Cr Slade's absence.

NOTE: Deputy Mayor Barwick requested it be noted that he is a former member of the ALP but resigned in 2016 and does not believe he has a perceived conflict of interest in Item 14.1. Councillors supported this notation.

<u>14.1 – Correspondence – Request to establish ALP Sub Committee of the 100 Years Celebration</u> Committee

Folder ID 6435

Provided by Cr Peta MacRae

Moved Cr MacRae Seconded Cr Tully

THAT Council formally receives correspondence from ALP regarding Sub Committee of the 100 Years Celebration Committee

VOTE CARRIED OM30/09/20

Mayor Cr Slade and Cr Fortune returned to Chambers at 12:52pm. Mayor Cr Slade resumed the chair on her return.

Moved Cr MacRae Seconded Cr Stretton

THAT Council invite Mr Ron McCulloch to chair 100 Years Celebration Committee.

VOTE CARRIED OM31/09/20

Council Adjourned 12:55 pm Council Reconvened 1:10 pm

Close of Meeting

MovedMayor Cr SladeSecondedCr Fortune

THAT pursuant to Section 275 of the *Local Government Regulation 2012*, Council resolved that the meeting be closed to the public at 1:11pm for discussion of the following matters:

(b) "industrial matters affecting employees".



(c) "the local government's budget".

(e) "contracts proposed to be made by it".

VOTE CARRIED OM32/09/20

Cr Tully left Chambers at 1:18pm due to a perceived conflict in Item 15.2 no part in the debate on the matter and returned at 1:20pm.

Coordinator Environmental Services, Priviledge Mapiye entered Chambers at 1:27pm and left at 1:34pm.

Opening of Meeting

MovedMayor Cr SladeSecondedCr Fortune

THAT pursuant to Section 275 of the Local Government Regulation 2012, Council re-open the meeting to the public at 1:50pm.

VOTE CARRIED OM33/09/20

Item 15 Confidential Reports

15.1 - Agreement with Miss Julie's Mobile Swim School (2020-2023)

Folder ID 97031

Provided by Manager Splashez Aquatic Centre, Shae Donovan

Executive Summary

Council invited Expressions of Interest from suitably qualified and experienced swim school providers on 2nd September 2020 this closed at 2pm on Thursday, 10th September 2020. Council only received one (1) expression of interest, which is from Julie Spreadborough of Miss Julie's Mobile Swim School.

Officer's Recommendation

<u>THAT</u> Council endorse awarding the expression of interest to provide Junior Learn To Swim, Squad Training and Aqua Aerobics at Splashez Aquatic Centre to Miss Julie's Mobile Swim School (MJMSS) for the following period of operation:

Season 1: September 2020 – May 2021 Season 2: September 2021 – May 2022

Season 3: September 2022 - May 2023 (optional)

NOTE: The officers recommendation failed to generate a motion to engage a debate.

Moved Deputy Mayor Cr Barwick

Seconded Cr Fortune

<u>THAT</u> Council endorse awarding the expression of interest to provide Junior Learn To Swim, Squad Training and Aqua Aerobics at Splashez Aquatic Centre to Miss Julie's Mobile Swim School (MJMSS) for the following period of operation:

Season 1: September 2020 - May 2021

Season 2: September 2021 – May 2022 (optional) Season 3: September 2022 – May 2023 (optional)



REASON: To ensure Council remains flexible regarding business interests and possible cost savings.

VOTE CARRIED OM34/09/20

15.2 - Council Engaged Legal Representative Firm

Folder ID 119120

Provided by Manager Development and Land Use, Gayle Houston

Executive Summary

Council's determination is required under section 235 of the Local Government Regulation 2012 for to the continued, specialised legal services of King & Company Solicitors to Council.

Officer's Recommendation

THAT Council AGREE to enter into a 1-year agreement being 1 July 2020 – 30 June 2021 as set out in the "Provision of Legal Services" provided by King & Company, dated 11 August 2020, to provide on-going legal services to Mount Isa City Council under s235(b) of the *Local Government Regulation 2012*, based on the following:

- 1. King & Company are an LGAQ approved supplier of Legal Services via Local Buy Vendor Panel Contract BUS262 Legal Services; and
- 2. They have been providing this specialised service to Council for several years and have an in depth understanding of Council's historical knowledge, local requirements and of the areas subject to Council jurisdiction; and
- 3. King & Company have not raised their monthly retainer fees for several years which provides Council with value for money.

Moved Deputy Mayor Cr Barwick

Seconded Cr Stretton

THAT Council AGREE to enter into a 1-year agreement being 1 July 2020 – 30 June 2021 as set out in the "Provision of Legal Services" provided by King & Company, dated 11 August 2020, to provide on-going legal services to Mount Isa City Council under s235(b) of the *Local Government Regulation 2012*, based on the following:

- 1. King & Company are an LGAQ approved supplier of Legal Services via Local Buy Vendor Panel Contract BUS262 Legal Services; and
- 2. They have been providing this specialised service to Council for several years and have an in depth understanding of Council's historical knowledge, local requirements and of the areas subject to Council jurisdiction; and
- 3. King & Company have not raised their monthly retainer fees for several years which provides Council with value for money.

VOTE CARRIED OM35/09/20

NOTE Cr Tully abstained from voting



15.3- Outback at Isa Master Plan Consultancy Engagement

Folder ID 5110

Provided by Technical Officer, Stacey Marshman

Executive Summary

Mount Isa City Council invited quotations for consultancy services to develop the Outback at Isa Tourist Precinct Master Plan on 6 July 2020, closing at 2pm on the 20 July 2020. A lengthy and thorough evaluation process has been undertaken and we now wish to award the successful consultant a contract to proceed.

Officer's Recommendation

THAT Council award the Outback at Isa Tourist Precinct Master Plan 202002111200-01 RFQ to Stafford Strategy for the amount of \$98,847.00 excl. GST with approval to negotiate any relevant variations within the project's approved budget.

Moved Deputy Mayor Cr Barwick

Seconded Cr Stretton

THAT Council award the Outback at Isa Tourist Precinct Master Plan 202002111200-01 RFQ to Stafford Strategy for the amount of \$98,847.00 excl. GST with approval to negotiate any relevant variations within the project's approved budget.

VOTE CARRIED OM36/09/20

15.4 - Drilling of five (5) Groundwater Monitoring Bores and Associated Works

Folder ID 118860

Provided by Environmental Officer, Mariah Willis

Executive Summary

Mount Isa City Council called for proposal submissions on the 8th August 2020 to four (4) companies regarding the required drilling of five (5) groundwater monitoring bores and associated works. Three (3) proposal where received by the deadline which had a closing date of the 21st August 2020 at 2:00pm.

Officer's Recommendation

<u>THAT</u> Council award the contract for the required drilling of five (5) groundwater monitoring bores and associated works to Norrie Drilling for \$77,652.00 (incl. GST) as outlined in their submitted proposal.

NOTE: The officers recommendation failed to generate a motion to engage a debate.

Moved Deputy Mayor Cr Barwick

Seconded Cr Tully

THAT Council award the contract for the required drilling of five (5) groundwater monitoring bores and associated works to Norrie Drilling for \$77,652.00 (incl. GST) as outlined in their submitted proposal due to the ongoing sustainability of the bores.

REASON: This contract was awarded to the recipient due to consideration of whole of life costs.

VOTE CARRIED OM37/09/20



15.5 - Leadership Structure

Folder ID 4654

Provided by Interim Executive Manager, Justin Commons

Executive Summary

Council approval is sought of the organisational structure for the leadership and management group.

Officer's Recommendation

THAT

- 1. Council endorse the Leadership and Management Structure as presented; and
- 2. Council endorse procurement of suitable accommodation as presented to be used to accommodate executive staff relocating into the Mount Isa region.

Moved Cr Fortune

Seconded Deputy Mayor Cr Barwick

THAT

- 1. Council endorse the Leadership and Management Structure as presented; and
- 2. Council endorse procurement of suitable accommodation as presented to be used to accommodate executive staff relocating into the Mount Isa region.

VOTE CARRIED OM38/09/20


There being no further business the meeting closed at 1:58pm.


Signed by the Chair of the Ordinary Meeting held on Wednesday, 14 October 2020.

Her Worship Mayor Cr Danielle Slade Mayor of Mount Isa

23 September 2020 Ordinary Meeting Minutes

ITEM 5.1 Dear Sir I madam, Can you please help do up our park, green grass swings flying fox, sciole, dog run ferce bog climbing gym. Do up bike track & baset ball tables were we can eat with an un brella & Elsa chairs, a wet area Like Shower's with Thank you, Laplece Roise







Minutes of the Special Meeting Of the Mount Isa City Council Wednesday, 30 September 2020 Unconfirmed Minutes

Location: Council Chambers, 23 West Street, Mount Isa

Commenced: 12:01 pm

Attendees:

Mayor Her Worship Mayor Cr Danielle Slade (Chair)

Councillors Deputy Mayor Cr Phil Barwick

Cr George Fortune Cr Peta MacRae Cr Kim Coghlan Cr Mick Tully Cr Paul Stretton

Executive Mrs S Ibardolaza

Mr D Keenan - Interim Chief Executive Officer
Mr J Commons - Interim Executive Manager

- Chief Executive Officer

Minutes Clerk Mrs C Baxter - Senior Executive Assistant Executive Services

Apologies Nil

Item 1 - Mayor's Welcome / Attendance and Apologies / Acknowledgement of Country

Her Worship Mayor Cr Danielle Slade opened the meeting and welcomed all those present. Mayor Cr Slade provided the meeting with an acknowledgement of country.

Moved Mayor Cr Slade

Seconded Cr Tully

THAT in accordance with Section 276 of the *Local Government Regulation 2012*, the following participants will be taking part in this meeting via teleconference and will be noted as in attendance:

- Mayor Cr Slade
- Cr Coghlan
- Interim Executive Manager, Justin Commons

VOTE CARRIED SM04/09/20

Item 2 - Conflict of Interest / Material Personal Interest

Councillors are invited to declare any interests in relation to the Agenda, including any late items presented. Councillor interests are noted against the relevant items by the Minutes Clerk for action during the meeting.



Interim Executive Manager, Justin Commons declared a perceived conflict of interest as he had been engaged through Leading Roles.

Close of Meeting

Moved Mayor Cr Slade

Seconded Deputy Mayor Cr Barwick

THAT pursuant to Section 275 of the *Local Government Regulation 2012*, Council resolved that the meeting be closed to the public at 12:04pm for discussion of the following matters:

(e) "contracts proposed to be made by it".

VOTE CARRIED SM05/09/20

Chief Executive Officer, Sharon Ibardolaza and Interim Executive Manager, Justin Commons left the Meeting at 12:15pm and returned at 12:31pm.

Opening of Meeting

Moved Mayor Cr Slade

Seconded Cr Tully

<u>THAT</u> pursuant to *Section 275 of the Local Government Regulation 2012*, Council re-open the meeting to the public at 12:55pm.

VOTE CARRIED SM06/09/20

Item 3 Confidential Reports

3.1 - Engagement of Recruitment Firm(s) for CEO role and other senior management positions.

Folder ID 5524

Provided by Interim Executive Manager, Justin Commons

Executive Summary

This report seeks to appoint a recruitment firm following a competitive Request for Tender (RFT) process to undertake recruitment activities to secure a new CEO as well as seven (7) executive and senior managers. The report also seeks to establish a CEO Recruitment Panel to work with the recrutment firm to shortlist applicants for Council's consideration.

Officer's Recommendation

THAT

- (1) Council appoint <insert> to undertake recruitment process for Council's Chief Executive Officer and seven (7) executive and manager positions costing \$<insert>; and
- (2) Council appoint a CEO Recruitment Panel, comprising the Mayor and <insert> to work with the recruitment firm to shortlist suitable applicants for Council's final consideration.

Moved Deputy Mayor Cr Barwick

Seconded Cr Fortune



THAT

- (1) Council appoint Leading Roles to undertake recruitment process for Council's Chief Executive Officer and up to eight (8) executive and manager positions costing \$105,000 (ex GST) and
- (2) Council appoint a CEO Recruitment Panel, comprising the Mayor Cr Slade, Deputy Mayor Barwick and Cr Fortune to work with the recruitment firm to shortlist suitable applicants for Council's final consideration.

REASON: Positions to be revised due to a corporate structure review.

VOTE CARRIED SM07/09/20

3.2 - Approval to commence tender process for Enterprise Reporting Planning (ERP) System

Folder ID 5178

Provided by Manager Information Technology, Colin Sunckell

Executive Summary

Council is proposing to go to market using an open request for tender process via the Local Buy Vendor Panel to obtain detailed and costed proposals from suppliers who are deemed to have the capability to deliver a fully integrated **Enterprise Resource Planning** (ERP) platform and associated business processes, using a phased approach, over the next 3 years.

Officer's Recommendation

THAT Council approves calling Request for Tenders from suppliers who are registered on the Local Buy Vendor Panel, for the supply, installation and embedding of an integrated Enterprise Resource Planning (ERP) platform and associated business processes for council.

Moved Deputy Mayor Cr Barwick

Seconded Cr Tully

<u>THAT</u> Council approves calling Request for Tenders from suppliers who are registered on the Local Buy Vendor Panel, for the supply, installation and embedding of an integrated Enterprise Resource Planning (ERP) platform and associated business processes for council.

VOTE CARRIED SM08/09/20

There being no further business the meeting closed at 12:57pm.

Signed by the Chair of the Ordinary Meeting held on Wednesday, 14 October 2020.

Her Worship Mayor Cr Danielle Slade

Mayor of Mount Isa



Compliance & Utilities Services

Development and Land Use Section

Quarterly Report

Quarter 1, July 2020 - September 2020



Submitted by: Manager Development & Land Use

Folder ID: 42235

File: Administrative / Reporting

DEVELOPMENT & LAND USE





Table of Contents

1.	EXECUTIVE SUMMARY	3
1.1	Development Applications	3
1.2	Building Applications	3
1.3	Property Searches	3
1.4	Land Use / Tenure	3
2.	DEVELOPMENT APPLICATIONS	4
2.1	Applications Received	4
2.2	Applications Approved	5
2.3	Applications Currently in Progress	5
2.4	5 Financial Year - Data Comparison	6
2.5	Applications Appealed	6
3.	COMPLIANCE ASSESSMENTS UNDERTAKEN	7
3.1	Development Permit Compliance Assessments	7
4.	REQUESTS TO NEGOTIATE / CHANGE DEVELOPMENT PERMITS	7
4.1	Negotiate / Change Requests Received	7
5.	INFRASTRUCTURE CHARGES	7
5.1	Infrastructure Charges Levied	7
6.	BOUNDARY CLEARANCE DISPENSATIONS	8
6.1	Boundary Clearance Dispensations Received / Approved	8
6.2	5 Financial Year - Data Comparison	8
7.	ADVERTISING SIGNAGE	8
7.1	Advertising Signs Received, Approved & Fees	8
8.	BUILDING	9
8.1	Building Applications Approved	9
8.2	Building Permit Summary	9
8.3	Value of Building Works Approved	10
8.4	Building Lodgement Fees Received	10
9.	RESIDENTIAL SERVICES ACCREDITATION	10
9.1	Residential Services Accreditation Approvals / Refusals Issued	10
10.	PROPERTY SEARCH REQUESTS	11
10.1	Property Search Requests Received	11
10.2	5 Financial Year - Data Comparison	12
11.	REGULATION	13
11.1	Non-Compliance Notices Issued & Resolved	13
11.2	Regulatory Update	13
12.	LAND USE / TENURE	14
12.1	Council Trustee Leases	14
12.2	Council Reserve Fees	15
13.	CUSTOMER REQUESTS	16
13.1	Customer Requests Received and Completed	16
14.	LEGISLATIVE REVIEWS / INFORMATION	17
14.1	Legislation currently open for public comment	17
14.2	Legislation Amendments	17
14.3	State Government Planning Information & Updates	17
15.	PROJECTS	18
15.1	Redevelopment of 35 & 37 Miles Street, Mount Isa	18

DEVELOPMENT & LAND USE





1. EXECUTIVE SUMMARY

This first quarter of the new financial year saw the continuation of the COVID-19 social distancing rules still being in effect.

1.1 Development Applications

During the first quarter Council received 3 development applications and approved 2 development applications. This is an increase from the previous quarter (being 2) and an **increase** compared to the same quarter in the last financial year (being 1).

Council received 11 boundary clearance dispensation applications and approved 4 applications during the quarter. This is an increase from the same quarter last financial year (being 2).

1.2 Building Applications

A total of 33 Notice of Engagements were received by Council during the quarter.

A total of 27 building approvals were issued by private building certifiers this quarter. This is an **increase** compared to the previous quarter, Q4 2019-20 (being 20), and an **increase** compared to the same quarter in the previous financial year Q1 2019-2020 (being 21).

Of the 27 building approvals, there was a total of 34 structures for which building permits were issued.

The total value of building works approved for the Mount Isa Local Government area for the quarter was \$4.25M which is an increase of \$0.59M compared to the same quarter last financial year.

NOTE: the building figures may differ from the previous quarter's report, due to Council not receiving documentation from Private Certification firms until after the finalisation of the report.

1.3 Property Searches

Council received a total of 78 property search requests for the quarter. This is a decrease compared to the last quarter (being 95) and an increase compared to the same quarter last financial year (being 41).

Of the 78 requests, 69 were for residential properties and 9 were for commercial properties.

1.4 Land Use / Tenure

A total of 5 trustee land tenure agreements were provided and a total of 3 trustee land tenure agreements were surrendered over Council trust land during the quarter.

A total of 3 liquor licences were endorsed during the quarter.

Council received a total of 5 State applications and a total of 1 survey plan was endorsed by Council.

During Q1, 2020-2021 Financial Year, Council received a total of just under \$167.7k paid in Reserve fees.





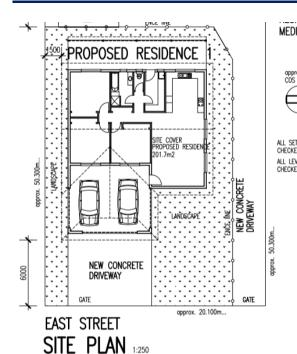
2. DEVELOPMENT APPLICATIONS

2.1 Applications Received

Application received financial year to date:

	Quantity	Value
Q1	3	\$17,961.75
Q2	0	\$0.00
Q3	0	\$0.00
Q4	0	\$0.00
Year to date total:	3	\$17,961.75

P01-20 99 East Street (Planning Officer, Jason Newell)





APPLICATION STATUS

Application received and approved within the quarter.

Application Completion: 100%

P02-20 36 Marian Street (Cadet Planning Officer, Connor Ahnfeldt)

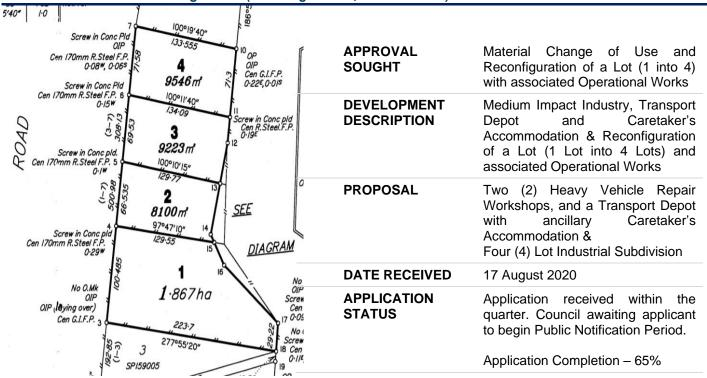


APPROVAL SOUGHT	Material Change of Use
DEVELOPMENT DESCRIPTION	Residential Dwelling House and Ancillary Residential Outbuildings
PROPOSAL	Existing light industrial use with care-taker dwelling to residential dwelling and outbuildings
DATE RECEIVED	29 July 2020
APPLICATION STATUS	Application received and approved within the quarter.
	Application Completion: 100%





P03-20 23-35 Northridge Road (Planning Officer, Jason Newell)



2.2 Applications Approved

	Quantity
Q1	2
Q2	0
Q3	0
Q4	0
Year to date total:	2

2.3 Applications Currently in Progress

P02-19 202-214 Barkly Highway (Planning Officer, Jason Newell)



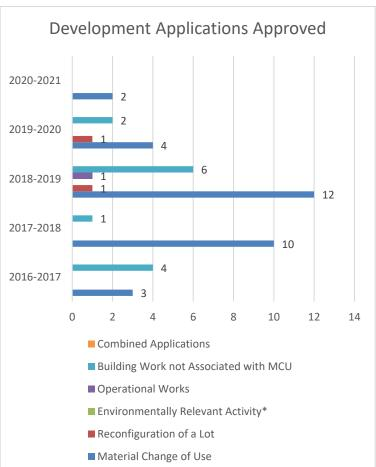
APPROVAL SOUGHT	Material Change of Use		
DEVELOPMENT DESCRIPTION	Intensive Animal Husbandry for 'Cattle Feedlot' & Metal Cable Industry		
PROPOSAL	Material Change of Use for Intensification of existing Cattle yards (Intensive Animal Husbandry - 'Cattle Feedlot') and Metal Cable Operation (Industry)		
DATE RECEIVED	3 October 2019		
APPLICATION STATUS	Application completion 75% Applicant has extended Decision Making Period with SARA until 23 October 2020		





2.4 5 Financial Year - Data Comparison





*Only recorded in D&LU's report where a combined application is lodged; otherwise refer to Environmental Health reports.



2.5 Applications Appealed

Summary of Development Permits Appealed, 2020-2021 Financial Year:

	Quantity	
Q1	0	
Q2	0	
Q3	0	
Q4	0	
Year to date total:	0	





3. COMPLIANCE ASSESSMENTS UNDERTAKEN

3.1 Development Permit Compliance Assessments

	Received	Assessed	Fees Received
Q1	2	1	\$1,210.00
Q2	0	0	\$0.00
Q3	0	0	\$0.00
Q4	0	0	\$0.00
Year to date total:	2	1	\$1,210.00

4. REQUESTS TO NEGOTIATE / CHANGE DEVELOPMENT PERMITS

4.1 Negotiate / Change Requests Received

During this quarter of 2020-2021, the following Request to Negotiate Conditions or Change Requests were received / approved:

	Received	Approved	Fees Received
Q1	3	1	\$3,270.00
Q2	0	0	\$0.00
Q3	0	0	\$0.00
Q4	0	0	\$0.00
Year to date total:	3	1	\$3,270.00

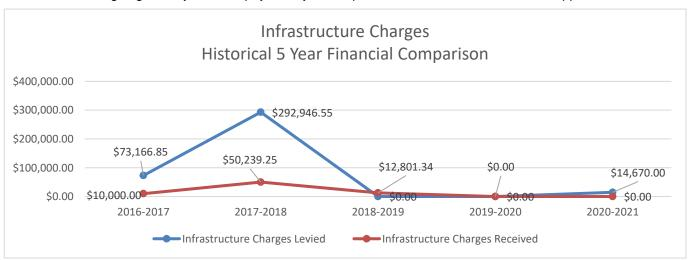
^{*}No fees apply for a Request to Negotiate Development Permit Conditions.

5. INFRASTRUCTURE CHARGES

5.1 Infrastructure Charges Levied

Infrastructure charges are levied as part of the development assessment process to contribute to the provision of essential trunk infrastructure. Trunk infrastructure is Council's main infrastructure networks such as water, sewer, stormwater mains and roads and community infrastructure.

Infrastructure charges generally become payable by developers at the commencement of the approved use.



Note: Infrastructure Charges were not levied between 2018 - 2020 due to the Local Government Infrastructure Plan (LGIP) had not been adopted.





6. BOUNDARY CLEARANCE DISPENSATIONS

6.1 Boundary Clearance Dispensations Received / Approved

Boundary relaxation applications are regulated by the City of Mount Isa Planning Scheme provisions.

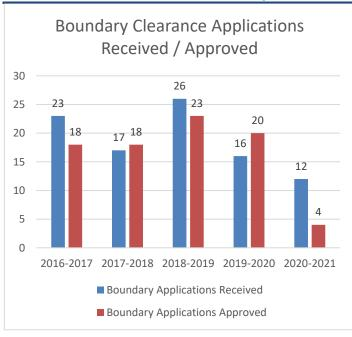
Summary of Applications received, approved and fees received for 2020-2021 Financial Year:


	Received	Approved	Fees Received
Q1	12	4	\$3,815.00
Q2	0	0	\$0.00
Q3	0	0	\$0.00
Q4	0	0	\$0.00
Year to date total:	12	4	\$3,815.00

The structures approved during the applicable quarter consisted of the following:

4 Applications approved for Carports

6.2 5 Financial Year - Data Comparison





7. ADVERTISING SIGNAGE

7.1 Advertising Signs Received, Approved & Fees

Advertising devices erected within the Mount Isa Local Government Area are regulated by Council's Local Laws and different advertising applications are processed by different sections throughout Council. The Development & Land Use section assess all advertising devices with the <u>exception</u> of CBD banners, sandwich boards and election signage. Therefore, only the applications assessed and processed by Development & Land Use are recorded in this report.

Summary of Applications approved, and fees received for 2020-2021 Financial Year:

Quarter	Advertiser	Location	Received	Approved	Fees
Q1	McDonald's	18-20 Simpson Street	1	0	\$1,385.00
Q2	0	0	0	0	\$0.00
Q3	0	0	0	0	\$0.00
Q4	0	0	0	0	\$0.00
YTD total	-	-	1	-	\$1,385.00

^{*}Please note – CBD banners, sandwich boards and election signage are not processed by the Development & Land Use section and therefore are not included in this report.





8. BUILDING

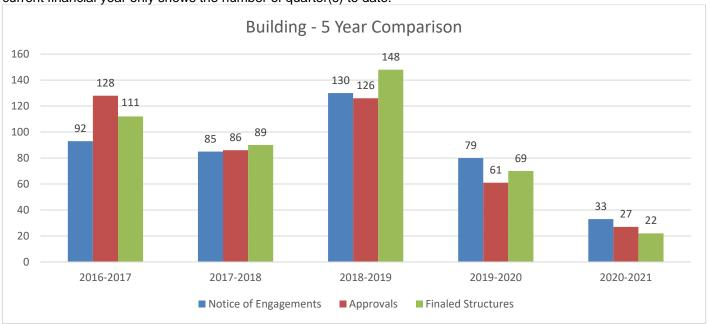
8.1 Building Applications Approved

The below Class of Buildings / Structures is set out as per the Building Code of Australia. This information describes the type of building each building class represents. *Note, a singular building approval may include multiple structures*.

		No. of Approvals Received during the quarter
Class 1a	3	A single dwelling being a detached house, or one of a group of two or more attached dwellings, each being a building, separated by a fire resisting wall, including a row house, terrace house, town house or villa unit.
Class 1b	-	A boarding house, guest house, hostel or the like with a total area of all floors not exceeding 300m2, and where not more than 12 people reside, and is not located above or below another dwelling or another Class of building other than a private garage.
Class 2	-	A building containing 2 or more sole-occupancy units each being a separate dwelling.
Class 3	-	A residential building, other than a Class 1 or 2 building, which is a common place of long term or transient living for a number of unrelated persons. Example: boarding-house, hostel, backpacker's accommodation or residential part of a hotel, motel, school or detention centre.
Class 4	-	A dwelling in a building that is Class 5, 6, 7, 8 or 9 if it is the only dwelling in the building.
Class 5	1	An office building used for professional or commercial purposes, excluding buildings of Class 6, 7, 8 or 9.
Class 6	1	A shop or other building for the sale of goods by retail or the supply of services direct to the public. Example: café, restaurant, kiosk, hairdressers, showroom or service station.
Class 7a	-	A building which is a car park.
Class 7b	2	A building which is for storage or display of goods or produce for sale by wholesale.
Class 8	-	A laboratory, or a building in which a handicraft or process for the production, assembling, altering, repairing, packing, finishing or cleaning of goods or produce is carried on for trade, sale or gain.
Class 9a	-	(A building of a public nature) A health care building, including those parts of the building set aside as a laboratory.
Class 9b	4	(A building of a public nature) An assembly building, including a trade workshop, laboratory or the like, in a primary or secondary school, but excluding any other parts of the building that are of another class.
Class 9c	-	(A building of a public nature) An aged care building.
Class 10a	19	(A non-habitable building or structure) (A private garage, carport, shed or the like.
Class 10b	4	(A non-habitable building or structure) A structure being a fence, mast, antenna, retaining or free-standing wall, swimming pool or the like.
Class 10c	-	(A non-habitable building or structure) A private bushfire shelter.
Total	33	

8.2 Building Permit Summary

The below graph indicates the past 5 financial years of the number of Notice of Engagements received, Approvals issued, and Building Permits finalised (both Council and Private Certifiers) for comparison purposes. It is important to note the current financial year only shows the number of quarter(s) to date.



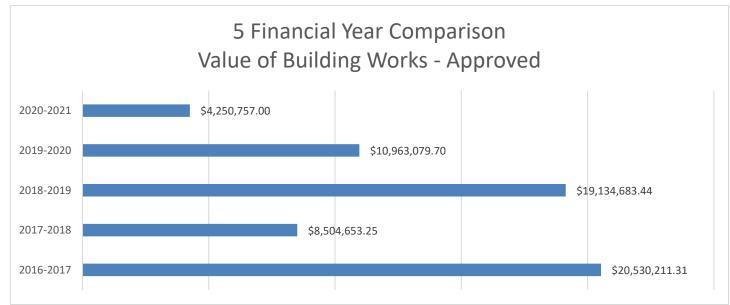
NOTE: the building figures may differ from the previous quarter's report, due to Council not receiving documentation from Private Certification firms until after the finalisation of the report.





8.3 Value of Building Works Approved

The below graph depicts the value of building works for the current quarter and past financial years. This information is obtained from lodged building documentation provided by private building certifiers.



^{*}Note, where a value of works has not been provided with an application, a value has not been included in the above figures.

Additionally, please note that each month Council is required to provide building information to the Australian Bureau of Statistics.

8.4 Building Lodgement Fees Received

As required by legislation, private building certifiers must lodge building documentation with the local government in which the building works is being carried out and Council applies a lodgement fee payable by the private certifier.

During this quarter of 2020-2021, the following Building Lodgement fees were received:

	Fees Received
Q1	\$3,260.00
Q2	-
Q3	-
Q4	-
Year to date total:	\$3,260.00

9. RESIDENTIAL SERVICES ACCREDITATION

9.1 Residential Services Accreditation Approvals / Refusals Issued

As per section 29 of the *Residential Services (Accreditation) Act 2002*, Council is required to review the property and ensure the premises seeking approval complies with Council's criteria, being the prescribed building requirements for the area.

The frequency each Residential Services Accredited Facility must obtain local government approval depends on the facility provider level, generally Mount Isa has Level 1 facilities which require inspection every three (3) years.

Summary of applications received, approved and fees received for this quarter of 2020-2021 Financial Year:

	Received	Approved	Fees Received
Q1	1	0	\$9 75.00
Q2	0	0	\$0.00
Q3	0	0	\$0.00
Q4	0	0	\$0.00
Year to date total:	1	0	\$975.00





10. PROPERTY SEARCH REQUESTS

10.1 Property Search Requests Received

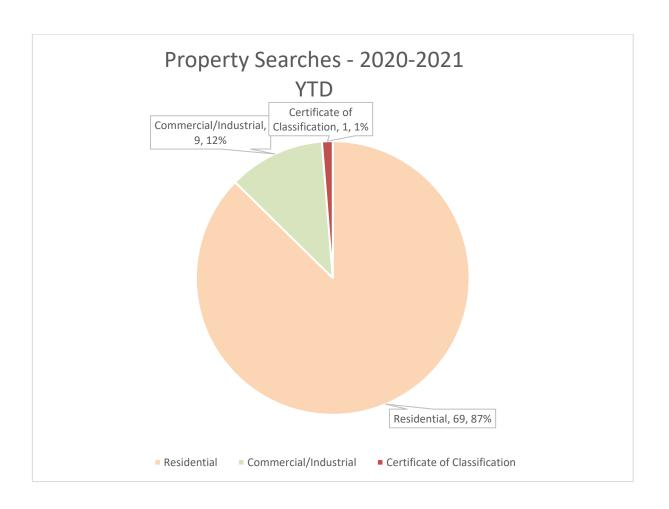
The number of property search requests may provide a general indication of the number of properties being transferred. However, it is important to note that not all property search requests are received from potential purchasers.

Summary of searches received, and fees received for 2020-2021 Financial Year:

	No. of Property Search Requests Received RESIDENTIAL	No. of Property Search Requests Received COMMERCIAL	No. of Certificates of Classification Searches Received (Commercial)	Fees Received
Q1	69	9	1	\$38,278.00
Q2	0	0	0	\$0.00
Q3	0	0	0	\$0.00
Q4	0	0	0	\$0.00
Total YTD	69	9	1	\$38,278.00

Note:

- 1. Development and Land Use do not undertake Rates Searches.
- 2. All Property Search data is based on the application received date for the purposes of consistency (not when the search was issued).








10.2 5 Financial Year - Data Comparison





Note: Development & Land Use section commenced undertaking property searches in February/March 2016, therefore data is available only during this period (no prior records available).



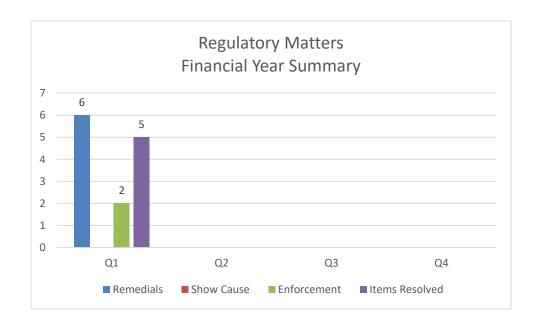


11. REGULATION

11.1 Non-Compliance Notices Issued & Resolved

Summary of Notices issued, and quantity of matters resolved for 2020-2021 Financial Year:

	Remedials	Show Cause	Enforcement	Items Resolved
Q1	6	0	2	5
Q2	0	0	0	0
Q3	0	0	0	0
Q4	0	0	0	0
Year to date total:	6	0	2	5



11.2 Regulatory Update

In accordance with Section 235 of the *Local Government Regulation 2012* Council officers have engaged a contractor for the installation of temporary fencing to secure a failing front boundary fence which has been determined to be dilapidated and in a dangerous condition. As this structure adjoins a Council's verge, Council is required to bear the cost of the hire of materials while the necessary compliance notices are issued, such as Enforcement Notice, to seek the required demolishing and building works to be undertaken by the owner to then allow for the structure to be made safe.

In addition to the above, we have been actively arranging for final inspections to be carried out on outstanding Council issued building permits in order to finalise these building permits.



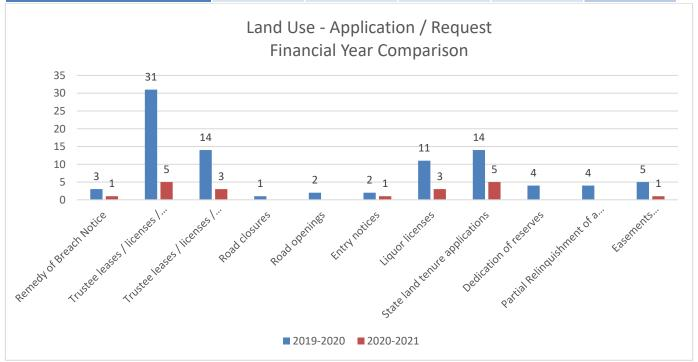


12. LAND USE / TENURE

12.1 Council Trustee Leases

Council received / finalised the following applications / requests for 2020-2021 Financial Year:

Item	Q1	Q2	Q3	Q4	YTD
Remedy of Breach Notice	1				1
Trustee leases / licenses / permits issued	5				5
Trustee leases / licenses / permits surrenders	3				3
Road closures	0				0
Road openings	0				0
Entry notices	1				1
Liquor licenses	3				3
State land tenure applications	5				5
Dedication of reserves	0				0
Partial Relinquishment of a Reserve	0				0
Easements Documents/ Survey Plans	1				1







12.2 Council Reserve Fees

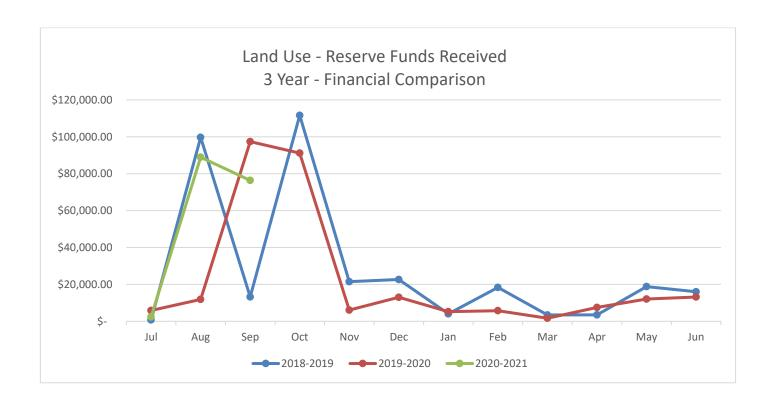
Mount Isa local government area consists of a vast variety of land tenure arrangements. Council is required to ensure that each parcel is utilised to its best potential to maximise community benefit by providing opportunities and allocate areas for people to participate in sports, recreation, cultural activities and community activities.

Reserve land (collectively referred to as trust land) is land owned by the State of Queensland under the control of Council as Trustee, such as community purpose, open space (park), sporting, recreation and grazing reserves.

During this quarter of 2020-2021 Financial Year Council received \$167,705.61 of Reserve fees paid. The breakdown is as follows:

Quar	ter Summary
Month	Amount Paid
July	\$ 2,394.48
August	\$ 88,941.21
September	\$ 76,369.92
Total	\$ 167,705.61

Financia	al Year Summary
Quarter	Amount Paid
Q1	\$ 167,705.61
Q2	
Q3	
Q4	
Total YTD	\$ 167,705.61





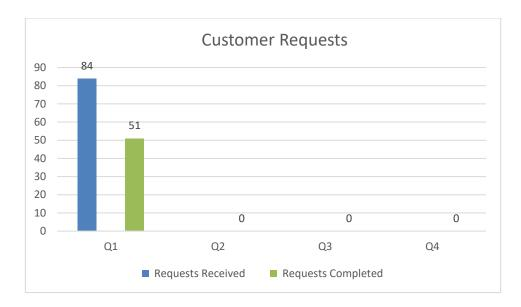


13. CUSTOMER REQUESTS

13.1 Customer Requests Received and Completed

Council received / finalised the following customer requests for 2020-2021 Financial Year:

	Received	Completed
Q1	84	51
Q2	0	0
Q3	0	0
Q4	0	0
Year to date total:	84	51



New Legislation & Projects





14. LEGISLATIVE REVIEWS / INFORMATION

14.1 Legislation currently open for public comment

Proposal to include minimum accessibility standards for housing in the NCC

In 2017, the Building Ministers' Forum (BMF), with the support of the Council of Australian Governments (COAG), directed the Australian Building Codes Board (ABCB) to undertake a regulatory impact analysis on the possible inclusion of accessibility requirements for housing into the National Construction Code (NCC). Since this time, ABCB has undertaken consultation and in 2018 released an Options Paper, and subsequently released an Options Paper Consultation Report, that sought stakeholder input into the objectives, options and terminology to inform the development of a Consultation Regulation Impact Statement (RIS).

The Consultation RIS was available for public consultation up until 1 September 2020. It examined regulatory options that are based on the <u>Livable Housing Design Guidelines (LHDG)</u> Silver-level and Gold-level specifications, as well as a 'Gold-plus' specification developed through stakeholder consultation.

14.2 Legislation Amendments

Planning Regulation 2017: Walkable Neighbourhoods assessment benchmarks in Schedule 12A took effect on 28 September 2020.

These requirements relate to new residential subdivisions in Queensland and are to be assessed against benchmarks relating to:

- Connected street layout
- Maximum block lengths
- Provision of footpaths
- · Provision of street trees
- Proximity to parks or open space.

The Department of State Development Manufacturing, Infrastructure & Planning provided the following guidance documents to support implementation:

- <u>Supporting information for the Amendment Regulation</u> provides further information about how the assessment benchmarks may be applied
- Model Code for neighbourhood design provides an example set of development assessment provisions
 promoting the creation of walkable neighbourhoods, updated with recent consultation feedback
- Institute of Public Works Engineering Australasia Queensland's (IPWEAQ) Street Design Manual: Walkable Neighbourhoods provides a contemporary technical guide for the design and development of Queensland's residential neighbourhoods
- <u>The Walkability Improvement Tool</u> provides built environment professionals with the methodology to identify and prioritise walkability improvements in existing neighbourhoods.

14.3 State Government Planning Information & Updates

14.3.1 Temporary Use Licences - COVID-19 applicable event

A temporary use licence (TUL) is a licence that temporarily changes or varies existing development approval conditions or other operating constraints which may prevent a person or business from operating in a desired way during the declared applicable event.

The then Minister for Planning, Cameron Dick (now Treasurer and Minister for Infrastructure and Planning) declared the COVID-19 emergency an applicable event under section 275E of the *Planning Act 2016*. This declaration had effect from 20 March 2020 to 20 June 2020 inclusive. After further consideration of the impacts of the COVID-19 emergency on state interests, the Minister for Planning initially extended the applicable event period to 31 October 2020 and further extended the applicable event period to 31 January 2021 under section 275F of the Act.

New Legislation & Projects





14.3.1 Councillor Governance Training

Councillors may be interested that the Department of Local Government, Racing and Multicultural Affairs has developed online training modules for new and re-elected mayors and councillors, which includes a new module on Planning and Development. The link is provided below.

http://www.dlgrma.qld.gov.au/local-government/governance/training.html

15. PROJECTS

15.1 Redevelopment of 35 & 37 Miles Street, Mount Isa

Current Status:	Town Planning officers currently preparing concept plan for 35 & 37 Miles Street (former Harvey Norman site) for Council consideration.
Completion:	60%



ITEM 7.2

To The Mayor, Deputy Mayor and Councillors

OFFICER Planning Officer

AGENDA 14.10.2020 Council Ordinary Meeting

FOLDER ID #117956

SUBJECT Material Change of Use for Medium Impact Industry, Transport Depot & Caretaker's Dwelling,

Reconfiguration of a Lot (1 into 4) & Operational Works (associated with Reconfiguration of a Lot)

DA P03-20

LOCATION 23-35 Northridge Road, Mount Isa

Described as Lot 2 on plan SP195005

EXECUTIVE SUMMARY

Council has received a development application for retrospective approval of two (2) industrial workshops and a transport depot & caretaker's dwelling. The application also includes the proposal to subdivide the premises into four (4) individual parcels and undertake associated operational works.

OFFICER'S RECOMMENDATION

THAT Council APPROVE the retrospective Development Application for a Material Change of Use for two (2) Industrial/Mechanical Workshops, a Haulage Transport Depot & Caretaker's Dwelling, Reconfiguration of a Lot (1 into 4) & Operational Works (associated with Reconfiguration of a Lot) at 23-35 Northridge Road, Mount Isa subject to the following conditions:

MATERIAL CHANGE OF USE		
NUMBER	CONDITION	TIMING
PLANNING	-	
General		
4	The development shall be carried out generally in accordance with the approved documents, plans and drawings attached to this approval except where conditions of this approval dictate otherwise	At all times
1.	For clarity, any change to the development that is not generally in accordance with the approved plans and drawings must be approved by Council pursuant to a 'change application" under Chapter 3, Part 5, Division2, Subdivision 2 of the Planning Act 2016	
2.	The owner/developer shall bear the cost of all alterations necessary to public utility mains, services or installations necessitated by this approval and such works shall be to Council specifications and satisfaction	At all times
3.	Any gates situated along the road boundary must open inwards onto the applicants/owner's property and not outwards onto Council's road reserve/verge	At all times
Amenity		
4.	At no time will vehicles (including trailers) associated with the uses occurring onsite be permitted to be parked, stored or operated on or within the road reserve	At all times





		C
5.	Front fencing and front gates are to remain constructed of a fencing material that is at a minimum of 50% transparent	At all times
6.	Services and utilities such as air conditioners, hot water systems, garbage bin storage areas and clothes lines located on the first storey of the caretaker's dwelling/office are not to be visible from public view	As specified
7.	The combined 72 onsite carparking spaces as per plans, Shed 1 Carparking Layout Plan June 2020, Shed 2 Carparking Layout Plan June 2020 & Shed 3 Carparking Layout Plan June 2020, shall be provided and maintained for the life of the development	At all times
Landscap	ing	
8.	Landscaping is to be installed as per plan – Overall Site Plan - April 2020 – MT190-0123/C1	Within three (3) months of approval
9.	An automatic water irrigation system for all approved landscaping (including the verge) shall be installed to promote sustainability and shall be maintained by the owner for the life of the development	At all times
10.	The owner shall provide ongoing maintenance of the landscaping to ensure it is neat and tidy and not overgrown and/or unsightly for the life of the development	At all times
11.	Where the owner/developer is proposing to landscape the verge with anything other than turf, a Landscaping Plan is required to provided prior to installation for Council approval. Landscaping Plan(s) to include proposed species, pot sizes and areas of hard landscaping (if any)	As specified
12.	Landscaping shall be in accordance with the Landscaping Code of the City of Mount Isa Planning Scheme 2020	At all times
ENVIRON	MENTAL SERVICES	
	The operator must achieve the 'general environmental duty' to mitigate any environmental harm and/or nuisance described under the <i>Environmental Protection Act 1994</i> .	At all times
	(a) there is no discharge to land or water of contaminants that may harm the environment or create a nuisance from the operation of the activity	
13.	(b) there is no discharge to air of contaminants that may harm the environment or create a nuisance from the operation of the activity	
	(c) noise nuisance is prevented or minimised at noise sensitive places	
	(d) Waste production and disposal must be minimised and waste must be managed so it does not harm the environment or create a nuisance from the operation of the activity.	
14.	Chemicals and other liquids such as fuels, solvents, oils, batteries and coolants must be kept within a secondary	At all times





		- G
	containment system that is impervious to the materials stored within it and must be managed to prevent the release of contaminants to waters or land	
15.	All waste generated in carrying out the activity must be reused, recycled or lawfully disposed of offsite	At all times
16.	The release of dust and/or particulate matter resulting from the activity must not cause environmental harm or cause environmental nuisance at any nuisance sensitive or commercial place	At all times
17.	A contaminant must not be placed in a position where it could reasonably be expected to move or wash into a roadside gutter, stormwater drain or waters	At all times
	Contaminants from the activities must not be released to land. Examples of methods that could be used to manage contaminants include: (a) Using an impervious groundsheet to catch drips	At all times
18.	during maintenance of vehicles. The groundsheet should be large enough to catch any spill from the particular vehicle or component being worked on;	
	(b) Using dry methods in cleaning the groundsheet;	
	(c) Using a waste oil collection tray during oil changes; and	
	(d) Collecting wastewater and other liquids from cleaning and disposing of properly	
	Prevent/minimise the emission of noise that causes or is likely to cause environmental nuisance at sensitive or commercial place.	At all times
19.	All work must be undertaken within the prescribed timeframe as mentioned in <i>Environmental Protection Act 1994</i> , i.e. on a business day or Saturday, between 6.30am and 6.30pm.	
ENGINEER	RING	
General		
20.	Any washdown activities shall require a separate Plumbing and Drainage Application and approval for the washdown bay water treatment system in accordance with the <i>Plumbing and Drainage Act 2002</i>	As specified
21.	The owner/developer shall meet the requirements of the Queensland Fire Service for provision of fire fighting for the development	At all times
Waste		
22.	Refuse container storage areas are: (a) located on-site; and (b) not located within any required setback or	Prior to commencement of use and then
	landscaping areas; and	maintained





		U
	 (c) not located within a flood hazard area; and (d) screened from public view, by a solid fence or wall that is 1.8 metres in height, measured from ground level; and (e) provided on an imperviously sealed pad that drains to an approved waste disposal system; and (f) provided with a tap; and (g) large enough to accommodate at least one standard industrial refuse bin of a size appropriate to the nature and scale of the refuse generated by the use 	
23.	Development provides for the on-site collection, treatment and disposal of liquid waste and other potential contamination sources and provides for spills to be wholly contained and retained on-site for subsequent removal and disposal by an approved means	At all times
24.	A dedicated refuse storage area is to be provided for the caretaker's dwelling compliant with the following: (a) located directly adjacent the dwelling; (b) not located within any required setbacks from an adjoining land use or road boundary; and (c) screened from view by a minimum 1.8-metre-high solid fence or wall; and (d) provided on an imperviously sealed pad that drains to an approved waste disposal system; and (e) provided with a lockable tap within 5 metres; and (f) large enough to accommodate at least one standard commercial refuse bin (if required) that is of a size appropriate to the nature and scale of the use	Completed within two (2) months of this approval, then maintained at all times
Filling and	I Excavation	
25.	 Prior to commencement of works, undertake all civil works in general compliance with the approved plans ensuring: a) All fill material to be placed on the site is to comprise only natural earth and rock and is to be free of contaminants and noxious, hazardous, deleterious and organic materials. b) Filling does not exceed 0.3 metres above natural ground level at any point. c) Excavation or filling does not change existing ground levels by 1 metre or more of any part of the land or where any drainage paths are affected. d) Where earthworks result in a ground surface level at the boundary of an allotment which differs by more than 100 millimetres from the ground surface level at the corresponding location on an adjoining lot, a retaining structure is to be provided, either to retain the new work to prevent collapse onto adjoining land, or to retain the pre-existing earth material on adjoining land to prevent collapse e) Retaining structures which are equal to or more than 1-metre-high are to be constructed in accordance with a design certified by a RPEQ 	Prior to the commencement of works; or where existing, any compliance rectification works to be completed within two (2) months of this approval





		G.
	Provide RPEQ certification of compliance that the earthworks have been completed in accordance with the approved earthworks plan	
26.	Any fill, including fill batters and earth bunds/diversion channels, must be solely contained within the development site. Fill cannot be placed on adjacent properties without providing Council with written permission from the respective property owner(s)	At all times
27.	While site/building works is occurring and until all exposed soil areas are permanently stabilised against erosion, minimise on-site erosion and the release of sediment or sediment laden stormwater from the site and works areas at all times in accordance with IECA Australasia Best Practice Erosion and Sediment Control Guidelines (November 2008) and to the satisfaction of Council	While site/building works is occurring and until all exposed soil areas are permanently stabilised against erosion
28.	As the excavation and filling of each section of the <i>site</i> is completed it is to be rehabilitated ensuring: a) The final surface of the <i>site</i> is topsoiled, sloped, drained and vegetated or otherwise treated to minimise erosion, infiltration and to prevent ponding of stormwater. b) Rehabilitation ensures that the <i>site</i> is stable and poses no threat to ground or surface water quality	
Access. G	rades, Manoeuvring, Carparks and Signs	
29.	Provide appropriate dust suppression measures onsite and on access road to prevent dust nuisance	At all times
30.	All vehicular access to the site shall be contained within the sealed portions of the road and the subject site's driveways a shall respect all legislative road use requirements for the two-way road.	At all times
31.	Construct a hardstand for nominated areas where heavy vehicles will be driven and parked. Construct a pavement of minimum local access street classification standards (including associated drainage) to all areas where light motor vehicles will be driven or parked. Light vehicle access and carpark areas are to have a durable, dust free surface. This requires all surfaces to be sealed, concreted or paved; Note: The submitted drawings are not consistent with the planning scheme requirements regarding light vehicle access and carpark areas.	Completed within six (6) months of Council approval of the Traffic Management Layout plan and then maintained for the life of the development
32.	All vehicular activities in relation to the use of the development shall be accommodated within each site including but not limited to; a) All loading and unloading; b) Any commercial vehicle servicing the site; c) Any customers, visitors to the site	At all times
33.	The site entry, exits and internal driveways shall be signed and delineated in accordance with the Manual of Uniform Traffic Control Devices and Austroads;	Completed within six (6) months of Council approval





		of the Traffic Management Layout plan and then maintained for the life of the development
34.	 The developer shall provide a fully detailed traffic management layout within two (2) months for Council approval demonstrating: a) Safety controls and/or segregation of Light Vehicle parking bays and parking aisle from Heavy Vehicle circulation ways b) Fully dimensioned internal driveways and car parks in compliance with AS/NZS 2890 (Off-street Car Parking) unless otherwise approved c) Location and type of all road and directional signage for both the site and entry/exits in compliance with the Manual of Uniform Traffic Control Devices and Austroads d) Safe pedestrian movements from parking bays to all structures e) Review conflicts of vehicle paths. 	Within two (2) months of approval
35.	Once a traffic management layout has been approved by Council, the developer shall construct/implement all works within six (6) months of approval ensuring; a) Construct a pavement (including associated drainage) to any new areas where motor vehicles will be driven or parked. Vehicle access and carpark areas are to have a durable, dust free surface. This requires all surfaces to be sealed, concreted or paved. b) Manoeuvring on-site for all types of vehicles to be used for this development. c) The internal driveways and car parks shall be provided in accordance with AS/NZS 2890.1 (Offstreet Car Parking). d) Disabled car parking shall be provided in accordance with AS 1428.1-2009. e) accordance with AS 1428.1-2009. f) The internal paved areas are to be signed and delineated in accordance with the approved plans and Manual of Uniform Traffic Control Devices.	Within six (6) months of approval
36.	The developer shall ensure that the dedicated caretaker carparks are directly adjacent the dwelling and that pedestrians are not required to cross any parking aisles or heavy vehicle circulation ways to gain access to the main caretaker's entrance	Within three (3) months of approval
37.	Prior to commencement of use, obtain a 'Works on Council Property' approval from Council and construct all crossovers demonstrated on approved layout plans	Prior to commencement of use





Stormwater		
38.	Complete and implement the works in accordance with the approved Stormwater Management Plan Document – Concept Post Development Stormwater Management Plan – MT190-0123/PSM2	Within three (3) months of approval
39.	Maintain the dimensions of detention basins in accordance with the approved plan to ensure non-worsening of the existing flow regime to properties that are upstream and downstream of the site.	At all times
Sewerage		
	A separate Plumbing and Drainage Application and Approval is required for any new on-site sewerage disposal system and/or wastewater treatment systems in accordance with the <i>Plumbing and Drainage Act 2002</i>	Within one (1) month of Council approval
40.	Note: Where the approved development's demand exceeds 21 Equivalent Persons, a permit for an Environmentally Relevant Activity (ERA) 63 will be required from the Department of Environment and Heritage Protection.	
COMPLIANCE WITH CONDITIONS		
41.	Within six (6) months of approval the owner/developer is to contact Council to arrange a compliance inspection of the property to assess compliance with the Assessment Manager's Conditions of Approval and the approved plans.	Within six (6) months of approval





RECONFIGURATION OF A LOT and OPERATIONAL WORKS		
NUMBER	CONDITION	TIMING
PLANNING	• •	
General		
4	The development shall be carried out generally in accordance with the approved documents, plans and drawings attached to this approval except where conditions of this approval dictate otherwise.	At all times
1.	For clarity, any change to the development that is not generally in accordance with the approved plans and drawings must be approved by Council pursuant to a 'change application" under Chapter 3, Part 5, Division2, Subdivision 2 of the Planning Act 2016	
2.	The developer/owner is required to reinstate the true eastern property boundary and remove encroachments from Lot 28 on RP734222 or alternatively negotiate purchase of the subject portion from owner of Lot 28 on RP734222 with the formal survey plan lodged for Council endorsement to reflect one or the other	Prior to Council endorsement of formal survey plan.
ENGINEER	RING	
General		
3.	The developer shall ensure every allotment has its own independent energy supply by: (a) Connecting to the reticulated electricity infrastructure network; or (b) An alternative energy supply is provided in	Prior to Council endorsement of formal survey plan.
	accordance with the standards of the relevant regulatory authority.	
4.	The developer is to demonstrate to Council's satisfaction, that electricity and telecommunications are available to serve all allotments or that an agreement exists between the applicant and the service provider. Any works or installation of infrastructure in relation to provision of these services shall be at the owner/developer's expense	Prior to endorsement of survey plans
5.	The developer shall supply each allotment with its own independent telecommunications connection.	Prior to Council endorsement of formal survey plan.
6.	Any shared services traversing another allotment(s) will require the creation of an easement as part of the formal survey plan(s) for subdivision	Prior to Council endorsement of formal survey plan





General C	cont	C
General C		
7.	The installation and maintenance of underground services shall meet all standards set out in the current 'City of Mount Isa Planning Scheme' Engineering Works and Services Policy, Australian Standards, Building Code of	At all times
	Australia and all relevant legislation	
8.	Each lot's public utilities are located and installed so that they do not interfere with public access by pedestrians or vehicles on public roads	At all times
Access, G	Grades, Maneuvering, Carparks and Signs	
9.	A dedicated access between the road carriageway and the property boundary (crossover) shall be provided to each allotment. Crossovers shall be installed as per the following: (a) Any new crossovers/driveways must comply with regulations and permits in relation to works on Council property and the developer shall obtain a 'Works on Council Property' approval (b) Any driveway/crossover must provide a minimum 1.0m clearance from any electricity poles (c) Crossovers shall be installed at all approved accesses to each created allotment. All crossovers shall be designed and constructed in accordance with the IPWEAQ standard drawings for commercial driveways	Prior to Council endorsement of formal survey plan
Stormwate		
Stormwat		
10.	The developer/owner shall formally create easements over the stormwater disposal system and associated drainage servicing all four (4) allotments. The easement documentation must clearly identify each lot's responsibilities of the ongoing maintenance and disbursement of associated costs. All costs associated with the creation of the easement (including registration) shall be at the developer/owner's	Prior to Council endorsement of formal survey plan
	expense and at no cost to Council.	
11.	The developer shall implement all stormwater management works to the satisfaction of Council.	Prior to Council endorsement of formal survey plan
Water		
12.	The developer shall provide each created allotment with its own independent appropriately sized single water service connection and meter assembly / meter box to service the development.	Prior to Council endorsement of formal survey plan.
	Note: Any new or changes to existing water services requires an 'Application for Water Service' to be lodged with Council.	
13.	Prior to endorsement of survey plans, the developer shall provide separate water connections to each allotment in accordance with the Engineering Works and Services Planning Scheme Policy and at the owner/developer's expense. All house drainage and water services, that	Prior to Council endorsement of formal survey plan.





	service the buildings, are to be contained within the boundaries of each separate allotment.	
Sewerage		
14.	Prior to endorsement of survey plans, an as-built services plan for stormwater, water and sewer infrastructure shall be provided to Council at the developer's expense. NCE WITH CONDITIONS	Prior to endorsement of plans
15.	Prior to the Endorsement of the Survey Plan, the owner/developer is to contact Council to arrange a compliance inspection of the property to assess compliance with the Assessment Manager's Conditions of Approval and the approved plans	Prior to endorsement of plans

BUDGET AND RESOURCE IMPLICATIONS

- Potential increased road maintenance costs for Northridge Road due to increased use
- Potential increased maintenance cost for culverts along Barkly Highway for natural waterways in which onsite stormwater flows into.

BACKGROUND

The catalyst for the lodgement of this development application was the owner's occupation of the four (4) industrial sheds located at the property without a Certificate of Classification. However, without the correct planning approvals in place, the private building certifier is unable to issue a new building approval for the sheds located at the property (refer Site History for more detail).

LINK TO CORPORATE PLAN

<u>Prosperous & Supportive Economy</u> – To develop a prosperous and diverse local economy which supports existing industry and encourages new and innovative business and practices.

CONSULTATION (Internal and External)

- Development and Land Use (Manager)
- Land Use
- King and Company
- Engineering/Technical Services
- Plumbing
- Environmental Services
- Local Laws
- Waste

LEGAL CONSIDERATIONS

N/A

POLICY IMPLICATIONS

N/A

RISK IMPLICATIONS

The sheds are currently being occupied without a current Certificate of Classification. While the owner and their engaged private building certifier has assured Council that all fire safety requirements have been met, without a Development Approval a Certificate of Classification cannot be issued. These buildings are occupied by staff of the operations and visitors from the Mount Isa public.





ATTACHMENTS

- Planning Officer's Report
- Consultation
 - Internal
 - External
- Plans for Consideration

REFERENCE DOCUMENT

- Planning Report prepared by Insite SJC Ref GC20-130-T01
- Design Certification (for Carparking, Pavement, Stormwater Drainage, Vehicle Access Works) from Osborne Consulting Engineers
- Stormwater Management Plan prepared by Osborn Consulting Engineers Ref MT19-123af
- Show Cause Notice issued to Owner from Mount Isa City Council on 8 July 2019 NC136-18
- Assessment Number: 04391-72800-000

Report Prepared by:	Report Authorised by:
Planning Officer	David Keenan
01.10.2020	Interim Chief Executive Officer
	07.10.2020





ATTACHMENT 1

Planning Officer's Report





SUMMARY

Proposal

Council has received a development application for a retrospective Development Application for a Material Change of Use for two (2) Industrial/Mechanical Workshops, a Haulage Transport Depot & Caretaker's Dwelling, Reconfiguration of a Lot (1 into 4) & Operational Works (associated with Reconfiguration of a Lot) at 23-35 Northridge Road, Mount Isa

Locality

Locality Plan









Development Application Number

P02-20

Date Received

17.10.2020

Property Description

Lot 2 on plan SP159005

Address

23-35 Northridge Road, Kalkadoon

Site Area

45.540m²

Zoning

Medium Impact Industry Zone





Current Use

Unlawful Medium Impact Industry

Unlawful Transport Depot with Caretaker's Dwelling

Unlawful Warehouse and Showroom (Obtaining planning approval under separate DA – P06-19)

Concurrence Agencies

N/A

Status

QFES Informed Council of Outcome of Inspection	10 June 2020
Show Cause Notice Issued to Owner and all Tenants	8 July 2020
Owner Lodged Development Application	17 August 2020
Council issued Confirmation Notice	31 Aug 2020
Council Requested Extension to Decision Making Period	24 Sept 2020
Applicant agreed to Extension to Decision Making Period	24 Sep 2020
Officers Report Tabled at Council Informal Briefing session	7 Oct 2020

As further detailed under Section 64, Planning Act 2016 -

Where the Assessment Manager (Council), does not decide the application within the period, or extended period, allowed under the development assessment rules, Council relinquish the ability to impose conditions for the development application. As a result, the Standard Conditions (provided by Department of State Development, Manufacturing, Infrastructure and Planning) for a deemed approval are imposed only.

Should the legislative timeframes not be met (a decision not be made), Council will not be legally able to impose any site specific conditions for the development application which could potentially be detrimental to Council and Community.

Matters for Consideration

- Development Approval is required to be obtained by the owner/tenant, prior to Building Certifier issuing a building approval and subsequent Certificate of Classification when the building is complete.
- Main entry of administration building located on side of building
- Front fencing not setback from the road boundary
- A minimum landscaping requirement of 10% is not being achieved (total of 7.5%)
- Limited washdown facilities onsite
- Parking spaces located in front of building line
- No Traffic Impact Assessment lodged with application
- No private open space for caretaker dwelling
- Caretaker dwelling located within 10m of Industrial operation
- No separation of light and heavy vehicle movements being proposed
- No Wastewater Management Plan provided as part of the application

REPORT

Proposal

Council has received a development application for retrospective approval for a Medium Impact Industry Use occurring within two (2) sheds and retrospective approval for a transport depot operating from another at 23-35 Northridge Road, Mount Isa. Council has also received an application for a Reconfiguration of a Lot (1 into 4) and associated Operational Works.





Material Change of Use

The development application was lodged after Council issued a Show Cause Notice on the owner for occupation of the four (4) industrial sheds located at the property without a Certificate of Classification. However, without the correct planning approvals in place, the owner's engaged private building certifier was unable to issue a new building approval for the sheds located at the property (refer Site History for more detail).

Shed 1 (Lot 4) - Haulage Transport Deport & Caretaker's Dwelling

This site will be used as transport deport by a haulage company. Vehicles and trailers may periodically be stored at the site with the majority of trucks and trailers attending the site for shift changes or when minor ancillary repairs are required to be undertaken on fleet vehicles. These repairs are often undertaken within the approximate 1649.3m² workshop and the approximate 314.8m² attached awning.

It was explained to Council's officers that the majority of drivers are bused to the depot from local workers accommodation premises. The site also has a caretaker's dwelling, which is used periodically.

The administration office is located below the caretaker's dwelling.

The application is proposing to provide a total of twenty-six (26) carparks to service the existing shed; either to be located to the north of the workshop or in front of the workshop/caretaker's dwelling. The drawings/plan accompanying the application are indicative that all parking and vehicle movement areas will be sealed in an impervious material. The applicant is currently installing suitable vehicle crossovers for the site. Landscaping has been provided through a combination of onsite and verge landscaping.

Shed 2 (Lot 3) - Industrial/Mechanical Workshop

This site consists of an approximate 1,505m² workshop that is utilised by an operator undertaking repairs and supply of spare parts for engines and plant equipment that they also manufacture (off site).

The operation occurring from the site also includes two administration offices (one standalone and one located within the workshop), a separate ablution block and a demountable building used for storage purposes.

The application is proposing to provide a total of twenty-two (22) carparks. The application plans are indicative that all parking and vehicle movement areas will be sealed with an impervious material. The applicant is currently installing suitable vehicle crossovers for the site. Landscaping has been provided through a combination of onsite and verge landscaping.

Shed 3 (Lot 2) - Industrial/Mechanical Workshop

This site consists of an approximate 1656.8m² workshop that is utilised by an operator undertaking repairs for engines that the company manufactures.

The operation occurring from the site also includes an administration office located in front of the workshop. The application is proposing to provide a total of twenty-four (24) carparks. The application drawings/plans are indicative that all parking and vehicle movement areas will be sealed in an impervious material. The applicant/owner is currently installing suitable vehicle crossovers for the site. Landscaping has been provided through a combination of onsite and verge landscaping





Reconfiguration of the Lot (1 into 4)

The applicant is also proposing to subdivide 23-25 Northridge Road into four separate allotments. Currently, 23-25 Northridge Road has a total site area of 45,540m², with the site proposed to be subdivided into the following areas:

- Lot 1 18,670m²
- Lot 2 8100m²
- Lot 3 9223m²
- Lot 4 9546m²

Operational Works (Required for Reconfiguration)

A requirement of the Reconfiguration of a Lot application is the subsequent application for associated operational works when approved. Due to strict timeframes, the applicant has opted to lodge the ROL and Operational Works applications concurrently.

The applicant is currently in the process of installing new vehicle crossovers suitable for the proposed uses as part of the Material Change of Use application. Three (3) of the four (4) new lots has provided plans generally demonstrating safe and effective vehicle turning circles suitable for the site.

The application also includes a Stormwater Management Plan prepared by a REPQ Engineer in which stormwater from the roofed areas and impervious area will be directed to the rear of each lot (either to an open drain or detention basin), with water being discharged to the natural gully located on the adjacent airport lot.

Site History

Council records indicate in 2004 the current owner of the property constructed four (4) large sheds on the property. Mount Isa City Council were operating under the Mount Isa Planning Scheme 1997, wherein the proposed use of the sheds (Heavy Industries) was nominated as a 'Preferred Use' when located in a Heavy Industry zone. While preferred uses did not require town planning consent, they still were required to comply with the Special Requirements for the use. As a result, Council issued a Notice of Compliance on 6 April 2006.

Council records indicate the owner obtained building approval through a private building certification firm on 12 April 2006, however issued a Notice of Discontinuance on 23 March 2018.

The owner also lodged a development application for a Reconfiguration of a Lot (1 into 4) on 30 June 2006 with Council. This was approved on 14 February 2007, however this development approval lapsed on 14 February 2011 due to inactivity.

On 10 June 2019, Council was notified by QFES that they had undertaken an inspection of Shed 3 at 23-35 Northridge Road and the tenant was not able to produce a copy of Certificate of Classification for the building.

As a result of the outcome of this inspection, Council issued both the owner of the sheds and all tenants with a Show Cause Notice on 8 July 2019 for the unlawful occupation of the building without a Certificate of Classification. All tenants responded in the same way, advising the owner would be rectifying the matter. The owner confirmed that he would be rectifying the matter, and subsequently, Council began working with the owner to resolve the matter.

Initially it was determined that due to the uses currently occurring onsite being very similar to the original definition of Heavy Industrial (with the exception of the operations of Shed 4), Council would permit the sheds to be constructed as per the special requirements of the 1997 Planning Scheme. These requirements included 15% landscaping, sufficient carparking, sealed carparking and vehicle movement areas. While there was 'back and forth' between Council and owner's engaged engineers, the owner's engaged consultants ultimately determined that the lodging of a development application under the current planning scheme was the simpler route. The development application was lodged and considered to be properly made on 17 August 2020.





During this time, the owner undertook the required fire safety measures such as upgrading hydrant systems, fire doors and sealing of access to the hydrants. While QEFS could not provide official confirmation they were satisfied with the work, they did provide verbal confirmation to both Council and the owner's engaged building certifier that QFES final inspections had been undertaken and they would issue official documentation when a building approval was issued.

During this time Council also issued the tenants of Shed 1 and Shed 4 Show Cause Notices under the *Planning Act 2016* for 'Carrying Out Assessable Development without effective permit'. Shed 1 was able to provide evidence that they were not operating as a Freight Depot (as defined by the *City of Mount Isa Planning Scheme 2006*) and a development application was not required. Their operations are inline with the current definition of Transport Depot under the current Scheme though the tenant of Shed 4 was required to lodge a development application for a Warehouse/Showroom use. Subsequently, a development application was lodged and is currently being assessed by Council (Development Application No. P06-19 refers).

Site Details

The subject site is located at 23-35 Northridge Road, described as Lot 2 on plan SP159005. It is located in the Northridge Industrial Estate which was created in 2004 by Mount Isa City Council. Current improvements include four (4) large workshops (all exceeding 1000m² in area); a combined caretaker dwelling/office, 3 administrative offices, detached ablution and storage blocks.

The subject site is located in Medium Impact Industry zone. The subject site has a total area of 45,540m².

Access to the lot is obtained through several vehicle crossovers located along Northridge Road. The owner recently obtained Council approval to upgrade the crossovers to be inline with IPWEAQ Standards.

While each operation has an area in front of the sheds that is sealed, the majority of the rest of the site is unsealed.

There is water main that runs along the front of the property boundary on Northridge Road. The site's sewage needs are met with individual septic systems.

Surrounding developments include a vehicle sales use and heavy vehicle repair use to the north, various industrial activities on single allotments to the north-west, rail freight depot use to the west, freight depot use to the south and vacant land owned by the airport to the south.

Key Details

Material Change of Use

Required Landscaping

As part of the Industry and Infrastructure Activities Code, the development is required to provide a total of 10% on site landscaping, additionally, where a fence is proposed forward of the main building line, the fence line is to be setback from the road boundary so there is landscaping between the road boundary and fence line.

The applicant has proposed to install a total of 7.5% landscaping of the total site area, through a combination of onsite landscaping (nominal 1.8m-2.0m depth inside the property boundary) with balance being located on the verge (within Council's Northridge Road reserve).



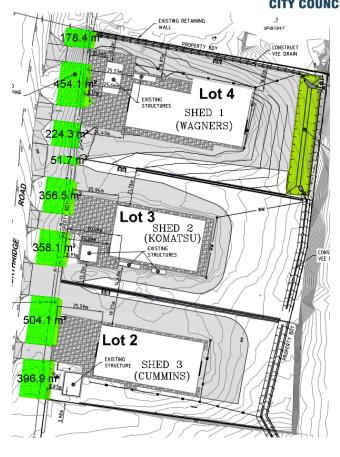
Initially, designs from the applicant involved the applicant attempting to achieve the required 15% landscaping of the previous scheme resulting in landscaping areas (some portions exceeding 1000m²) within the site and within Council's road reserve. This resulted in large internal areas of the site unable to be used for site operations which otherwise could be used on for onsite carparking areas.

From Council's point of view, the current design is a better outcome and meets the expectations of the Performance Outcomes in which it provides an attractive streetscape and, overall, enhances the amenity of the zone.

It also believed that the inclusion of verge landscaping will prevent this area being used as impromptu vehicle parking for staff and fleet vehicle (especially the transport depot use).

No details in regards to the type of landscaping proposed to be included have been provided as part of this application. A condition will be included requiring the owner to provide a detailed landscaping plan specifying plant species and pot sizes for Council approval prior to installation if anything other than turf is proposed. The landscaping plan must meet the requirements of the Landscaping Code.





Reconfiguration of the Lot (1 into 4)

Stormwater Management Plan

As part of the development application, the applicant has provided a Stormwater Management Plan prepared by a Registered Professional Engineer Queensland Consulting Engineers firm.

As part of the proposed development, stormwater runoff from both the structures and proposed hardstand areas will either be directed into proposed detention basins at the rear of proposed allotments 1 and 4, or vee drains situated both the rear and side boundaries of other allotments, and ultimately flowing into the detention basins.

The collected stormwater will then be discharged into the adjacent allotment owned by Mount Isa Airports utilising the natural overland flow into the natural watercourses located on this allotment with this water eventually flowing into the Leichardt River.

Council will require that an easement be created over all Stormwater Management infrastructure.





Planning Assessment

Material Change of Use

Defined Use

- Medium Impact Industry
- Transport Depot
- Caretakers Dwelling

Level of Assessment

Code Assessable

Applicable Planning Scheme Codes

- Medium Impact Industry Zone Code
- Industry and Infrastructure activities Code
- Residential Activities Code (Caretaker Dwelling Only)
- Landscaping Code
- Parking, Access and Loading Code
- Engineering Works and Services Code
- Excavation and Filling Code

Applicable Overlays

- Biodiversity Overlay Code
- Bushfire Hazard Overlay Code
- Airport Environs Overlay Code





Reconfiguration of a Lot

Level of Assessment

Code Assessable

Applicable Planning Scheme Codes

- Reconfiguring of a Lot Code
- Medium Impact Industry Zone Code
- Engineering Works and Services Code
- Water Quality Code (if applicable)

Applicable Overlays

- Biodiversity Overlay Code
- Bushfire Hazard Overlay Code

Operational Works (Associated with Reconfiguration)

Level of Assessment

Code Assessable

Applicable Planning Scheme Codes

- Engineering Works and Services Code
- Water Quality Code (if applicable)





Industry and Infrastructure Activities Code

Assessment has determined development is generally able to achieve the requirements of the code, except where outlined below.

Performance Outcomes	Acceptable Outcomes	Proposed Development	Council Assessment	Statement of Reasons
		chmarks for Assessable Developmen	nt and Requirements for Accepted Development	
Amenity	and Safety			
PO 1	AO 1.1 AO 1.2	Main entrances of existing administrative buildings are located on the side of building as opposed along the main road frontage	Making the applicant/owner relocate doors to be situated along the road frontage is an unnecessary expense due onsite parking being proposed to be located in close proximity to the office.	Due to the proposed placement of visitor parking in front of admin areas and there being no street access to the premises, the current location of main entrances is considered to be acceptable
PO 6	AO 5.6	Fencing type and material not identified as part of the application	Fencing onsite currently consists of a combination of cyclone fencing and large tubular styling gates. Council to include for condition that fencing to remain the same or if new fencing is proposed; it must be atleast 50% transparent if over 1.5m in height.	
Fencing	and Gates			
PO 7	AO 7.1	Fence not setback from front boundary	While fencing is located on the property front boundary setback instead of being setback behind a landscaping strip, the inclusion of an approximate 15m deep landscaping area within the road reserve allows for the proposed development to meet the expectations of the Performance Outcome of contributing positively to the character of the streetscape and enhance the amenity of the site.	Proposed landscaping and current fencing material improves the streetscape
Landsca		T		T
AO.10	AO 10.1	10% of landscaping not provided on site but rather majority provided within road reserve	The proposed development provides a total 7.5% landscaping through a combination of onsite landscaping (1.8m-2.0m deep landscaping strip within	Proposed landscaping improve the site amenity without restricting site operations



Performance Outcomes	Acceptable Outcomes	Proposed Development	Council Assessment	Statement of Reasons
	AO 10.2		the property boundary along the front) and verge landscaping located in the road reserve. This proposed arrangement is considered to be acceptable as it provides for an attractive streetscape without removing areas onsite that could otherwise be used for site operations.	
			A standard condition that all landscaping is to be serviced by the reticulated irrigation system to promote healthy and robust growth to be included.	
Storage	and Waste N	Management		
PO 13	AO 13.1	Some uses have wash down bays No oil separators located onsite Tires washed on onsite at Transport Deport	All of the operations currently occurring at the premise are undertaking vehicle repairs in some capacity. Only one (1) of the workshops had a wash down bay with the other workshop contemplating the installation of one in the future. None of the operations utilised oil separators as part of their operations. Additionally, it was noted that the Transport Depot use was washing tyres outside the use of dedicated wash down bay. This Performance Outcome was assessed by Council Environmental Services section and they have included conditions to restrict and mitigate to the discharge of contaminants into stormwater collection areas.	Conditions pertaining to the installation of washdown bays if required and measures to prevent containments being released in waterways to be included.
Traffic Pa	arking and A	Access	•	
PO 14	AO 14.5	Vehicle parking located in front of the main building line	The proposed development have indicated that some of the required carparking is to be located in front main building. As the planning report does not detail the	Due to extensive landscaping along the frontage, parking Infront of



Performance Outcomes	Acceptable Outcomes	Proposed Development	Council Assessment	Statement of Reasons		
			reason for this, it can only be assumed that this was determined as being the best location as in minuses light and heavy vehicle interaction.	the building line, parking will not dominate the road frontage.		
Assess	Assessment benchmarks for Assessable Development Only					
Traffic Pa	arking and Ac	cess				
PO 9	AO 9.1	No Traffic Impact Assessment (TIA) lodged as part of the application	The applicant has exceeded carparking requirements and provided detailed concept turn paths plans, including ingress/egress for the site and onsite vehicle movement. Council see no need for the applicant to lodge a TIA	Submitted parking and concept turn path plans provided sufficient information required to assess the application		

Residential Activities Code (Caretaker Dwelling Only)

Assessment has determined development is generally able to achieve the requirements of the code, except where outlined below.

Performance Outcomes	Acceptable Outcomes	Proposed Development	Council Assessment	Statement of Reasons		
Assess	Assessment benchmarks for Assessable Development and Requirements for Accepted Development					
Amenity	and Safety	•				
PO 1	AO 1.1	Services located on building along front of building	It was observed that there is a hot water system and refrigerative air conditioner units located along the front building facing Northridge Road. Condition to be included that these services are to be screened or removed from view.	Can be conditioned to be screened from public view		
P06	A0.6.1	Doesn't appear to be any window tints or window hoods located on existing upper portion of building used as caretakers dwelling	There are no window hoods located or proposed to be included to the existing caretaker's dwelling building. Due to the fact that building is already constructed and there being an eave that provides shades to the windows	Roof eave of existing caretaker dwelling provides additional		



Performance Outcomes	Acceptable Outcomes	Proposed Development	Council Assessment	Statement of Reasons
			on the top level, Council will not require any additional window hoods to be installed.	reprieve from Mount Isa sun.
Traffic, P	arking and <i>i</i>	Access		
PO 12	AO 12.2	More than one crossover	Assessed as part of Technical Services assessment of the development application.	
	AO 12.3	There are no proposed covered carparks		
	AO 12.4	Parking located is located between building and primary road frontage		
	oace: where retirement fa	• • • • • • • • • • • • • • • • • • •	pancy, dwelling house, dwelling unit, multiple dwelling,	residential care facility or
AO.15	AO 15.2	No detail in regards to private open space provided for caretakers dwelling.	The existing caretaker dwelling building does not provide any Private Open Space that meets the requirement of the scheme; instead, there appears to be two small balconies. One is located off a bedroom and the other ones appears to be located off a living area.	Cost to install first storey private open space on existing building determined to be expense, not necessary by the developer.
			Requiring the owner to install private open spaces on the first storey would likely prove to be of great expense to the owner and is not considered necessary in this instance	



Performance Outcomes	Acceptable Outcomes	Proposed Development	Council Assessment	Statement of Reasons
Addition	 al requireme	ents for caretaker's accommodation		
PO 19	AO 19.1	Not separated from use by medium impact industry use by 10m No fenced private open space	The caretaker's dwelling is located approximately 6.4m from the western portion of Lot 4's workshop but it is located 11m from the main vehicle entrance to the site.	Caretaker Dwelling considered reasonable from site operations.
			It has already been determined that additional private open space is not required due to the expense to do so. and if required would be unfenced due to location on first storey.	

Carparking, Access and Loading Code

Assessment has determined development is generally able to achieve the requirements of the code, except where outlined below.

Performance Outcomes	Acceptable Outcomes	Proposed Development	Council Assessment	Statement of Reasons
Require	ements for	Accepted Development Only		
Shade St	tructures			
PO 8	PO 8.1	Performance Solution. No covered or shaded carparks proposed	The applicant has provided no inclination that any of the carparks will be shaded. Due to the number of total carparks, the location of the subject site and expected cost to the undertake such works, Council will not be requiring the owner/development to construct shade sails or carports.	Due to the number of total carparks and location, covered carparking area is not considered necessary.



Performance Outcomes	Acceptable Outcomes	Proposed Development	Council Assessment	Statement of Reasons
			Council can hope the owner/developer may install feature trees as part of their required landscaping that may produce shading for carparking along the front.	

Engineering Works and Services Code

Assessment has determined development is generally able to achieve the requirements of the code, except where outlined below.

Performance Outcomes	Acceptable Outcomes	Proposed Development	Council Assessment	Statement of Reasons				
Assessment benchmarks for Assessable Development and Requirements for Accepted Development								
Infrastruc	ture Servic	es						
PO 2	AO2 2.1	Not connected to a reticulated sewerage system	While the site is not serviced by a reticulated sewerage system, the planning report indicates that each operation has its own septic system. Technical Services has required that owner/developer provide details plans of all septic systems prior to Council endorsing the survey plans.	Onsite septic system utlised instead.				





Water Quality Code

Assessment has determined development is generally able to achieve the requirements of the code, except where outlined below.

Performance Outcomes	Acceptable Outcomes	Proposed Development	Council Assessment	Statement of Reasons					
Assess	Assessment benchmarks for Assessable Development and Requirements for Accepted Development								
Plan to a	void/minims	se new Impacts							
PO 2	P02.1	No wastewater management plans has bein provided as part of this application.	It was observed that Transport Depot use wash tires outside the confines of a wash down bay.	Sufficient conditions from Environmental Services to prevent the occupier/s from					
			To be assessed by Council's Environmental Services section	permitted contaminated waste water entering in the stormwater collection areas.					

Landscaping Code

Assessment has determined development is generally able to achieve the requirements of the code

Excavation Code

Assessment has determined development is generally able to achieve the requirements of the code

Reconfiguration of a Code

Assessment has determined development is generally able to achieve the requirements of the code

Excavation and Filling Code

Assessment has determined development is generally able to achieve the requirements of the code





Airport Environs Overlay Code

Assessment has determined development is generally able to achieve the requirements of the code

Biodiversity Overlay Code

Assessment has determined development is generally able to achieve the requirements of the code

Bushfire Hazard Overlay Code

Assessment has determined development is generally able to achieve the requirements of the code

Infrastructure Charges

Due to 23-35 Northridge Road being located outside at Priority Infrastructure Area (PIA) of the Local Government Area Infrastructure Plan (LGIP), Council is unable to levying Infrastructure Charges on either the approval for the Material Change of Use or Reconfiguration of the Lot.

CONCLUSION

Council has received a development application for retrospective approval for a Medium Impact Industry Use occurring within two (2) sheds and retrospective approval for transport deport at 23-35 Northridge Road, Mount Isa. Council has also received an application for a Reconfiguration of a Lot (1 into 4) and associated Operational Works.

The catalyst for the lodgement of this development application was the owner's occupation of the four (4) industrial sheds located at the property without a Certificate of Classification. However, without the correct planning approvals in place, the private building certifier was unable to issue a new building approval for the sheds located at the property.

The proposed development generally complies with the relevant codes and where it does not, has been conditioned to achieve compliance.

It is therefore recommended that Council approve retrospective approval of two (2) industrial workshops and a transport depot and caretaker's dwelling. The application also includes the proposal to subdivide the premises into four (4) individual parcels and undertake associated operational works at 23-35 Northridge Road, Mount Isa





ATTACHMENT 2

Consultation





Consultation (internal/external)

Internal

Land Use

Council's Land Use Officer Coordinator, has assessed the development as satisfactory for approval, subject to conditions. These are been included in the table of conditions at the start of the report.

Waste Management

Council's Waste Management Team Leader, has assessed the development as satisfactory for approval.

Local Laws

Council's Specialist - Local Laws, has assessed the development as satisfactory for approval.

Plumbing

Council's Plumbing Inspector, has assessed the development as satisfactory for approval.

Environmental Health

Council's Environmental Services Officer, has assessed the development as satisfactory for approval, subject to conditions. These are been included in the table of conditions at the start of the report and provided the following comments:

The development application is seeking approval for a Development Permit - Material Change of Use for Medium Impact Industry, Transport Depot & Caretakers Accommodation on land located at 23-35 Northridge Road, described as Lot 2 on SP159005. The application also includes a Reconfiguring a lot for a one (1) lot into four (4) lot subdivision. The existing buildings on the site (Sheds 1, 2 and 3) are used for the purposes of storing and repairing heavy vehicles and machinery.

The site is not listed on either the Environmental Management Register or the Contaminated Land Register.

The proposed development has been assessed for potential environmental impacts and concerns in relation to noise impacts to surrounding areas, waste management, and releases to land, water and air. Assessment of the proposed development has given rise to conditions below (Table 1).

It should also be noted that in order to achieve best practice environmental management, the Code of Practice for motor vehicle workshops should be observed when servicing vehicles and machinery.

Technical Services / Engineering Services/ Water and Sewerage

Please refer to the attached Technical Services assessment, provided by Council's Coordinator Technical Services.





Technical Services Assessment

Material Change of Use

9.3.4 Industry and Infrastructure Activities Code

9.3.4.1 Assessment benchmarks for assessable development and Requirements for accepted development (Industry and Infrastructure Activities Code)

Performance Criterion	Acceptable / Probable Solution	Satisfactory for Approval		Statement of Reason	Additional
		Condition	Timing		Comments for Memo
Amenity and Safety					
PO 3 Development does not adversely impact on the amenity of adjoining and	Development achieves the air quality design objectives m	Provide appropriate dust suppression measures onsite and on access road to prevent dust nuisance;	At all times	Standard condition to reinforce developer's requirements.	
amenity or adjoining and nearby sensitive land uses, including, but not limited to the impacts of: (a) air pollution; and (b) noise; and (c) vibration; and (d) odour; and (e) dust; and (f) heat and light; and (g) lack of privacy; and (h) other emissions.	AO 3.2 Development achieves the acoustic quality objectives for sensitive receptors set out in the <i>Environmental Protection (Noise) Policy 2008.</i> AO 3.3 Where not within an <i>Industry zone</i> the use does not involve an Environmentally Relevant Activity (<i>ERA</i>) AO 3.4 Odour emissions produced on-site cannot be detected beyond the boundaries of the <i>site</i> . AO 3.5 Impacts from dust produced on-site do not extend beyond the boundaries of the <i>site</i> . AO 3.6 Any proposed glass does not exceed a maximum degree of reflection of both heat and light of 20 per cent. AO 3.7 Development within 150 metres of a lot containing a	Prior to the commencement of use, any washdown activities shall require a separate Plumbing and Drainage Application and approval for the washdown bay water treatment system in accordance with the Plumbing and Drainage Act 2002.	Prior to commencement of use	Although no washdown bays are evident on the submitted plans, due to the industrial use, it is possible that the occupants may undertake washdown activities, thus a standard condition has been included to ensure additional approval is sought.	





Performance Criterion	Acceptable / Probable Solution	Satisfactory for Approval		Statement of Reason	Additional
		Condition	Timing		Comments for Memo
	zone, Medium density residential zone, Community facilities zone, Mixed use zone or Rural residential zone: (a) does not result in adverse impacts at or beyond the boundary of the <i>site</i> due to noise that exceeds 3dB(A) above the background level between Monday to Saturday (during the period commencing at 6am and ending at 6pm on the same day); and (b) does not produce audible noise at or beyond the boundary of the <i>site</i> from 6:00pm Saturday to 6:00am the following Monday; and (c) does not involve an Environmentally Relevant Activity (ERA); and (d) does not produce vibrations that exceed the maximum acceptable levels identified in Australian Standard AS 2670.2 Evaluation of human exposure to whole of body vibration, Part 2: continuous and shock induced vibration in buildings (1-80Hz); and (e) ensures that odour emissions produced on-site cannot be detected beyond the boundaries of the <i>site</i> ; and (f) ensures that impacts from dust produced onsite do not extend beyond the boundaries of the <i>site</i> .				
	AO 3.8 Development on a <i>site</i> that has a common boundary with an existing <i>sensitive land use</i> , or a lot in the Low density residential zone, Medium density residential zone, Community facilities zone, Mixed-use zone or Rural residential zone:				
	 (a) has a 1.8-metre-high solid fence provided along the entire common boundary; and (b) ensures every side and rear wall of a building that faces a common boundary does not contain openings that may allow noise emissions; and ensures every window that has direct views into windows of a residential dwelling is provided with fixed screening or glazing that is not greater 				



×	***	
MOL	JNT	ISA
CITY	COU	NCIL

Performance Criterion	Acceptable / Probable Solution	Satisfactory for Approval		Statement of Reason	Additional
		Condition	Timing		Comments for Memo
	than 75 per cent transparent to obscure views to, and maintain privacy of, the residential dwelling; and (d) screens all noise emitting devices, such as airconditioning equipment, pumps and ventilation fans; and (e) provides acoustic screening between all areas where activities are permitted to occur outside of the building and the common boundary.				
Fences and Gates					
PO 9 Gates do not open beyond the property boundary.	AO 9.1 Gates located on a property boundary do not open outward onto the street or an adjoining property.	Gates located on a property boundary do not open outward onto the street or an adjoining property.	At all times	Standard condition to reinforce developer's requirements.	
Storage and waste management	ent				
PO 12 Storage areas for equipment, goods, materials, and refuse containers are: (a) located on-site; and (b) screened from the street and any adjoining land that is located in a Low density residential zone, Medium density residential zone, Mixed use zone or Rural residential zone; and (c) adequately sized to accommodate the refuse generated onsite; and (d) conveniently accessible to	AO 12.1 Refuse container storage areas are: (a) located on-site; and (b) not located within any required setback or landscaping areas; and (c) not located within a flood hazard area; and (d) screened from public view, by a solid fence or wall that is 1.8 metres in height, measured from ground level; and (e) provided on an imperviously sealed pad that drains to an approved waste disposal system; and (f) provided with a tap; and (g) large enough to accommodate at least one standard industrial refuse bin of a size appropriate to the nature and scale of the refuse generated by the use. AO 12.2 Other outdoor storage areas are:	Refuse container storage areas are: (h) located on-site; and (i) not located within any required setback or landscaping areas; and (j) not located within a flood hazard area; and (k) screened from public view, by a solid fence or wall that is 1.8 metres in height, measured from ground level; and (l) provided on an imperviously sealed pad that drains to an approved waste disposal system; and (m) provided with a tap; and (n) large enough to accommodate at least one standard industrial refuse bin of a size appropriate to the nature and scale of the refuse generated by the use.	Prior to commencement of use and then maintained	Standard condition to reinforce developer's requirements.	





Performance Criterion	Acceptable / Probable Solution	Satisfactory for Approval		Statement of Reason	Additional
		Condition	Timing		Comments for Memo
collection and delivery vehicles; and (e) designed and equipped to be kept clean and dust free at all times.	(a) not located within any required setback from a zone or road boundary prescribed by this code or the applicable zone code; and in an enclosed area or otherwise screened from view from the street, other public areas and adjoining properties. AO 12.3 There are no exposed stockpiles of raw or processed materials greater than 30m³ in total volume. AO 12.4 Materials stored on-site that are capable of generating air contaminants either by wind or when disturbed, are managed by: (a) being wholly enclosed in a building or storage bins; or a program to suppress material so it cannot become airborne.				
PO 13 Development does not release liquid waste or other potential contaminants.	AO 13.1 Development provides for the on-site collection, treatment and disposal of liquid waste and other potential contamination sources. AO 13.2 Development provides for spills to be wholly contained and retained on-site for subsequent removal and disposal by an approved means. AO 13.3 Any material discharged to sewer: (a) comprises only normal domestic wastewater; and (b) is not greater in quantity than the design levels specified in Schedule 6: Engineering works and services planning scheme policy.	Development provides for the on-site collection, treatment and disposal of liquid waste and other potential contamination sources and provides for spills to be wholly contained and retained on-site for subsequent removal and disposal by an approved means.	At all times		



× 🚄	
MOUNT IS	3/
CITY COUNC	11

Performance Criterion	Acceptable / Probable Solution		Satisfactory for Approval		Statement of Reason	Additional
				Timing		Comments for Memo
	Roof water is directed away from are contamination.	eas of potential				
Traffic, parking and access						
PO 14 The design and layout of vehicle parking, loading, crossover and access areas: (a) provides safe and efficient vehicular and pedestrian movement; and (b) enables the loading and unloading of goods and waste to	AO 14.1 All vehicle manoeuvring and parking areas on the site are sealed with a material that will reduce the amount of dust generated by vehicle movements. AO 14.2 All loading and unloading facilities are provided on-site. AO 14.3	vehicles will be dr minimum local (including associar vehicles will be di carpark areas are requires all surface Note: Gravel is	stand for nominated areas where heavy iven and parked. Construct a pavement of access street classification standards ted drainage) to all areas where light motor riven or parked. Light vehicle access and to have a durable, dust free surface. This es to be sealed, concreted or paved; s not considered acceptable in meeting the requirements for areas where motor iven or parked.	use	Standard condition to reinforce developer's requirements.	
occur wholly within the site; and (c) does not dominate the road frontage; and (d) is visually unobtrusive from the street and	Crossovers constructed are reinforced industrial rated crossovers in accordance with Schedule 6: Engineering works and services planning scheme policy.	development shall including but not li d) All loadi e) Any con	ties in relation to the use of the I be accommodated within the site imited to; ing and unloading; inmercial vehicle servicing the site; stomers, visitors to the site	At all times	Standard condition to reinforce developer's requirements.	
complements the character and amenity of the area. AO 14.4 Vehicle parking areas are locate at the side or the rear of the fron building line on the site. AO 14.5	AO 14.4 Vehicle parking areas are located at the side or the rear of the front building line on the site. AO 14.5 Visitor parking is located adjacent to the visitor entry to the main	All vehicular accessealed portions of and shall respect atwo-way road. Should it become patronising the site requirement, Cour works at the devel	es to the site shall be contained within the the road and the subject site's driveways all legislative road use requirements for the evident that the occupants/vehicles e are unable to comply with this noil reserves the right to enforce additional lopers expense such as the addition of noulders within the road reserve.	At all times	Standard condition to reinforce developer's requirements.	
		and delineated in	tits and internal driveways shall be signed a accordance with the Manual of Uniform vices and Austroads;	Prior to commencement of use	Standard condition to reinforce developer's requirements.	
			shall provide a fully detailed traffic out within two (2) months for Council rating:	Within 2 months of this approval	The applicant has not adequately demonstrated sufficient road user safety within	





Performance Criterion Acceptable / Probable Solution			Satisfactory for Approval		Statement of Reason	Additional
			Condition	Timing		Comments for Memo
		parking bay circulation w g) Fully dimension compliance Parking) unling the for both the Manual of L Austroads	rols and/or segregation of Light Vehicle is and parking aisle from Heavy Vehicle vays sioned internal driveways and car parks in with AS/NZS 2890 (Off-street Car less otherwise approved d type of all road and directional signage site and entry/exits in compliance with the Iniform Traffic Control Devices and		the sites and must provide further evidence for approval.	
		Council, the deve prior to commence g) Construct drainage will be doncarpark surface. concrete h) Manoeur used for i) The interprovided street Ca j) Disabled accordark) accordark) accordary l) The interprovided street Ca j) Disabled accordary large l	Inagement layout has been approved by loper shall construct/implement all works iment of use ensuring; ct a pavement (including associated be) to any new areas where motor vehicles riven or parked. Vehicle access and areas are to have a durable, dust free. This requires all surfaces to be sealed, and or paved. Vehicles of vehicles to be this development. The provided in accordance with AS/NZS 2890.1 (Offair Parking). It car parking shall be provided in the with AS 1428.1-2009. The with AS 1428.1-2009. The provided plans and of Uniform Traffic Control Devices.	Prior to commencement of use	Standard condition to reinforce developer's requirements.	





9.3.6 Residential Activities Code

9.3.6.1 Assessment benchmarks for assessable development and Requirements for accepted development (Residential Activities Code)

Performance Criterion	Acceptable / Probable Solution	Satisfactory for Approval		Statement of Reason	Additional Comments for	
		Condition	Timing		Memo	
Traffic, parking and access						
Po 12 Parking and access layout must: (a) promote safe and efficient vehicular movement; and (b) be designed to be visually unobtrusive from the street; and provide all weather parking; and (c) not adversely impact upon the amenity of the neighbourhood; and (d) ensure minimal loss of on-street parking spaces.	AO 12.1 Development (other than in the Rural zone) is accessed via a constructed and sealed road. AO 12.2 A maximum of one vehicle crossing is constructed per site. AO 12.3 For a dwelling house, dual occupancy, dwelling unit or caretaker's accommodation, at least one of the required minimum of two car parks is under a covered area. AO 12.4 On-site car parking is not located between the building and the primary road frontage. AO 12.5 For development involving more than eight dwellings, an onsite maneuvering area for service vehicles is provided and designed in accordance with Schedule 6: Engineering works and services planning scheme policy.	Prior to commencement of use, for the caretaker's dwelling, the developer shall ensure that the dedicated caretake carparks are directly adjacent the dwelling and that pedestrians are not required to cross any parking aisles or heavy vehicle circulation ways to gain access to the structure.	Prior to commencem ent of use.	A condition has been included to ensure that the dedicated caretaker parking bays are directly accessible to the dwelling structure.		
Additional requirements for						
PO 13 Where mail delivery facilities are required, they are provided in an attractive and convenient manner.	AO 17.1 Mailboxes are: (a) contained in a single structure on the <i>road frontage</i> adjoining the main pedestrian entry to the <i>site</i> ; or (b) contained in, or adjoining, the building foyer and readily accessible to mail delivery services. AO 17.2 Mailboxes are compliant with Australia Post standards for	Where a mailbox is required at any of the allotments, the developer shall ensure that they are; (a) contained in a single structure on the road frontage adjoining the main pedestrian entry to the site; or (b) contained in, or adjoining,	Prior to commencem ent of use	Standard condition to reinforce developer's requirements.		





Performance Criterion	Acceptable / Probable Solution	Satisfactory for Approval		Satisfactory for Approval		Statement of Reason	Additional Comments for
		Condition	Timing		Memo		
		readily accessible to mail delivery services.					





9.3.6.2 Assessment benchmarks for assessable development only (Residential activities code)

Performance Criterion	Acceptable / Probable Solution	Satisfactory for Approval		Statement of Reason	Additional Comments
		Condition	Timing		for Memo
Storage and waste manageme	nt				
PO 13 Storage areas for equipment, goods, and materials and refuse containers are provided which are: (a) screened from the street and any adjoining property; and (b) adequately sized to accommodate the refuse generated onsite; and (c) conveniently accessible to collection and delivery vehicles; and (d) able to be kept clean and dust free at all times.	AO 13.1 Refuse container storage areas are: (a) provided within the site; and (b) not located within any required setbacks from an adjoining land use or road boundary; and (c) not located within a flood hazard area; and (d) screened from view by a minimum 1.8-metre-high solid fence or wall; and (e) provided on an imperviously sealed pad that drains to an approved waste disposal system; and (f) provided with a lockable tap within 5 metres; and (g) separated by at least 3m from the common boundary of any adjoining lot containing a sensitive land use, or located in the Low density residential zone or Medium density residential zone or Medium density residential zone or standard commercial refuse bin (if required) that is of a size appropriate to the nature and scale of the use. AO 13.2 Other outdoor storage areas are: (a) not located within any required setback from a zone or road boundary prescribed by this code or the applicable zone code; and (b) in an enclosed area or otherwise screened from view from the street, other public areas and adjoining properties. AO 13.3 Materials stored on-site that are capable of generating air contaminants either by wind or when disturbed, are managed by:	Prior to commencement of use provide a dedicated refuse storage area for the caretaker's dwelling compliant with the following: (g) located directly adjacent the dwelling; (h) not located within any required setbacks from an adjoining land use or road boundary; and (i) screened from view by a minimum 1.8-metre-high solid fence or wall; and (j) provided on an imperviously sealed pad that drains to an approved waste disposal system; and (k) provided with a lockable tap within 5 metres; and (l) large enough to accommodate at least one standard commercial refuse bin (if required) that is of a size appropriate to the nature and scale of the use.	Prior to commencem ent of use	Standard condition to reinforce developer's requirements.	





Performance Criterion	Acceptable / Probable Solution	Satisfactory for Approval Statement of Reason		Additional Comments	
		Condition	Timing		for Memo
	(a) being wholly enclosed in a building or storage bins; or suppressed so material cannot become airborne.				





9.4.2 Engineering Works and Services Code

9.4.2.1 Assessment benchmarks for assessable development and Requirements for accepted development (Engineering Works and Services Code)

Performance Criterion	Acceptable / Probable Solution	Satisfactory for Approval	Statement of Reason	Additional	
		Condition	Timing		Comments for Memo
Infrastructure services					
PO 1 Development is provided with a water supply that is adequate for the current and future.	AO 1.1 Development is connected to the reticulated water supply infrastructure network and is designed and constructed in accordance with Schedule 6:	At all times, the owner/developer shall meet the requirements of the Queensland Fire Service for provision of fire fighting for the development.	At all times	Standard condition to reinforce developer's requirements.	
for the current and future needs of the intended uses.	Engineering works and services planning scheme policy.	Prior to commencement of use, ensure every allotment has its own independent appropriately sized single water service connection and meter assembly / meter box to service the development.	Prior to commencement of use	Due to the RAL, each allotment will require its own independent service connections.	
		Any new or changes to water services requires an 'Application for Water Service' to be lodged with Council.			
PO 2 Development is provided with an appropriate energy supply approved by and installed in accordance with the standards of the relevant energy regulatory authority.	AO 3.1 (a) Development is connected to the reticulated electricity infrastructure network; or An alternative energy supply is provided in accordance with the standards of the relevant regulatory authority.	Prior to commencement of use, ensure every allotment has its own independent energy supply by: (C) Connecting to the reticulated electricity infrastructure network; or (d) An alternative energy supply is provided in accordance with the standards of the	Prior to commencement of use	Standard condition to reinforce developer's requirements.	
PO 3 Development is connected to appropriate telecommunications infrastructure.	AO 4.1 Development is connected to telecommunication infrastructure in accordance with the standards of the relevant regulatory authority.	relevant regulatory authority. Prior to commencement of use, ensure every allotment has its own independent telecommunications connection.	Prior to commencement of use	Standard condition to reinforce developer's requirements.	
PO 6 Development has a safe and effective means of sewerage treatment and disposal for the level of demand generated.	AO 6.1 Where a connection to the reticulated sewerage infrastructure network is not available, sufficient area is to be provided on the development site for an appropriately sized on-site effluent treatment and	Within two (2) months of this approval, provide Council with a report certified by a Registered Professional Engineer of Queensland (RPEQ) including detailed plans, modelling and/or calculations to demonstrate that the sewerage requirements of the proposed development can be	As specified	Insufficient detail has been provided in the application to determine that sufficient sewerage	



×	***	
MOL	JNT	ISA
CITY	COU	NCIL

Performance Criterion	Acceptable / Probable So	lution	Satisfactory for Approval	Statement of Reason		Additional	
			Condition	Timing		Comments for Memo	
	disposal system to meet the development.	e needs of the	met on-site by existing infrastructure and obtain Council's approval prior to commencement of use. Should the developer failure to demonstrate adequate sewerage treatment and disposal for each		treatment and disposal services each site.		
			site, they will be required to design and implement adequate infrastructure prior to use.				
			A separate Plumbing and Drainage Application and Approval is required for any new on-site sewerage disposal system and/or wastewater treatment systems in accordance with the Plumbing and Drainage Act 2002.	Prior to commencement of works			
			Note: Where the approved development's demand exceeds 21 Equivalent Persons a permit for Environmentally Relevant Activity (ERA) 63 will be required from the Department of Environment and Heritage Protection.				
Roads and access							
that:	•	AO 8.1 Roads are designed and constructed in accordance with Schedule 6: Engineering works and services planning scheme policy.	Prior to commencement of use, obtain a 'Works on Council Property' approval from Council and construct all crossovers demonstrated on approved layout plans.	Prior to commencement of use	Standard condition to reinforce developer's requirements.		
	enough to carry estimated s of travelling and parked and						
(ii) provide for	the safe passage of vehicles,						
(iii) provide for	s and cyclists; and the discharge of stormwater n contributing catchments; and						



×	×	
MOI	INIT	ICA
IVIU City	COU JN I	NCIL NCIL

Performance Criterion Acceptable / Probable So		Acceptable / Probable Sol	ution	Satisfactory for Approval		Statement of Reason	Additional	
					Condition	Timing		Comments for Memo
(c)	(i) (ii)	controls vehicle the carriageway conveys road pa stormwater drai	ovide: pedestrians clear of					
Storn	(ii) (iii) (iv) nwater d	and a corridor alloca additional amen	for vehicles onto properties; Ited for public utilities; and Ity for minor roads.					
or net	overlar directe where	ainage systems ave the capacity nwater flows so and runoff is ad to areas there is no	AO 9.1 All stormwater runoff from suconstructed, altered or other development on an allotmen lawful point of discharge. AO 9.2 Development does not requipumps in order to achieve a discharge.	wise affected by t is discharged to a re the use of stormwater	Prior to commencement of civil works, Council shall undertake an independent professional consultant review of the developer's proposed stormwater management controls at the applicant's expense. No works shall be undertaken until Council has approved the Stormwater Management Plan. The assessment shall also include the adequacy of the kerbing on the side boundaries to direct flow towards the rear drains and detention basins.	Prior to commencement of civil works	As Council does not have an adequately qualified professional on staff to assess the proposed stormwater management and associated civil works, a consulting professional will need to be engage.	
(b)	hazard and runoff	ge to property or ds for motorists; is directed to a point of	AO 9.3 Stormwater drainage is desi accordance with Schedule 6 and services planning sch	S: Engineering works	Once the Stormwater Management Plan is approved, the developer shall complete the works in accordance with the plan. Maintain the dimensions of detention basins in accordance with the approved plan to ensure non-	Prior to commencement of use At all times	Standard condition to reinforce developer's requirements. Standard condition to reinforce developer's requirements.	



\star	
MOUNT IS	A

Perf	ormance Criterion	Acceptable / Probable Solution	Satisfactory for Approval	Statement of Reason	Additional	
			Condition	Timing		Comments for Memo
(c)	controlled outlet structures; and development retains the existing hydrological regime (surface and groundwater cycle and flow) to protect vegetation and habitats in and adjoining watercourses.	Where the stormwater drainage system includes an underground pipe drain system, runoff from roofs and paved areas is to be connected directly to the pipe drain system.	worsening of the existing flow regime to properties that are upstream and downstream of the site.			





9.4.3 Excavation and Filling Code

9.4.3.1 Assessment benchmarks for assessable development and Requirements for accepted development (Excavation and Filling Code)

Performance Criterion	Acceptable / Probable Solution	Satisfactory for Approval	Statement of Reason	Additional	
		Condition	Timing		Comments for Memo
Contamination					
PO 1 Excavation or filling does not result in contamination of land or waters.	AO 1.1 Development that requires filling ensures that no contaminated material is used. AO 1.2 Development that requires excavation ensures that no contaminated material is disturbed or excavated.	Prior to commencement of use, undertake all civil works in general compliance with the approved plans ensuring: g) All fill material to be placed on the site is to comprise only natural earth and rock and is to be free of contaminants and noxious, hazardous, deleterious and organic materials. h) Filling does not exceed 0.3 metres above natural ground level at any point. i) Excavation or filling does not change existing ground levels by 1 metre or more of any part of the land or where any drainage paths are affected. j) Where earthworks result in a ground surface level at the boundary of an allotment which differs by more than 100 millimetres from the ground surface level at the corresponding location on an adjoining lot, a retaining structure is to be provided, either to retain the new work to prevent collapse onto adjoining land, or to retain the pre-existing earth material on adjoining land to prevent collapse. k) Retaining structures which are equal to or more than 1-metre-high are to be constructed in accordance with a design certified by a RPEQ. l) Provide RPEQ certification of compliance that the earthworks have been completed in accordance with the approved earthworks plan.	Prior to commencement of use	Standard condition to reinforce developer's requirements.	
Driveways					
PO 2 Excavation or filling does not	AO 2.1	Any fill, including fill batters and earth bunds/diversion channels, must be solely contained within the development site. Fill cannot	At all times	Standard condition to reinforce developer's requirements.	



×	
MOUNT IS	
CITY COUNCI	

Performance Criterion	Acceptable / Probable Solution	on Satisfactory for Approval		Statement of Reason	Additional
		Condition	Timing		Comments for Memo
prevent or create difficult access to the property	Driveways are not constructed with a slope of greater than 20 per cent or 1 in 5.	be placed on adjacent properties without providing Council with written permission from the respective property owner(s).			
	AO 2.2 Driveways are constructed and maintained in accordance with the requirements of Schedule 6: Engineering works and services planning scheme policy.				
Effect on adjoining land					
PO 3 Excavation or filling does not adversely impact on the privacy or visual amenity of the adjoining or surrounding land.	AO 3.1 Filling does not exceed 0.3 metres above natural ground level at any point.				As above
PO 4 Excavation or filling does not impact drainage paths.	AO 4.1 Excavation or filling does not change existing <i>ground levels</i> by 1 metre or more of any part of the land or where any drainage paths are affected.				As above
PO 5 Excavation or filling does not result in any instability, slopewash or any other effect of un-retained earth material on adjoining or surrounding land.	AO 5.1 Where earthworks result in a ground surface level at the boundary of an allotment which differs by more than 100 millimetres from the ground surface level at the corresponding location on an adjoining lot, a retaining structure is to be provided, either to retain the new work to prevent collapse onto adjoining land, or to retain the pre-existing earth material on adjoining land to prevent collapse.				As above
	AO 5.2 Retaining structures which are equal to or more than 1-metre-high are to be				



×
MOUNT IS
CITY COUNCI

Performance Criterion	Acceptable / Probable Solution	Satisfactory for Approval		Statement of Reason	Additional
		Condition	Timing		Comments for Memo
	constructed in accordance with a design certified by a RPEQ.				
Erosion and sedimentation					
PO 6 Excavation or filling does not result in increased erosion and sedimentation.	AO 6.1 Erosion and sedimentation controls are implemented in accordance with Schedule 6: Engineering works and services planning scheme policy.	While site/building works is occurring and until all exposed soil areas are permanently stabilised against erosion, minimise on-site erosion and the release of sediment or sediment laden stormwater from the site and works areas at all times in accordance with IECA Australasia Best Practice Erosion and Sediment Control Guidelines (November 2008) and to the satisfaction of Council.	As specified	Standard condition to reinforce developer's requirements.	
Flooding and drainage					
PO 7 Excavation or filling does not result in any increase in flooding or drainage problems.	AO 7.1 Development ensures that: (a) water does not pond on any land; and (b) the afflux caused by the works does not affect other land by way of a heightened water level during the 100-year Annual recurrence interval (ARI) flood event as identified in the Flood Hazard Overlay; and (c) there is no loss of floodplain storage below the 100-year Annual recurrence interval (ARI) flood level as identified in the Flood Hazard Overlay; and any runoff diverted by the works must discharged directly to a point of lawful discharge in such a way that the preexisting runoff patterns for surface water are not altered.				As above



×
MOUNT IS
CITY COUNCI

Performance Criterion Acceptable / Probable Solution Satisfactory		Satisfactory for Approval	sfactory for Approval		Additional
		Condition	Timing		Comments for Memo
As the excavation and filling of each section of the <i>site</i> is completed it is to be rehabilitated in a manner that results in optimal future land use and that avoids adverse impacts on ecological and hydrological processes.	AO 9.1 The rehabilitation is completed in compliance with an approved <i>site</i> plan AO 9.2 The final surface of the <i>site</i> is topsoiled, sloped, drained and vegetated or otherwise treated to minimise erosion, infiltration and to prevent ponding of stormwater. AO 9.3 Rehabilitation ensures that the <i>site</i> is stable and poses no threat to ground or surface water quality.	As the excavation and filling of each section of the <i>site</i> is completed it is to be rehabilitated ensuring: c) The final surface of the <i>site</i> is topsoiled, sloped, drained and vegetated or otherwise treated to minimise erosion, infiltration and to prevent ponding of stormwater. d) Rehabilitation ensures that the <i>site</i> is stable and poses no threat to ground or surface water quality.	Prior to commencement of use	Standard condition to reinforce developer's requirements.	
Structural stability					
PO 10 All earth structures formed both during and at the completion of the works must be structurally stable.	AO 10.1 Earthworks and retaining walls are designed and constructed by an RPEQ in accordance with Schedule 6: Engineering works and services planning scheme policy.				As above

9.4.4 Water Quality Code

9.4.4.1 Assessment benchmarks for assessable development and Requirements for accepted development (Water Quality Code)

As per previous codes.

9.4.6 Parking, Access and Loading Code

As per Industry and Infrastructure Activities Code





RAL

9.4.7 Reconfiguring a Lot Code

9.4.7.1 Assessment benchmarks for assessable development and Requirements for accepted development (Reconfiguring a Lot Code)

Performance Criterion	Acceptable / Probable Solution	Satisfactory for Approval		Statement of Reason	Additional
		Condition	Timing		Comments for Memo
Amenity and safety					
PO 2 Development provides safe and efficient access for vehicles.	AO 2.1 All new lots have legal road access.	Prior to commencement of use and endorsement of survey plans, dedicated access between the road carriageway and the property boundary (crossover) shall be provided to each allotment. Crossover shall be instated as per the following: 1. Any new crossovers/ driveways must comply with regulations and permits in relation to works on Council property and the developer shall obtain a 'Works on Council Property' approval. 2. Any driveways/crossovers must provide a minimum 1m clearance from any electricity poles. 3. Crossovers shall be installed at all proposed accesses to the site. All crossovers shall be designed and constructed in accordance with the IPWEAQ standard drawings for commercial driveways.	Prior to commencement of use and endorsement of survey plans	A condition has been provided to ensure the developer understands the requirements in relation to access to the newly configured allotments. The condition outlines a requirement for access to each allotment, design requirements and additional approvals required.	
Infrastructure & Services					
PO 14 Development provides for an adequate amount of water supply for firefighting purposes.	No acceptable outcome is prescribed.				As above
PO 16 Each lot is provided with appropriate development infrastructure and services commensurate with the nature	AO 16.1 Development ensures that: (a) a connection to the reticulated water supply infrastructure	Prior to endorsement of survey plans, an as-built services plan for stormwater, water and sewer infrastructure shall be provided to Council at the developer's expense.	Prior to endorsement of plans	Multiple standard conditions have been included to ensure the applicant is aware of their	



×	
MOUNT IS	
ditional	ı

Performance Criterion	Acceptable / Probable Solution	Satisfactory for Approval		Statement of Reason	Additional
		Condition	Timing		Comments for Memo
and location of the subdivision.	available or otherwise potable water from an on-site water storage is provided; and (b) a connection to the reticulated sewerage infrastructure network is provided or otherwise an on-site effluent treatment and disposal system is provided; and (c) a connection to the reticulated electricity infrastructure network is provided or a separate electricity generation capacity is provided; and where available, access to a high	At all times, installation and maintenance of underground services shall meet all standards set out in the 'City of Mount Isa Planning Scheme' Engineering Works and Services Policy, Australian Standards, Building Code of Australia and all relevant legislation.	At all times	requirements in relation to the provision of services.	
		At all times , public utilities are located and installed so that they do not interfere with public access by pedestrians or vehicles on public roads.	At all times		
		Prior to endorsement of survey plans, the developer shall provide separate water connections to each allotment in accordance with the Engineering Works and Services Planning Scheme Policy and at the owner/developer's expense. All house drainage and water services, that service the buildings, are to be contained within the boundaries of each separate allotment.	Prior to endorsement of survey plans		
		Prior to endorsement of survey plans, the developer is to demonstrate to Council's satisfaction, that electricity and telecommunications are available to serve all allotments or that an agreement exists between the applicant and the service provider. Any works or installation of infrastructure in relation to provision of these services shall be at the owner/developer's expense.	Prior to endorsement of survey plans		
Roads, Access, Access links	and Transport Network				
PO 17 All lots are required to address the <i>road</i> with a <i>road</i> frontage in accordance with the standards in Table 9.4.7.2 – Minimum lot dimension and size.	PO 20.1 No hatchet lots are created.	Prior to endorsement of survey plans the developer shall implement all new access driveways to the satisfaction of Council.	Prior to endorsement of survey plans	Standard condition to reinforce developer's requirements.	



×
MOUNT IS
CITY COUNC

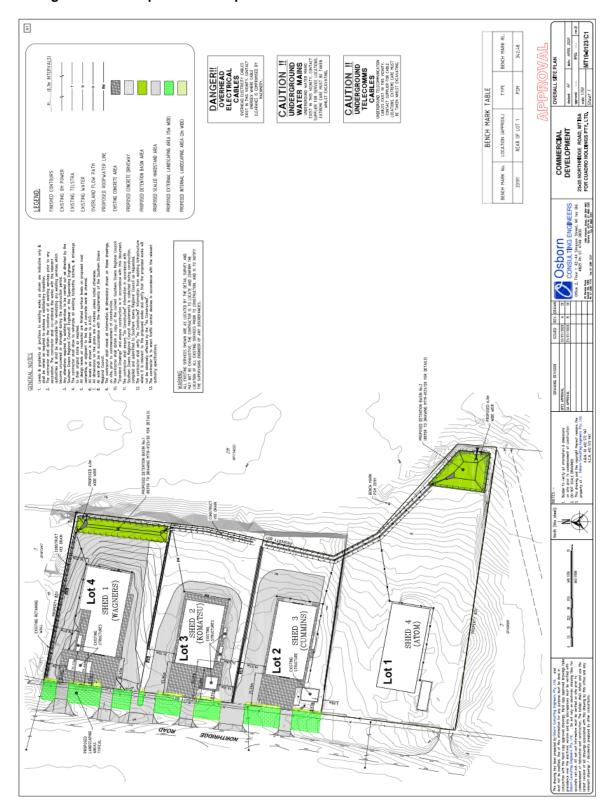
Performance Criterion	Acceptable / Probable Solution	Satisfactory for Approval		Statement of Reason	Additional
		Condition	Timing		Comments for Memo
PO 24 Development provides for the effective drainage of lots and roads in a manner that: (a) maintains pre-existing or natural flow regime; and (b) effectively manages stormwater quality and quantity; and (c) ensures no adverse impacts on receiving waters and the surrounding land.	PO 24.1 Roads and drainage are designed and constructed in accordance with Schedule 6: Engineering works and services planning scheme policy	Prior to endorsement of survey plans the developer shall implement all stormwater management works to the satisfaction of Council.	Prior to endorsement of survey plans	Standard condition to reinforce developer's requirements.	





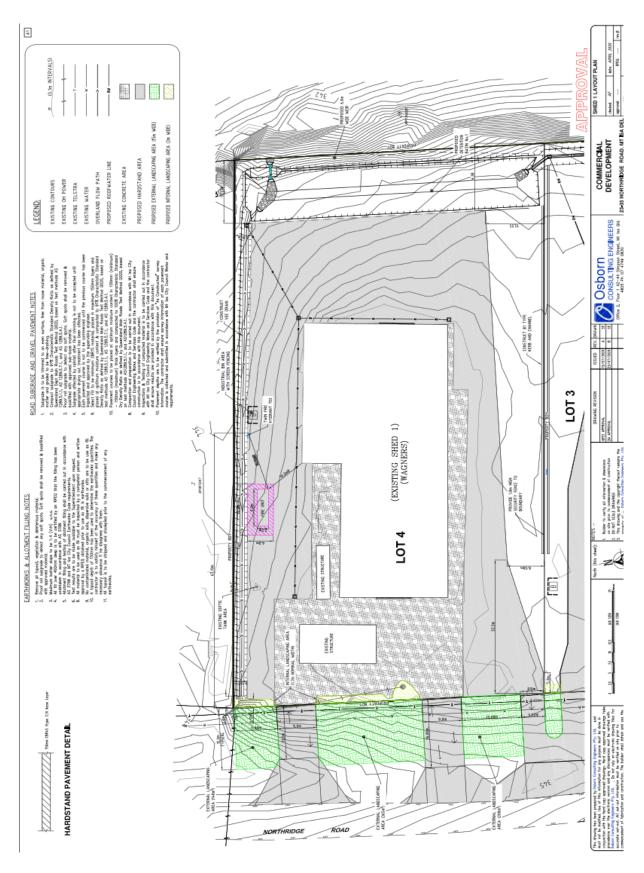
Plans for Consideration

Material Change of Use - Proposed Development



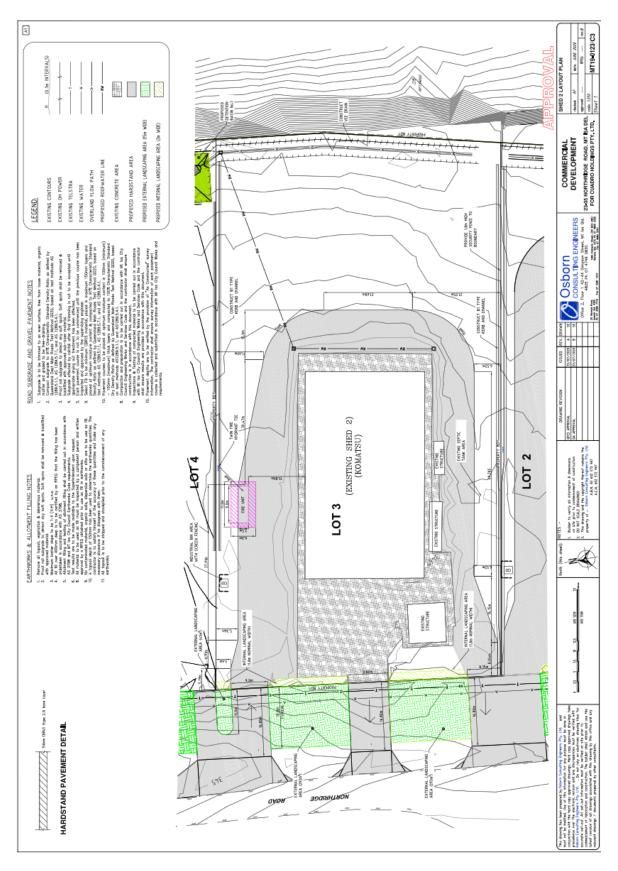






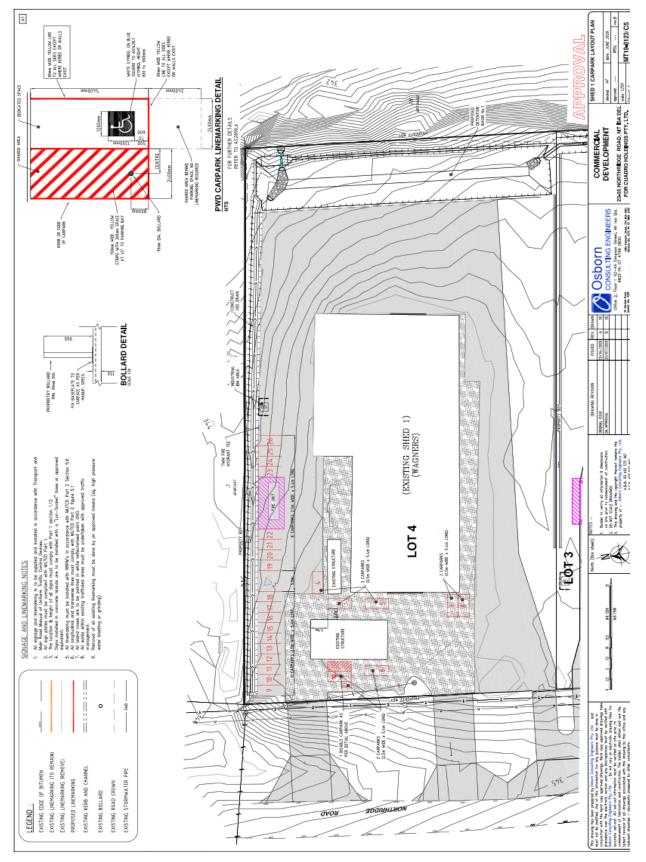






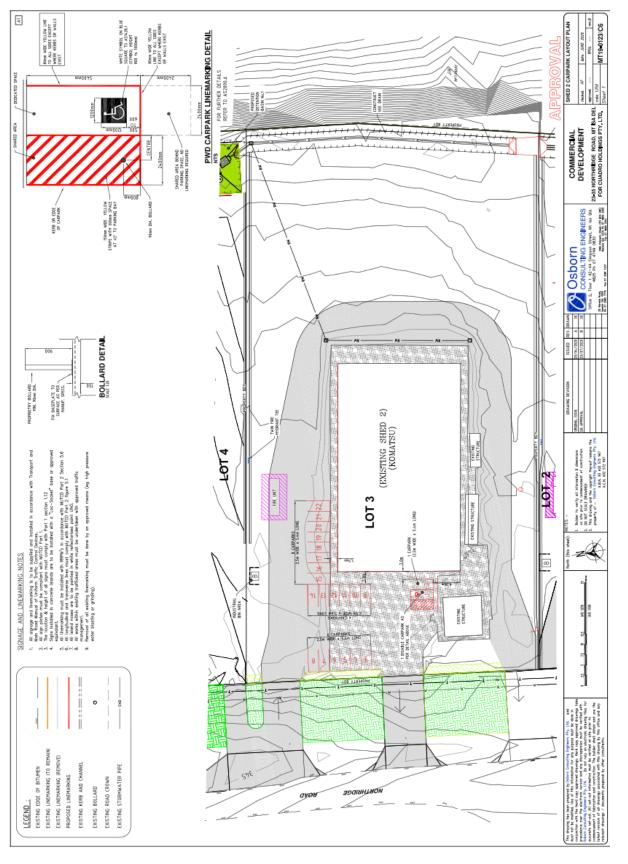






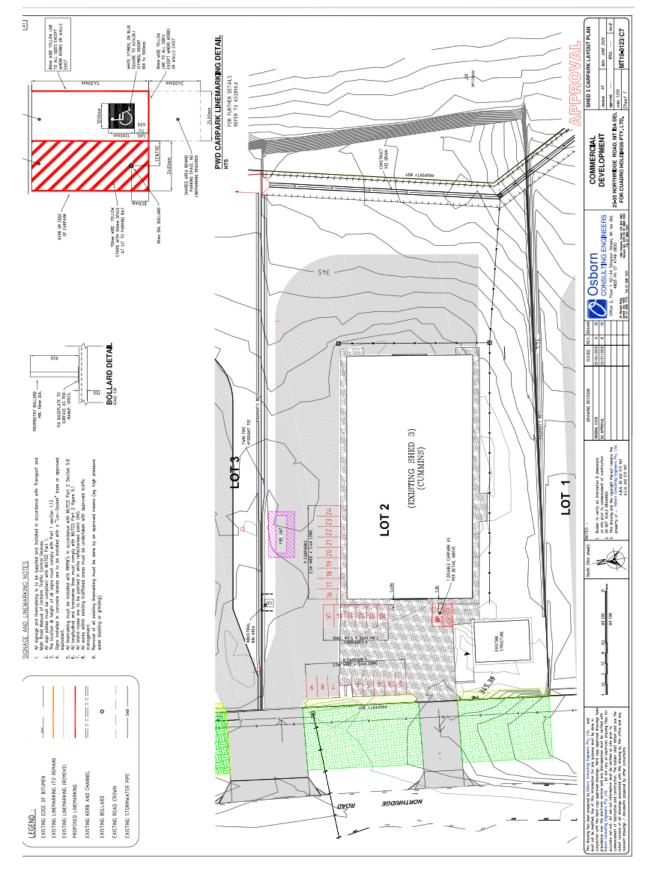














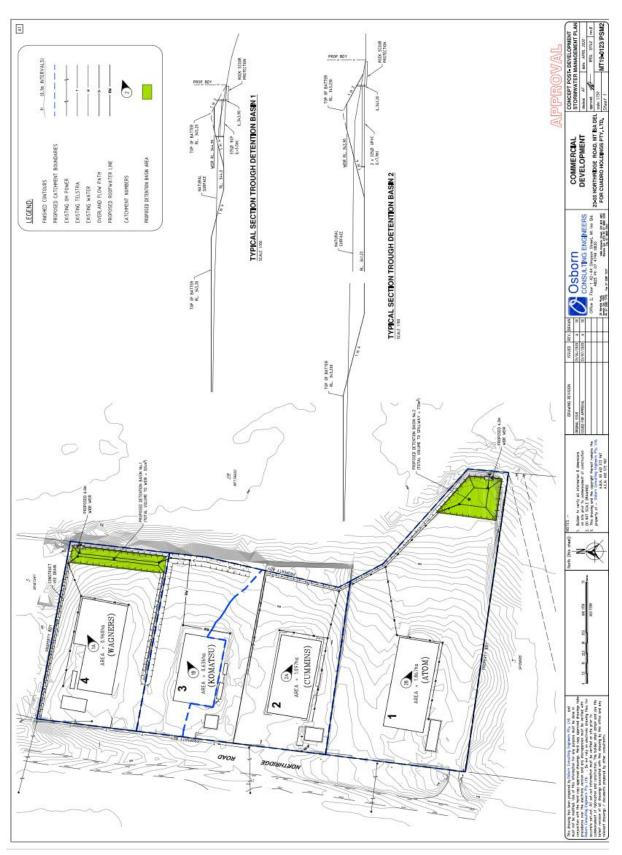








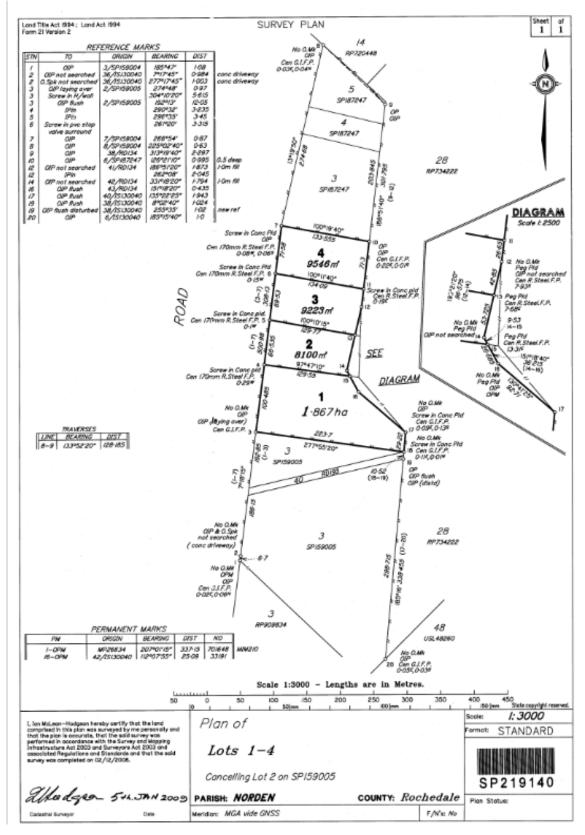
Stormwater Management







Proposed Subdivision







ITEM 7.3

TO The Mayor, Deputy Mayor and Councillors

OFFICER Land Use Coordinator

AGENDA 14.10.2020 Council Ordinary Meeting

FOLDER ID #120132

SUBJECT Application to Purchase Part of Unallocated State Land described as Area B on Lot 2 on

plan AP5118 (forms part of land commonly referred to as Imparja Hill, Mount Isa)

LOCATION Area of land directly behind Lot 6 on MPH4568

EXECUTIVE SUMMARY

Council has received a request from the Department of Natural Resources, Mines and Energy for views and/or comments for an application to purchase part of Unallocated State Land, described as Lot 2 on plan AP5118 (commonly referred to as Imparja Hill), area indicated as Area B in drawing CNS20/027 which adjoins the eastern boundary of Lot 6 on plan MPH4568, Mount Isa.

OFFICER'S RECOMMENDATION

<u>THAT</u> Council advise the Department of Natural Resources, Mines and Energy that Council offers NO OBJECTION to the application to purchase part of Lot 2 on plan AP5118 (shown as Area B in drawing CNS20/027) subject to the following conditions:

- Area B shall be amalgamated into land, described as Lot 6 on plan MPH4568, and not created as a standalone parcel; and
- Due to the existing topography, access to the rear of Lot 6 on plan MPH4568 is only achievable by traversing Unallocated State Land Lot 2 on plan AP5118 and should the State offer formal access to this area via Unallocated State Land Lot 2 on plan AP5118, Council would not agree to the creation of a dedicated/gazetted road; only access via an access easement; and
- 3. Building approval/s and final certification/s are to be obtained for all structures located in proposed Area B on drawing CNS20/027 or alternatively to be removed/demolished; and
- 4. All vehicles and debris not wholly contained within Area B in drawing CNS20/027 are to be removed from the Scenic Rim Overlay Area (as referenced in the City of Mount Isa Planning Scheme 2020); and
- 5. All costs associated with the above requirements are to be borne by the applicant or the State and at no cost to Council.

BUDGET AND RESOURCE IMPLICATIONS

Not applicable

BACKGROUND

The request to purchase part of Lot 2 on plan AP5118 has been triggered to correct encroachments from the adjoining property, land described as Lot 6 on plan MPH4568. These encroachments consist of a shed, covered structure, fence, and numerous vehicles.

Whilst the current area of use is approximately 1680m², the State has advised that they are offering the purchase of the area situated directly behind the applicant's lot, being an area of approximately 383m².

LINK TO CORPORATE PLAN

Not applicable


CONSULTATION (Internal and External)

- Engineering Services
- Compliance and Utilities Services
- Technical Services Works Depot
- Waste Management

- Water & Sewer
- Environmental Health
- Parks & Grounds
- Revenue

- Local Laws
- Finance
- Town Planning
- Building







LEGAL CONSIDERATIONS

Not applicable

POLICY IMPLICATIONS

Not applicable

RISK IMPLICATIONS

Not applicable

ATTACHMENTS

• Attachment 1: General & Site-Specific Information

REFERENCE DOCUMENT

• Correspondence from the Department of Natural Resources Mines & Energy Doc ID # 710476

Report Prepared by:

Land Use Coordinator

Development and Land Use

23.09.2020

Report Authorised by:

Interim Chief Executive Officer

Executive Services

07.10.2020





ATTACHMENT 1

General & Site-Specific Information





GENERAL & SITE-SPECIFIC INFORMATION

Report Summary

Council has received a request from the Department of Natural Resources, Mines and Energy for Council's views and/or comments for an application to purchase part of Unallocated State Land (USL), described as Lot 2 on plan AP5118 (commonly referred to as 'Imparja Hill') and which includes Areas A, B & C as indicated on the State provided drawing CNS20/027 (and as outlined in yellow in aerial imagery below). Whilst all areas A, B & C (approximately 1680m²) indicated in aerial imagery below are apparently encroachments by the owner of Lot 6 on plan MPH4568 (Lot 6), this application only refers to Area B as the State has advised they are only prepared to allow purchase of the area situated directly behind the applicant's lot, being an area of approximately 383m².

The proposed Area B adjoins the eastern boundary of Lot 6, Mount Isa (which is the applicant's property), and has been triggered to correct encroachments onto the USL from the adjoining Lot 6. These encroachments consist of a shed, covered structure, fence, and numerous vehicles.







The area this application refers to is the area outlined in red below, situated directly behind Lot 6.



Access to Area B

As Lot 6 is located on the western side of Imparja Hill, access to the rear of Lot 6 from the Landy Street frontage is unachievable due to the existing topography.

Currently the applicant informally accesses the rear of the property by traversing the USL (Imparja Hill) via a dirt track from Camooweal Street to the top of the Hill.

Should the applicant request rear access through the USL Lot 2, an application to the State will be required for consent to traverse the lot; this could be achieved by way of the creation of a formal easement.

However, as the State's proposal relating to Area B does not include the offer of formalising the continued access via USL Lot 2 (Imparja Hill), and as the USL lot is owned by the State (not Council), this is a matter between the State and the applicant.

Due to Area B not proposing to have a formal access, and therefore must be used in conjunction with the applicant's lot, the subject Area B cannot be permitted to be created as a stand-alone parcel. Consequently, once excised from the USL lot, the area must be amalgamated into Lot 6.





Encroachments

It appears that the owner of Lot 6 has significantly encroached by way of permanent structures/buildings, vehicles and fencing onto the adjoining USL Lot 2. As mentioned, Areas A & C do not form part of this application, and any and all improvements/vehicles owned by the applicant remaining on the balance portion of USL Lot 2 will be required to be removed at no cost to Council. Whilst Area B is proposed to be excised out of USL Lot 2, the balance portion sits within the Scenic Rim Overlay (the purpose of this overlay is to protect the pristine natural areas within the urban area), and therefore it is recommended that Council request the State to ensure the removal of all other encroachments within this vicinity.

Encroachments located on Area's A B & C appear to be:

- 1. Approx. 10m x 7m shed
- 2. Approx. 7m x 3m covered structure/container
- 3. Numerous vehicles
- 4. Fencing and gate
- 5. Various debris







Purchase Price

The purchase price will be determined by the State and is calculated at current market value of the unimproved land. Freeholding tenure will allow for the owner to utilise and/or develop the area in accordance with the provisions of the City of Mount Isa Planning Scheme 2020 (i.e. any proposed future use of the lot will be at the owner's discretion and Council approval where the Planning Scheme nominates the proposed use as requiring a development permit).

Rating

It is noted that whilst USL Lot 2 is a non-rateable parcel of land, should this application progress, upon Area B being excised and amalgamated, it will form part of the rateable area that is Lot 6.

Internal Assessment

This application was forwarded to the following Council Departments for their views and comments:

- Engineering Services
- Compliance and Utilities Services
- Technical Services Works Depot
- Waste Management

- Water & Sewer
- Environmental Health
- Parks & Grounds
- Revenue

- Local Laws
- Finance
- Town Planning
- Building

Other than the below, no other comments were received.

Water & Sewer Comments (provided by Council's Water/Sewer Project Officer/Plumbing Inspector)

The parcels described on lot 2 are not serviced with town water or connected to town sewer.

Town Planning Comments (provided by Council's Planning Officer)

Scenic Rim Overlay

As per the map over page, Area B on Lot 2 on plan AP5118 is affected by the Scenic Amenity Overlay and may be subject to further development approvals.

The *Scenic Rim Overlay encompasses the whole of Lot 2 on plan AP5118, with any proposed development being significantly restricted to the Scenic Rim Overlay requirements.

The intent of the scenic rim overlay is to provide for the preservation of natural areas in the vicinity of the urban area of Mount Isa. The rugged hills within the City of Mount Isa, which generally rise sharply from the surrounding plain, are largely unmarked by development, and in this condition, they provide a valuable scenic resource. The scenic rim overlay covers the hills close to the urban area of Mount Isa where the pressure for development can be expected to be greatest. The preservation of the scenic value of the hills in other parts of the local government area is intended to be affected by the rural planning area code. The intended character of the areas covered by this overlay is that they maintain their natural and pristine appearance. Any development which would degrade this appearance will be strongly discouraged in these areas.



^{*}Scenic Rim





Scenic Rim indicated in green

As the proposed Area B does not meet the minimum size for a created stand-alone lot as set out in the current planning scheme together with no formal access proposing to be created via Imparja Hill to the rear area, it is recommended Area B is excised from Lot 2 on plan AP5118 subject to being amalgamated into the adjoining Lot 6 on plan MPH4568, Mount Isa.

Zoning

As per the City of Mount Isa Planning Scheme 2020, Lot 2 on plan AP5118 (in which Area B is located) is zoned Open Space.

The use of a Dwelling House (which includes the shed outbuilding) on Lot B is nominated as Impact Assessable development. This outbuilding is generally not considered to be appropriate as it does not achieve the outcomes of the Open Space Zone Code.

Amalgamation

If Council were to offer no objection to the purchase, the owner would be required to amalgamate Area B with Lot 6 on plan MPH4568 due to the minimum block size and road frontage required for residential allotments as per the Reconfiguration of a Lot Code.

Access to the Rear of Site

There is no vehicular access to the rear of the allotment via Landy Street. It appears (from aerial photography) that all access to the rear of the allotment is obtained by traversing Lot 2 on plan AP5119 – entering the lot via Camooweal Street.







Whilst it is clear vehicle access cannot be obtained via Landy Street for Area B, how the applicant will continue to achieve access via Lot 2 on plan AP5118 is a matter between the State and the owner (given Lot 2 is USL and not a Council reserve).

Should the State agree to offer the applicant/owner a formal access arrangement through Lot 2 on plan AP5118, then all costs associated with creation of the easement (over the access road) and any ongoing maintenance will be at no cost to Council, as it would not be recommended that Council support the access to be created as a dedicated road.

Additionally, it should be noted that as per Acceptable Outcome P0 22.4 of the Reconfiguration of Lot Code, the Code does not permit new roads to pass through areas subject to the Scenic Rim Overlay. Therefore, the creation of a gazetted/dedicated road through Lot 2 on plan AP5119 would generally not be considered appropriate and would not be recommended for approval.

Planning Scheme Amendment

Where Council agrees to support this application, and once the amalgamation is complete, a proposed change of zoning and whether to excise the subject area from the Scenic Rim Overlay will be undertaken by Council's Town Planners as part of the next planning scheme amendment.

Building Comments (provided by Planning Officer)

Existing Structure (Shed)

Google Earth aerial imagery indicates the shed located on Lot B was constructed sometime between 12/06/2009 and 29/01/2013. A search of Council records during this time indicates the owner of Lot 6 did not obtain the required building approvals, nor has one been obtained to this date.





2009 2013

If Council offer no objection to the purchase of Area B, the owner will be required to obtain building approval and final certification for the shed. However, an Impact Assessable Development Application may be required to be approved first.

Supply of Services

As purchase will be conditional upon amalgamation, any additional services will be required to be supplied from Lot 6 on plan MPH4568.





The following are recommended conditions pertaining to planning and building matters:

- 1. Lot B on Lot 2 on plan AP5119 is required to be amalgamated with Lot 6 on plan MPH4568; and
- 2. Building approval and final certification is to be obtained for all structures located within area described as Area B on Lot 2 on plan AP5118 or alternatively, the structures are to be demolished; and
- 3. Council advise the State that access to the rear of Lot 6 on plan MPH4568 is only achievable by traversing USL Lot 2 on plan AP5118 and should the State offer access to Area B, Council would not agree to the creation of a dedicated road, only an access easement.

CONCLUSION

Council has received a request from the Department of Natural Resources and Mines and Energy for views and/or comments for the application to purchase a portion of Unallocated State Land described as part of Lot 2 on plan AP5118, Area B (shown in drawing CNS20/027) which adjoins the rear of Lot 6 on plan MPH4568, Mount Isa.

It is recommended that Council offer no objection to this application to purchase Area B subject to the lot being amalgamated into Lot 6 on plan MPH 4568 and that Council requests the State to advise the applicant that the subject Area B is located within the Scenic Rim Overlay which will impact the potential to develop the area.

Additionally, as the existing buildings located on Unallocated State Land Lot 2 on plan AP5118 do not have building approvals, the applicant is required to obtain all relevant permits and approvals for structures/buildings located within Area B and, any vehicles, structures and debris situated outside Area B is to be removed from Lot 2 on plan AP5118. This is to ensure the matter is not transferred onto Council.

Furthermore, Council advise the State that access to the rear of Lot 6 on plan MPH4568 is only achievable by traversing Unallocated State Land, Lot 2 on plan AP5118, and should the State offer continued access via Unallocated State Land Lot 2 on plan AP5118, Council will not agree to the creation of a dedicated road, only an access easement.

RECOMMENDATION

Please refer to the front page of this report for Officer's recommendation.





TO The Mayor, Deputy Mayor and Councillors

OFFICER Land Use Coordinator

AGENDA 07.10.2020 Council Ordinary Meeting

FOLDER ID # 117847

SUBJECT Application for Conversion to Freehold Lot 34 on Crown Plan M758146, Mount Isa **LOCATION**

EXECUTIVE SUMMARY

The Department of Natural Resources, Mines and Energy has requested Council's views or requirements in relation to an application for conversion to freehold tenure over the area described as Lot 34 on Crown Plan M758146. Mount Isa.

OFFICER'S RECOMMENDATION

THAT Council advise the Department of Natural Resources, Mines and Energy that Council SUPPORTS this application for conversion to Freehold tenure over the land described as Lot 34 on Crown Plan M758146, Mount Isa, with all costs associated with the Freehold conversion to be met by the applicant.

BUDGET AND RESOURCE IMPLICATIONS

Not applicable.

BACKGROUND

In the mid 1990's the State offered the landowners of Mount Isa the opportunity to convert their land from Miner's Homestead Perpetual Lease to Freehold Lease. The majority of landowners took up this offer, however, some opted not to convert to freehold but alternatively, lease the land in perpetuity by way of a Non-competitive Lease from the State.

The owners of currently hold a Non-Competitive Lease and would like to convert their lease to freehold tenure.

LINK TO CORPORATE PLAN

Not applicable.

CONSULTATION (Internal and External)

- **Engineering Services**
- Compliance and Utilities Services
- **Technical Services**

Please refer page 5 for comments

- Water and Sewer
- **Environmental Health**
- Waste Management
- Local Laws
- Finance
- Town Planning

LEGAL CONSIDERATIONS

Not applicable.

POLICY IMPLICATIONS

Not applicable.





RISK IMPLICATIONS

Not applicable.

ATTACHMENTS

• Attachment 1: General & Site-Specific Information

REFERENCE DOCUMENT

• Correspondence from the Department of Natural Resources Mines & Energy Doc ID # 105597

Report Prepared by:	Report Authorised by:
Land Use Coordinator	Interim Chief Executive Officer
Development and Land Use	Executive Services
14.09.2020	07.10.2020





ATTACHMENT 1

General & Site-Specific Information





GENERAL & SITE-SPECIFIC INFORMATION

Report Summary

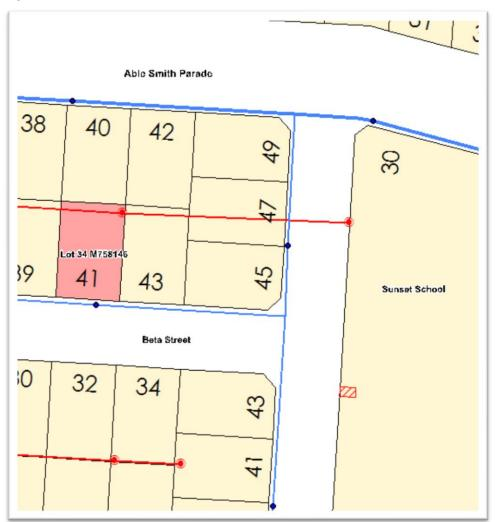
In the mid 1990's the State offered the landowners of Mount Isa the opportunity to convert their land from Miner's Homestead Perpetual Lease to Freehold Lease. The majority of landowners took up this offer, however, some opted not to convert to Freehold but alternatively, lease the land in perpetuity by way of a Non-competitive Lease from the State.

The owners currently hold a Non-Competitive Lease and have made application to the Department of Natural Resources, Mines and Energy to convert their lease to Freehold tenure. The State have now requested Council's views or requirements on this application for conversion.

Subject Land

The subject land, described as Lot 34 on Crown Plan M758146, is situated in the suburb of Sunset, Mount Isa, and has a total area of 0.0607 hectares. The lot is zoned Low-density residential.

Locality Map







Non-competitive Lease

A Non-Competitive Lease identifies the land as being leased to the lessees in perpetuity with the rent being determined at a percentage of the current land value; effectively meaning that the leaseholder never owns the land outright but rather leases from the State and pays the applicable determined rent per annum.

Freeholding Lease

A Freeholding Lease tenure can be granted to a person who holds a grazing Homestead Perpetual Lease, Special Lease or a Non-competitive Lease, and who elects to pay the purchase price for their lease to be converted to Freehold land.

Converting from Non-Competitive Lease to Freehold

The State provides the applicant with a letter of offer containing conditions to convert the subject land which include (where required) addressing Native Title, undertaking a survey plan and plan registration, and paying the prescribed purchase price in full within the required timeframes.

The purchase price of the lot is based on the current unimproved value of the land on the day the Minister receives the application and the State's administrative charges.

Internal Assessment

This application was forwarded to the following Council Departments for their views and comments:

- Engineering Services
- Compliance and Utilities Services
- Technical Services Works Depot
- Waste Management

- Water & Sewer
- Environmental Health
- Parks & Grounds
- Revenue

- Local Laws
- Finance
- Town Planning
- Building

Environmental Health section advised that they have no issues in regard to this application and, other than the below, no other comments were received.

Planning & Building Comments (provided by Planning Officer)

Town planning and building comments for application for Conversion to Freehold Lease over the land described as Lot 34 on plan M758146 are as follows:

Zoning

Under the recently adopted City of Mount Isa Planning Scheme 2020, Lot 34 on plan M758146 is zoned Low-density Residential and the use of a Dwelling House is nominated to be Accepted Development (subject to requirements).

Existing Use

Council records also indicate that the dwelling at Lot 34 on plan M758146 was constructed in 1968 with the use of the existing dwelling house being considered as an as-of-right use.

CONCLUSION

This application for conversion to Freehold will bring the property tenure into line with the majority of lots in the Mount Isa area. Given the applicant will be required to bear all costs associated with the conversion to Freehold, this application will have little impact on Council.

RECOMMENDATION

Officer's recommendation is on page 1 of this report.



SEPTEMBER 2020



ITEM 8.1



ENGINEERING SERVICES





1 PROJECTS

Main project focus has been on progressing through funded projects already commenced such as:

- Markham Valley Road medium beautification
- Transfield/Brett Avenue Shared Cycle Path Design
- Barkly Highway Shared Cycle Path Design
- Outback Self-guided itinerary walking trails for bird watchers and hikers
- Waste Management Facility Transfer Station, Tip Shop and Inspection Station

Public consultation has been completed for:

• Gallipoli Park Recreation Development

Planning & Design is currently in progress for:

- 2020 City Christmas Tree and decorations
- Pamela/Deighton/Isa Street Intersection Redevelopment
- Pamela/Trainor Street Intersection Redevelopment
- Family Fun Precinct Redevelopment Stage 2
- Smart Water Meters
- Materials Recovery Facility
- ArcGIS implementation

Contracts are close to being issued for the following projects:

· Outback at Isa Masterplan

2 FUNDING

- Technical Services are waiting on the variation request outcome for Works for Queensland (W4Q) to reallocate money to priority projects related to the cemetery and water reservoirs.
- Project nominations have been accepted under the Local Roads and Community Infrastructure Program (LRCI) to include CCTV Implementation Program and Camooweal Facilities Refurbishment/Upgrades.
- The Expression of Interest (EOI) to the new Walking Network Pilot Program offered by the Department of Transport & Main Roads (DTMR) has only just been notified of its success at end of month. Initiation meeting and agreement details to follow.
- Technical Services recently submitted a nomination for the 2021/22 Blackspot Program for Miles Street and Mary Street Intersection Redevelopment and is awaiting outcome.
- Procurement and planning underway for road related funded works, with majority of rural works commencing after the wet season where possible.

3 BUDGET

Please refer to 2.1 to 3.4 for the overall performance in the Engineering department. Please see also Corporate and Financial Services report.

4 TECHNICAL SERVICES

The Technical Services team have dealt with a number of staff leave absences this month, including administration staff, and Technical Services Coordinator. Current team members have also been assisting with the Engineering Works Department with their absent personnel, including a 6 month relocation contract of a Technical Services administration officer.

A number of Works on Council Property applications, predominately residential driveways, have come in and are will be processed for payment required prior to undertaking assessments.

The project officers are working efficiently through development of the Project Management Framework documentation. The Team have collectively been finalising the Integrated Project Management Plan in template form this month. Key documents already drafted or nearing review stage include:

- Cost Management:
 - o Procedure for Cost Management (developing budgets and controlling costs





- Cost control and estimating register
- Procurement checklists
- Quality Management:
 - Procedure for Quality Control and Quality Assurance
 - Quality Control Register
- Risk Management:
 - Procedure for Risk Management
 - o Risk Register
- Scope Management:
 - Procedure for scope development and scope control
 - Scope Definition Statement template
- Time Management:
 - o Procedure for time management
- Gateway Checklists and Approval Certificates
- Continuous Improvement guidelines and templates
- Professional Development guidelines and templates
- Project registers for Issues, Changes and Lessons Learned
- Post Implementation Review template

Development of Capital Works Program processes is ongoing in conjunction with Corporate & Financial Services.

5 RURAL AND URBAN – MOUNT ISA

Training has been provided for the Jet Patcher, with patches being filled around town in the truck. Sweeping has continued for the month both in the CBD and around the city streets with both machines back up and running.

Line marking has continued for the month of September with the crew still remarking streets around town.

General maintenance and replacement of signage that that have faded with time or have been vandalised has also continued for the month.

Waste Transfer Station signs targeted for clean-up.

6 RURAL AND URBAN - CAMOOWEAL

Camooweal operations have continued as normal during the month with general maintenance being carried out around the town with both the crew back at work. New gardens have been created in front of the town hall and some irrigation have been fixed.

7 CONCRETE BATCH PLANT

Concrete production for the month of September has remained steady with a total of 179.8m3 produced. Upcoming projects are beginning to commence so we expect to see an increase in production over the coming months.

8 WORKSHOP

This month the team have focused efforts on assisting the construction department with welding practices and improvements to equipment. In addition to routine servicing and general repairs, the workshop has implemented changes to the work environment to improve on safe environmental practices. Safety checks have also been conducted to ensure safe work practices, particularly with electrical equipment.





1.1 MOUNT ISA MEMORIAL CEMETERY

CURRENT STATUS 90% Completed

START DATE Sept 2019

EST.COMPLETION DATE: March 2021

FUNDING SOURCE: W4Q (Round 3)

BUDGET: \$600K

EXPENDITURE TO DATE: \$555,010

SCOPE: Reconstruct pavement to include

widening for additional parking.
Resurface using two coat seal.
Construct islands to separate and organise traffic flow.
Upgrade planter beds at entrance.

Upgrade hard stand area for monument.

PROGRESS UPDATE: Internal earthworks are 85%

complete. The extra retaining blocks have arrived and will be completed mid-October.





1.2 TRANSFIELD / BRETT AVENUE PCNP SHARED PATH DESIGN & CONSTRUCTION

CURRENT STATUS:	Design – 60% Completed
START DATE:	Feb 2020
EST.COMPLETION DATE:	Oct 2020
FUNDING SOURCE:	Cycle Network LG Grants \$70,000 Council \$70,000
BUDGET:	\$140,000
EXPENDITURE TO DATE:	\$21,372
SCOPE:	This project will deliver design and construction over 390 metres of 2.5-metres-wide shared path along the western side of Transfield Avenue and

construction over 390 metres of 2.5-metres-wide shared path along the western side of Transfield Avenue and the Southern side of Brett Avenue. Council will continue the design only of Wright Road, which terminates at the intersection of Suter Road for future staged construction.

PROGRESS UPDATE: Wright Road design completed.

Following feedback from TMR, Council has received quote from designer for amended design for Transfield and Brett Avenues. Preliminary drawings scheduled for submission Oct 2020.









BARKLY HIGHWAY - PCNP SHARED PATH DESIGN 1.3

CURRENT STATUS: Design - 7% Completed Feb 2020 **START DATE: EST.COMPLETION DATE:** June 2020 **FUNDING SOURCE:** Cycle Network LG Grants \$30,000 Council \$30,000 **BUDGET:** \$60,000 **EXPENDITURE TO DATE:** \$35,000 SCOPE: This project will deliver the detailed design of 3.2km of 2.5-3m wide shared path along the Barkly Highway from the Isa Street/Fourth Avenue intersection to Milne Bay Road. Markham Valley Road will be

used as an alternative to the Barkly Highway where possible. PROGRESS UPDATE: Site visit planned with TMR and

Designer to clarify TMR

requirements was cancelled due to

Covid-19 restrictions. Subsequently, consultant is

preparing high level desktop options with the aim of selecting a preferred

option for consideration by TMR.

					10			-(N)=
								I
								- 1
								- 1
								- 1
								1
					展教			
	reminut to	NS PROJECT CO.		n (transcore)				1
olet III	Entire .	Northing	Broken (AHD der)	Description	1			-
203754	2517,420	7010,603	344.03	Hass Hasse	No.			- 4
43062	2223.903 2363,106	9090-217 7145-161	345.09	BRASS PLANUE	13.			, -la
18883	2767,106 2193,109	7145,161 8188,801	345,35 350,00	HASS PLACE				ź 7
81	2413.317	7095,324	345.13	BOLT IN COBIC				Metres.
W01 W02	2268,569 2270,466	7222,974 7287,840	346,58 345,76	BOLT IN COMO	15-			
W03	2287,831	7345,145	345,27	BOLT IN CONC.	11			a-
W04	2281,599	7466,187	344,05	BOLT IN CONC.	11.			8-8
W05 W06	2277.384 2260,476	7514,995 7648,937	345,13 345,06	BOLT IN COMO	18			
WOS WOT	2240,476	7648,937	345,19	BOLT BY CONC.	17			47.
WOS	2279,546	7777,622	346,36	BOLT BY CONC				3
W09	2238.132	7716.545	346.51	BOLT BY CONC	18-			2-1
W10 W11	2218,350 2207,913	7907,514 7960,922	548.22 548.28	BOLT IN CONC.	8			1 2
W12	2195,820	8065,401	546,79	BOLT IN CONC.	1			00001:1
W15	2192,952	8102.245	348,74	BOLT IN CONC				94
W14 W15	2192,682	8218.205	350.44 546.65	BOLT IN CONC.	15			374
W16	2210,913	8540.202	347.65	DOLT IN COMO	l li			8-1
W17 W18	2185,571 2205,829	8690,038	349,10	FOLT IN CONC.	2			3 1
W18 W19	2205.829	9044,314	349,31	BOLT IN COMO	- 1			~ H8
W20	2200,968	9188,253	347,19	BOLT IN CONC.	-41			
W21 W22	2181,579	9368,389	341,37	199.0	- 1			19
W23	2176,370	9782,256	348.23	1996	-14			-
W24	2174,566	9957,010	348,03	19.00	18			1
W25 W26	2169.418	10095,432	346.88 347,00	BOLT IN CONC	-11			32
W20 W27	2212,422	9923,589	347,00	BOLT IN CONC.	-11			
W28	2216,067	9790,086	348.11	BOLT BY CONC				
W29 W30	2208.462 2210.836	9656,752	348.40	BOLT BY CONC.	-W-			
W30	2221,514	9344,690	348.01	BOLT IN CONC	IA.			
			we been plott	sible by field survey. led from relevant	1			
relevan	at authority sho	ion, excavation uld be contacte vices and detail	d for possible	on on this site the location of further fall services.				
		Contour interv	al 0.25m			-		
	All Bounds	ries are derived	from DCDE	dataset.				
				LEVEL BATAN	AND	CLIENT	МС	
	14	H. LODEWY	T.	HEF. HAV.	179252		TO 1880 DET	W. OTTOTTON
	100	NSULTING	STIEVEVO		MDA 454		TE AND DETA	
	71	OUNT ISA	S SHOW IN	DATE SURVEYED		1	BARKLY HIGH	
		SECOND AVENUE			ALAND AS	TOA COM	between EET and MD	
		-07 47434155 F	AX-07 474347	10	AND THE REAL PROPERTY.	ISA STI	mer sin an	man nai an
		all, survey@lodes	A common and	SCALE	1;10000 (AE)	PASS E D	DATE	20-012-01-

MARKHAM VALLEY MEDIAN BEAUTIFICATION 1.4

CURRENT STATUS: Construction - 40% **START DATE:** Sept 2019 **EST.COMPLETION DATE:** Dec 2020 **FUNDING SOURCE:** W4Q **BUDGET:** \$240,000 **EXPENDITURE TO DATE:** \$68,655 SCOPE: Frequent pedestrian resting areas constructed and landscaped along a

proposed shared path beginning at the intersection of Markham Valley Road and Owen Stanley Road and continuing north along the left side of Markham Valley Road terminating at Milne Bay Road.

PROGRESS UPDATE: Concrete pads and footpath portions completed. Water connection to

concrete pads by Council

progressing. Quotes received for 1) refurbishment and placement of historical mining plant; and 2)

concrete kerbing on Barkly Highway. Currently reviewing alternative options due to safety and budget

issues.









1.5 GALLIPOLI PARK PUMP TRACK & MULTI-USE COURT

CURRENT STATUS: Planning
START DATE: Dec 2019

EST.COMPLETION DATE: Sept 2021

FUNDING SOURCE: Active Community Infrastructure Round 1

BUDGET: \$895,000

EXPENDITURE TO DATE: \$0

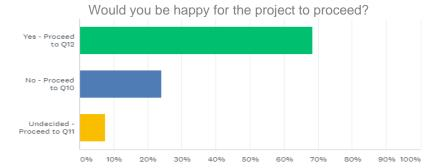
SCOPE: Construct a custom asphalt pump track, full sized multi-use court (e.g. basketball,

soccer, futsal, handball, tennis, volleyball and badminton), an exercise equipment zone, shade shelters and other associated park furniture for free community use at

Gallipoli Park Mount Isa.

PROGRESS UPDATE: The online community consultation survey commenced on 24 August 2020 and

concluded on Sunday 6 September 2020. Of the 291 responses, 68.38% Happy with project to proceed, 24.05% Not happy with project to proceed and 7.56% Undecided if project should proceed. The project team are now seeking Council direction to proceed with the requirements stage and is hosting a workshop in October to seek.



1.6 PAMELA/DEIGHTON/ISA STREET BLACKSPOT

CURRENT STATUS: Planning

START DATE: July 2019

EST.COMPLETION DATE: June 2021

FUNDING SOURCE: Black Spot Program 2020-21

BUDGET: \$250,000

EXPENDITURE TO DATE: \$0

SCOPE: Installation of a dumbbell type

roundabout installation (two roundabouts side-by-side). The proposed installation will keep a fully functioning single lane around the entirety of each roundabout with a future option of closing the median between each apron should

the need arise in the future.

PROGRESS UPDATE: RFQ package for detailed design

has been released and closes on

Friday 9 October.









1.7 PAMELA/TRAINOR STREET BLACKSPOT

CURRENT STATUS: Planning

START DATE: July 2019

FUNDING SOURCE: Black Spot Program 2020-21

June 2021

BUDGET: \$100,000

EXPENDITURE TO DATE: \$0

EST.COMPLETION DATE:

SCOPE: Installation of roundabout

PROGRESS UPDATE: RFQ package for detailed design

has been released and closes on

Friday 9 October.





1.8 SMART WATER METER

CURRENT STATUS: Planning

START DATE: Sept 2019
EST.COMPLETION DATE: Dec 2021

FUNDING SOURCE: Local Government Grants and Subsidies Program - \$1,766,720.95

MICC - \$1,179,573.96

BUDGET: \$2,946,294.91

EXPENDITURE TO DATE: Nil

SCOPE: Installation of automatic meter reading devices to all water service connections within

Mount Isa and creation of District Metered Areas (DMA's) to reduce operating costs,

non-revenue water and greater accuracy for the end user.

PROGRESS UPDATE: An extension to the funding deadline has been granted. Project deadline is now 31

December 2021.

Collaboration with Toowoomba Regional Council has resulted in permission to utilise their Function Specification and Tender Documents as a basis for Mount Isa's

documents.

An RFQ has been issued for a Consultant to review all work done to date, make a recommendation on the best implementation method and incorporate this information

into Toowoomba's existing functional specification and tender documents.





1.9 CHRISTMAS IN THE CITY

CURRENT STATUS: Planning

START DATE: August 2020

EST.COMPLETION DATE: 30 October 2020

FUNDING SOURCE: Council

BUDGET: To be finalised

EXPENDITURE TO DATE: \$0

SCOPE: To set up and decorate the Council Christmas tree and decorate the Council Admin

Building, Civic Centre and the Camooweal Hall with lights and Christmas décor.

Operational works are set to commence early September to be up in time for

Christmas carols on November 13/14.

PROGRESS UPDATE: Currently preparing a briefing note for the EMT to show resources required. A

schedule has been completed to show the time frame for this project. Quotations being arrangement from prequalified contractors. Handover required due to change of responsible project officer. It is advised that no decorations will be hung from the

Civic Centre due to renovations this year.

1.10 SELF-GUIDED BIRD WATCHING

CURRENT STATUS: Planning

START DATE: August 2020

EST.COMPLETION DATE: November 2020

FUNDING SOURCE: Maturing the tourism infrastructure pipeline in North West Queensland

BUDGET: \$75,000

EXPENDITURE TO DATE: \$0

SCOPE: Develop self-guided drive and walking trails for visitors and bird watchers which will

support eco-tourism initiatives and enhance the type of tourism activities on offer in Mount Isa. Scope of Works covers the design and implementation of the requested

signage, visitor resources and road markers to identify sites.

PROGRESS UPDATE: Negotiations have been occurring with external stakeholders with regards to a

proposed Horse Agistment Paddocks Wetland. Just prior to end of Month, Council's contractor submitted their draft of the bird watching strategy, including an analysis of the sites visited with recommendations. This has yet to be reviewed and will be

actioned within the coming weeks with more detailed update to follow.







1.11 ARCGIS IMPLEMENTATION

CURRENT STATUS:	Workshop Outputs Under Review
START DATE:	Dec 2019
EST.COMPLETION DATE:	Dec 2020
FUNDING SOURCE:	Council
BUDGET:	\$120,000
EXPENDITURE TO DATE:	\$99,425.99 (including software licence costs)
SCOPE:	Replacement of Council's mapping system for the release of public maps and ensure the capability for

organisation.

PROGRESS UPDATE:

Various stakeholder workshops were scheduled out across Council sections with Esri consultants via video conferencing due to COVID restrictions.

mobile viewing applications and data collection across the whole

Outputs from the Workshops have been put together into a "straw man diagram" for discussions with Project Manager and Executive Management Team regarding the priority areas as identified and compiled by Esri.

A lack of documented structure of the ArcGIS software ownership in regards to server maintenance (IT) and responsibilities for system configuration (Technical Services) has been identified.

ArcGIS Online is being used for the Smart Water Meter Dashboard.





High-level Implementation Road Map - Core Themes

- · Strategy & Governance
- Information
- Technology
- Programs (People & Capability)
- · Communications and Outreach







1.12 MATERIALS RECOVERY FACILITY (MRF)

CURRENT STATUS: Planning

START DATE:

June 2020 – Planning
May 2021 - Construction

EST.COMPLETION DATE: Nov 2022

FUNDING SOURCE: Building Better Regions: - \$6,060,131

BUDGET: Planning; - \$150,000

Design and Construct: \$8,801,508

EXPENDITURE TO DATE: Nil

SCOPE: Design, Construction and Project Management of a purpose built building to hold a

Material Recovery Facility (MRF), the installation of Material Recovery Equipment as well as construction of laydown areas for recycling residential resource waste

and covered storage of products.

PROGRESS UPDATE: Undertaking planning activities:

• Consultant is progressing with work to determine MRF operations best practice including a review of current waste data and composition.

• Consultation has begun with other Councils in the region regarding the possibility of them supplying material to the MRF.

• End market uses are being contacted for potential use/selling of products produced by the MRF.

• Storage Shed Tender documents have been completed. Tender to be issued in early October.

Negotiation of funding agreement has been ongoing. Deed is expected to be issued very shortly.







FAMILY FUN PRECINCT REDEVELOPMENT - STAGE 2 1.13

CURRENT STATUS: Planning

START DATE: Construction - Sept 2020

EST.COMPLETION DATE: Dec 2022

FUNDING SOURCE: Building Our Regions \$3,756,500, MICC \$1,355,000

BUDGET: \$5,111,500

EXPENDITURE TO DATE: \$16,050

SCOPE:

Installation of new strategically placed shade structures throughout

Security upgrades including fit-for-purpose fencing and lighting

Re-surfacing and irrigation upgrades in high use areas

Replacement and installation of new play equipment, free exercise equipment and high impact park furniture throughout

PROGRESS UPDATE:

Funding deed has been signed and returned, waiting for final issue. Initial Funding milestone paid upfront. RFQs for Lifeguard Fit Out and Skate Bowl Replacement have been released, closing on Friday 9 October. RFQ for fencing installation has been finalised and ready for issuing.







1.14 OUTBACK AT ISA MASTERPLAN

CURRENT STATUS: Planning

START DATE: August 2020

EST.COMPLETION DATE: November 2020

FUNDING SOURCE: Maturing the tourism infrastructure pipeline in North West Queensland

BUDGET: \$75,000

EXPENDITURE TO DATE: \$0

SCOPE: Develop a Master Plan for Mount Isa's Outback at Isa facility, to support a

sustainable future and enhance the economic viability and vibrancy. The report aims to effectively capitalise on opportunities to improve the visual and aesthetic qualities,

amenity and attractiveness of the centre.

PROGRESS UPDATE: A lengthy evaluation of 23 RFQ submissions was conducted using a staged

elimination process with the final shortlisted submissions undergoing a thorough scored evaluation process. Additional stakeholder engagement process was undertaken to ensure the selected submission was fit for purpose. Council resolution for award was passed on 23rd September. Budget risks have been identified which

need to be resolved before issuing the contract.

1.15 TIP SHOP & WASTE TRANSFER STATION

CURRENT STATUS: Detailed Design

START DATE: April 2020 EST.COMPLETION DATE: June 2021

FUNDING SOURCE: Works 4 Qld Rd 3 - \$695,076.03

MICC - \$70,000

BUDGET: Construction: \$695,076.03

Detailed Design: \$70,000

EXPENDITURE TO DATE: Nil

SCOPE: Design and construction of new Waste Transfer Station (WTS) and conversion of

existing WTS and tunnel into a tip shop.

PROGRESS UPDATE: Currently undergoing detailed design for the new WTS. Safety in Design workshop

along with a 75% design review has been undertaken.

Geotechnical investigation for new WTS site has taken place and report has been

received.







2.1 FUNDING APPLICATIONS AWAITING DECISION

Fund Name	Government Department	Application Scope		Fund Contribution	Council Contribution
Blackspot 2021/22	Department of Transport and Main Roads	Intersection redevelopment involving new centre-median site preparation and construction. Extension of both carriageways existing centre-refuges to clearly align traffic flow and facilitate one-lane access. Installation of a channelized left turn from West onto Mary Street to facilitate the removal of the second traffic lane entering the intersection. Installation of new Stop and Give Way signage at all entrances to intersection, located on adjacent medians. Installation of appropriate warning signs to inform of changed conditions at/within intersection. Directional line marking in all roadway areas affected by proposed changes.		255,500	_
Principal Cycle Network Program (PCNP)	Department of Transport and Main Roads	<u>Thomson Road Construction Stage 2</u> Construction of a min 2.5m wide shared off-road cycle path along the Southern side of approximate total length being 670m.	Thomson Road referred to as stage 2 works, with the	105,000	105,000
Principal Cycle Network Program (PCNP)	Department of Transport and Main Roads	Twenty Third Avenue Construction construction of a min 2.5m wide shared off-road cycle path along one side of Twenty Th	nird Avenue, with the approximate total length being 600m.	100,000	100,000
			Total	460,500	205,000

2.2 FUNDING AWARDED THIS MONTH

Fund Name	Government Department	Funding Round/Period	Projects	Total Project Budget	Fund Contribution	Council Contribution
Walking Network Pilot Program	Department of Transport and Main Roads	2020-2021	 If successful, the program will encompass the following: engage relevant stakeholders develop a walking network plan for the nominated precinct (up to 2km radius around a nominated activity centre) develop a works program (including options, high level cost estimates and priorities) support preparation of required materials for Council approval prepare evaluation plans to assess the impact of projects once complete *Initiation meeting and agreement to follow 	150,000	150,000 Free consultancy services	-
		·	Total	150,000	150,000	-

2.3 FUNDING UNSUCCESSFUL THIS MONTH

Nil



MOUNT ISA

2.4 END OF MONTH STATUS OF ACTIVE FUNDING

Fund Name	Government Department	Funding Round/Period	Projects	Total Project Budget	Fund Contribution	Council Contribution
Active Community Infrastructure	Department of Housing and Public Works/ Sport and Recreation	Round 1	Gallipoli Park Activate Play Space	895,000	895,000	-
Betterment Program – Flood Damage MICC.0004.1819	Queensland Reconstruction Authority	2019-2021	Floodway Construction – Lake Julius	516,159	492,159	24,000
Bridgestone Mining Solutions community involvement program	Bridgestone Mining Solutions Australia Pty Ltd (Private Non- Government)	2019-2020	The construction of 2 x shade shelters and park table seating at both Sunset Oval and Captain James Cook Oval.	34,792	34,792	-
Building Better Regions	Department of Infrastructure, Transport, Cities and Regional Development	Round 4	Recycling Initiative – Materials Recovery Facility *Funding Agreement negotiation completed. Waiting for Deed documents to be issued.	8,180,485	6,060,131	2,120,354
Building Our Regions	Department of State Development, Manufacturing, Infrastructure and Planning	Round 5	Stage 2 of the Mount Isa Family Fun Precinct Redevelopment	4,915,000	3,715,000	1,200,000
Local Government Grants and Subsidies (LGSSP)	Department of Local Government Racing and Multicultural Affairs	2019-21	Non-Revenue Water Smart Metering Initiative	2,943,958	1,766,720	1,177,238
Local Roads and Community Infrastructure Program (LRCI)	Department of Infrastructure, Transport Regional Development & Communications		CCTV Implementation Program Camooweal Hall Floor Refurbishment Camooweal Facilities Refurbishment/Upgrades	1,009,519	1,009,519	-
North West Minerals Province	Department of Innovation and	2019-2020	Development of a Master plan of Outback at Isa facility	75,000	75,000	-
Economic Transition Strategy	Tourism Industry Development		Development of tourism self-guided itinerary to include bird watching	75,000	75,000	-
Principal Cycle Network Program (PCNP)	Department of Transport and Main Roads	Round 1, 2018-19	Thomson Road (Construction)	199,900	99,950	99,950
Principal Cycle Network Program (PCNP)	Department of Transport and Main Roads	2019-2020	Barkly Highway Shared Cycle Path Design	60,000	30,000	30,000
Principal Cycle Network Program (PCNP)	Department of Transport and Main Roads	2019-2020	Transfield Ave to Wright Rd (Shared off Road Cycle Path) Stage 1	140,000	70,000	70,000
Queensland Black Spot Program	Department of Transport and Main Roads	2020-2021	Isa / Pamela / Deighton Street Intersection Redevelopment	400,000	250,000	150,000
Queensland Black Spot Program	Department of Transport and Main Roads	2020-2021	Pamela Street and Trainor Street Intersection Redevelopment	100,000	100,000	-
Reconstruction of Essential Public Asset – Flood Damage MICC.12.18	Queensland Reconstruction Authority	2018-2020	Regional Road Reconstruction – All Roads	4,848,631	4,757,900	90,713
Reconstruction of Essential Public Asset – Flood Damage MICC.0005.1819	Queensland Reconstruction Authority	2019-2021	Regional Road Reconstruction – Mt Oxide, Gunpowder, Urandangi	3,135,124	3,052,499	82,625
Roads & Transport Alliance TIDS	Department of Transport and Main Roads via NWQRRTG	2019-2020	Funding for various rural roads related projects	930,000	465,000	465,000
Roads to Recovery (R2R)	Department of Infrastructure, Regional Development and Cities	2019-2024	Funding for various City Streets/ Rural Roads related projects	5,047,594	5,047,594	-
Works for Queensland Program	Department of Local Government,	Round 3, 2019-21	Medians, Parks & Open Spaces Upgrades – Landscaping and civil maintenance and upgrades	900,000	900,000	-
(W4Q)	Racing and Multicultural Affairs		Cemetery Upgrades Stage 2 – Construct access and service roads. Installation of irrigation system, landscaping and security fencing	600,000	600,000	-
			Tip Sales Shop	695,076	695,076	-
			Tanker Waste Receiving Facility – Construct a new facility at the Mount Isa Wastewater Treatment Plant to receive and analyse tanker waste	350,000	350,000	-
			Environmental Evaluation of Landfill Site – Establish data required for groundwater monitoring. Construct ground water testing bores	250,000	250,000	-





Fund Name	Government Department	Funding Round/Period	Projects	Total Project Budget	Fund Contribution	Council Contribution
Works for Queensland Program (W4Q) COVID Department of Local Government Racing and Multicultural Affairs	Department of Local Government	2020-2021	Water main replacement program	500,000	500,000	-
	Racing and Multicultural Affairs		Sewer main replacement program	850,000	730,000	120,000
			Valve Replacement Program	350,000	350,000	-
			Upgrades to Water Reservoirs	990,000	990,000	-
		'	Total	\$38,991,238	\$33,361,340	\$5,629,880

2.4 COMPLETED FUNDING

Fund Name	Government Department	Funding Round/Period	Projects	Total Project Expenditure	Total Project Budget	Fund Contribution	Council Contribution
Bridges Renewal Program	Department of Infrastructure and Regional Development	Round 3, 2018-20	Isa Street Bridge Replacement *Project scope increased to include the roundabout intersection	7,687,202	5,739,000	3,504,500	4,182,702 (Includes \$635,000 other State Funding)
Building Better Regions Fund (BBRF) – Infrastructure Projects Stream	Department of Industry, Innovation and Science	Round 3, 2019-20	Captain Cook and Sunset Oval Floodlighting Installation	589,985.45	589,859	442,394	147,465
Maturing the Infrastructure	Department of State Development,	Round 2, 2018-20	GIS Datasets	117,610.25	130,000	130,000	-
Pipeline Program (MIPP)	Manufacturing, Infrastructure and Planning		Mount Isa Transport and Logistics Centre – Feasibility study	344,116	345,454.55	344,116	-
North West Minerals Province Economic Transition Strategy	Department of Innovation and Tourism Industry Development	2019-2020	Development of a virtual reality experience as part of the Riversleigh Fossil Centre – Big Bird (Dromornithid) LED wall with interactivity	152,177.22	150,000	150,000	
Outback Tourism Infrastructure Fund	Department of Innovation, Tourism Industry Development and the Commonwealth Games	Round 1	Riversleigh Fossil Centre Revitalisation	2,045,837.88	2,101,213	1,230,000	815,837.88
Principal Cycle Network Program (PCNP)	Department of Transport and Main Roads	Round 1, 2018-19	Thomson Road (Design Only)	21,812	40,000	10,906	10,906
Principal Cycle Network Program (PCNP)	Department of Transport and Main Roads	Round 2, 2018-19	Twenty-third and Fourth Avenue (Design only)	38,222.79	45,000	19,111.40	19,111.40
Queensland Black Spot Program	Department of Transport and Main Roads	2018-2019	Camooweal Street/ Mary Street Intersection Upgrade	549,957.26	351,000	305,000	244,957.26
			Tota	\$11,546,921	\$9,491,527	\$6,136,027	\$5,420,980





Report date: 30/09/2020 33.4% of year elapsed

3.1 TECHNICAL SERVICES

Cost Centre			Annual		YTD				This Month				
No.	Description		Budget	Budget Depleted	Budget	Actual Expense	Variance	Status	Budget	Actual Expense	Variance	Status	Comment
5100-2110	Technical Services		\$ 1,555,000.00	13%	\$ 400,465.75	\$ 205,980.00	\$ 194,485.75	Under Budget	\$ 161,890.41	\$ 80,666.00	\$ 81,224.41	Under Budget	
		Total	\$1,555,000.00	13%	\$ 400,465.75	\$ 205,980.00	\$ 194,485.75	Under Budget	\$ 161,890.41	\$ 80,666.00	\$ 81,224.41	Under Budget	

3.2 RURAL & URBAN – MOUNT ISA OPERATIONS

Cost Centre	t Centre		Annual		This Month								
No.	Description	Budget	Budget Depleted	Budget	Actual Expense	Variance	Status	Budget	Actual Expense	Variance	Status	Comment	
5500-2311	Urban Pavement & Drainage Main	\$ 1,611,000.00	21%	\$ 414,887.67	\$ 330,965.00	\$ 83,922.67	Under Budget	\$ 167,720.55	\$ 169,165.00	-\$ 1,444.45	Over Budget		
5516-2715	Street Cleaning Mount Isa	\$ 489,000.00	23%	\$ 125,934.25	\$ 112,199.00	\$ 13,735.25	Under Budget	\$ 50,909.59	\$ 59,345.00	-\$ 8,435.41	Over Budget		
	Total	\$2,100,000.00	21%	\$ 540,821.92	\$ 443,164.00	\$ 97,657.92	Under Budget	\$ 218,630.14	\$ 228,510.00	-\$ 9,879.86	Over Budget		

3.3 RURAL & URBAN – CAMOOWEAL OPERATIONS

Cost Centre	Centre Annual YTD This Month											
No.	Description	Budget	Budget Depleted	Budget	Actual Expense	Variance	Status	Budget	Actual Expense	Variance	Status	Comment
9500-2301	Camooweal Aerodrome	\$ 54,000.0	0 35%	\$ 13,906.85	\$ 19,011.00	-\$ 5,104.15	Over Budget	\$ 5,621.92	\$ 13,501.00	-\$ 7,879.08	Over Budget	
9500-2302	Camooweal Cemetery	\$ 14,000.0	0 29%	\$ 3,605.48	\$ 4,027.00	-\$ 421.52	Over Budget	\$ 1,457.53	\$ 1,736.00	-\$ 278.47	Over Budget	
9500-2303	Camooweal Garbage Collection	\$ 92,224.0	0 12%	\$ 23,750.84	\$ 11,356.00	\$ 12,394.84	Under Budget	\$ 9,601.40	\$ 7,265.00	\$ 2,336.40	Under Budget	
9500-2304	Camooweal Parks/Trees	\$ 97,000.0	0 31%	\$ 24,980.82	\$ 29,703.00	-\$ 4,722.18	Over Budget	\$ 10,098.63	\$ 13,088.00	-\$ 2,989.37	Over Budget	
9500-2305	Camooweal Refuse Tip	\$ 80,248.0	0 1%	\$ 20,666.61	\$ 869.00	\$ 19,797.61	Under Budget	\$ 8,354.59	\$ -	\$ 8,354.59	Under Budget	
9500-2306	Camooweal Street Cleaning	\$ 43,000.0	0 40%	\$ 11,073.97	\$ 17,068.00	-\$ 5,994.03	Over Budget	\$ 4,476.7	\$ 9,527.00	-\$ 5,050.29	Over Budget	
9500-2307	Camooweal Local Laws	\$ 6,000.0	0 24%	\$ 1,545.21	\$ 1,411.00	\$ 134.21	Under Budget	\$ 624.60	\$ 4.00	\$ 620.66	Under Budget	
	Total	\$386,472.0	22%	\$ 99,529.78	\$ 83,445.00	\$ 16,084.78	Under Budget	\$ 40,235.4	\$ 45,121.00	-\$ 4,885.56	Over Budget	



MOUNT ISA

3.4 WORKSHOP – PLANT AND EQUIPMENT MAINTENANCE

Cost Centre Ann		Annual		YTD			This Month					
No.	Description	Budget (To be finalised)	Budget Depleted	Budget	Actual Expense	Variance	Status	Budget	Actual Expense	Variance	Status	Comment
2310-2331	Wages for Council Equipment	\$ 979,307.00	16%	\$ 252,205.09	\$ 152,812.00	\$ 99,393.09	Under Budget	\$ 101,955.25	\$ 73,448.00	\$ 28,507.25	Under Budget	
2310-2332	Fuel Expenses	\$ 630,000.00	19%	\$ 162,246.58	\$ 117,314.00	\$ 44,932.58	Under Budget	\$ 65,589.04	\$ 54,179.00	\$ 11,410.04	Under Budget	
2310-2333	Vehicle Damages	\$ 40,000.00	11%	\$ 10,301.37	\$ 4,249.00	\$ 6,052.37	Under Budget	\$ 4,164.38	\$ 1,430.00	\$ 2,734.38	Under Budget	
2310-2334	Vehicle Parts	\$ 430,000.00	18%	\$ 110,739.73	\$ 76,716.00	\$ 34,023.73	Under Budget	\$ 44,767.12	\$ 37,599.00	\$ 7,168.12	Under Budget	
2310-2335	Tyres and Batteries	\$ 125,000.00	19%	\$ 32,191.78	\$ 23,164.00	\$ 9,027.78	Under Budget	\$ 13,013.70	\$ 8,523.00	\$ 4,490.70	Under Budget	
2310-2336	External Labour & Parts	\$ 110,000.00	101%	\$ 28,328.77	\$ 111,175.00	-\$ 82,846.23	Over Budget	\$ 11,452.05	\$ 64,858.00	-\$ 53,405.95	Over Budget	
2310-2337	Rego & Insurance	\$ 195,000.00	0%	\$ 50,219.18	\$ -	\$ 50,219.18	Under Budget	\$ 20,301.37	\$ -	\$ 20,301.37	Under Budget	
2310-2401	Floating Plant & Loose Tools	\$ 30,000.00	47%	\$ 7,726.03	\$ 14,112.00	-\$ 6,385.97	Over Budget	\$ 3,123.29	\$ 8,554.00	-\$ 5,430.71	Over Budget	
	Total	\$2,539,307.00	20%	\$ 653,958.52	\$ 499,542.00	\$ 154,416.52	Under Budget	\$ 264,366.21	\$ 248,591.00	\$ 15,775.21	Under Budget	

technical services





4.1 APPLICATIONS PROCESSED THIS MONTH

Classification category	Approved Awaiting outcome		Not approved	Total
Dial Before You Dig	23	0	0	23
Permits	4	0	0	4
Applications	14	27	1	41
Works on Council Property	3	0	0	3
Total	44	27	1	71

4.2 ENQUIRIES PROCESSED THIS MONTH

Classification category	Answered		
General	11		
Plumbing Compliance	1		
Technical Assessment	1		
Total	2		

4.3 SERVICE REQUESTS PROCESSED THIS MONTH

Classification category	Actioned
General Enquiry	2
Other	2
Total	4

4.4 COMPLAINTS PROCESSED THIS MONTH

NIL

MOUNT ISA STATISTICS





URBAN PAVEMENT & DRAINAGE MAINTENANCE 5.1

	Item	Quantity	Units	Notes			
5)	No. of Potholes	45	Item	Training has been conducted with the staff however, patching has been still slow with cold mix still being used due to some ongoing			
Patching	Litres Emulsion	255	Litres	maintenance.			
P	Aggregate (7mm)	3	m³				
	Plant Mix	4	kg				
5	White Paint	740	Litres	Line marking has remained busy for the month of September and			
Line	Yellow Paint	205	Litres	works have included remarking of stop and give way bars, remarking centre lines, car parking bays and no standing bays.			
ב ה	Black Paint	0	Litres	centre lines, car parking bays and no standing bays.			
	Glass Beads	740	kg				
	Repaired Signs	5	Item	Signs have been knocked down or damaged by the elements such as wind loosening bolts etc.			
Signs	Replacement Signs	11	Item	Signs have been either damaged beyond repairs or have become obsolete due to changing standards.			
	Vandalized Signs	7	Item				
	New signs	0	Item	No new signs have been erected for the month of September 2020.			
Watering/D ust Control	Dust Suppression	3 loads per day	-	Dust suppression continues as normal for the month of August due to the dry conditions. The back road to Healy Estate is being watered daily. Also carting water to the Gunpowder Roadworks job.			
	Rosmech	1063	km	Street sweeping has continued for the month of September with both			
Street	Sweeper (Unit 345)	63.2	Tonnes	sweepers. Sweeping has been carried out in both the CBD and outer city streets.			
Si	Schwarze A4	882	km				
•	Storm (Unit 343)	19.1	Tonnes				
General Urban Road Maintenance Works	Cemetery – Upgrade to Internal Roads & Kerb at Mount Isa Cemetery			Placement of 20mm stone ongoing as staff is available.			

MOUNT ISA STATISTICS



5.2 COUNTRY ROAD MAINTENANCE/RURAL CONSTRUCTION

Road	Total Length of Road	Effected Length	Notes
Camooweal end of Urandangi Road	123 kms	27 kms	Bush crew have completed re-sheeting the Camooweal end of Urandangi road.
Urandangi Road	123 kms	15 kms	Brush crews are grading a 15 km section of bull dust.

CAMOOWEAL STATISTICS



6.1 CAMOOWEAL AERODROME

An inspection was carried out at the aerodrome in the during the month by Aerodrome Design with a report to follow. The manuals for Camooweal Airport are still being updated by the same company to ensure compliance is met under the new MOS 139.

6.2 CAMOOWEAL CEMETERY

There have been no changes to the general maintenance of the cemetery for the period of September 2020.

6.3 CAMOOWEAL GARBAGE COLLECTIONS

Garbage collection continues as usual for the period of September 2020.

6.4 CAMOOWEAL PARKS / TREES / HALL

General maintenance and servicing of the public areas continued for the month. 3 new garden beds have been installed in front of the town hall. Irrigation has been fixed around the cricket pitch and grass has started to grow.





6.5 CAMOOWEAL REFUSE TIP

Monthly maintenance of clearing overgrown grass and shrubs continue as normal.

6.6 CAMOOWEAL STREET CLEANING

Street cleaning operations were ongoing with tourists travelling by caravans starting to move again.

SECTION STATISTICS



7.1 SIGNAGE AND SAFETY

7.1.1 Safety Incidents

Zero safety incidents for the month September .

7.1.2 Safety/Maintenance

- Regular discussions have taken place regarding COVID-19 and health and safety.
- Toolbox talk carried out on 25 September regarding wearing hats and completing incident reports.

7.2 LABORATORY OPERATIONS

7.2.1 Concrete Testing

Concrete testing has been carried out on 20/32 and 40MPa concrete.

7.2.2 Material Testing

Compression testing 20/32 and 40MPa concrete

Sieve Analysis testing

Zero sieve testing completed

Organics Testing

Zero Organics testing has been recorded however; close visual inspections of materials are being carried out.

7.3 MATERIAL HANDLING AND RECENT WORKS

Materials/ Equipment		This Month (m3)	YTD (m3)	Notes
Sands and C/Dust		39	541.7	
20mm and 10mm Rundown and Cover Aggregates		70	1175.49	
Ballast and Over Size Rock		0	639.7	
General Fill and Road base		31	294.71	
Topsoils		12	312.55	
Concrete Blends and Ready Mix		0	787.24	
	Total	152	3751.39	





8.1 ACTIVITY SUMMARY

An aggregate spreader has been obtained by the Construction department. This piece of equipment attaches to the end of a tip truck. Its purpose is to feed aggregates evenly during the laying or coating of roads and tracks. The workshop team are in the process of revitalising the spreader and ensuring safe operation.

Following an environmental audit, the workshop received valuable feedback and suggestions to make improvements in the workplace. The team have begun rearranging the area and obtaining essential items to conform to safe environmental practices.

The Electrical Technician has also taken the initiative to conduct safety checks on electric cabling throughout council workplaces. A report of findings has been raised and communicated with the Health and Safety Department for their action. The technician has continued testing and tagging throughout council buildings, including Camooweal. In addition, he has continued surveying and maintaining the security cameras at the Cemetery.

	Materials/ Equipment	Responsible Officer	Quantity	Notes
	Scheduled Services (includes routine safety checks)	T/L Maintenance	46	Routine services and check overs.
rvices	Trucks Repairs	T/L Maintenance	30	Repairs to trucks such as refuse, tippers, sweepers, etc.
General Services	Car Repairs	T/L Maintenance	16	Repairs to light fleet vehicles.
	Earthmoving Equipment Repairs	T/L Maintenance	13	Repairs to graders, loaders, etc.
	Small Plant Repairs	T/L Maintenance	22	Repairs on mowers, chainsaws, generators, etc.
	Electrical Faults	T/L Maintenance	41	Includes light fixtures, radio installs, etc.
nts	Tyres	T/L Maintenance	20	Tyre replacements and puncture repairs.
one	Engines / Transmission	T/L Maintenance	7	
Components	Bodywork	T/L Maintenance	10	Includes work conducted on body or adjustments made to vehicle/equipment.
	Leaks	T/L Maintenance	11	Any liquid, air, hydraulic or oil leaks.
		Total	127	Total repairs and services.



Figure 1: Draining incorrect fuel from fuel tank reservoir.



Figure 2: Repairs to Jet Patcher arm to improve on strength and structure.



Figure 3: First service conducted on Airconditioned ride-on mower since arriving in June.

FOLDER ID: 4650 Page | 23

SEPTEMBER 2020 ONTHE PORT MOUNT ISA





ITEM 9.1



OPER	ATIONS	3
1.	OPERATIONAL OVERVIEW	
2.	CEMETERY MAINTENANCE - MOUNT ISA	3
3.	CEMETERY BURIALS – MOUNT ISA	
4.	FAMILY PARK OPERATIONS	3
5.	MOUNT ISA SPORTING OVALS AND PASSIVE PARKS	
6.	C.B.D. MAINTENANCE	
7.	RESERVES AND EASEMENTS	
8.	NURSERY	
9.	LOOKOUT/BOARDWALK	
10.	MEDIAN STRIPS	
	PUBLIC CONVENIENCES – MOUNT ISA	
12.	VANDALISM - PARKS & MEDIANS	5
	FLYING FOX ROOSTING AREA MAINTENANCE AND MITIGATION WORKS	
14.	OTHER WORKS	6
BUDG	ET	7





1. OPERATIONAL OVERVIEW

- Beautification works are ongoing throughout the Medians and CBD areas.
- · Cemetery upgrades are ongoing.
- Fertilizer and trees have been sent to Camooweal for the cricket pitch.

2. CEMETERY MAINTENANCE – MOUNT ISA

- Headstones in the lawn section of the cemetery are frequently recast and replaced due to wear and tear.
- Gravel is scheduled to be spread throughout the conventional area and is ongoing.
- Spraying in conventional area to keep weeds at bay.
- Pre-digging of graves in the conventional area has begun.
- Security cameras have been installed in the trees by the workshop technician to help deterrent vandals.
- Topping up of sunken graves throughout cemetery.



3. CEMETERY BURIALS - MOUNT ISA

• There have been 4 burials and 2 internments of ashes for the month.

4. FAMILY PARK OPERATIONS

- The Family Fun Park water play area has re-opened.
- Cleaning and maintenance have been carried out on a daily basis.
- Playground and park equipment regularly checked for vandalism. Parts of the Skate Park had to be closed off due vandals blocking the drainage.
- Issues with bins not being emptied on a regular basis.

PARK USAGE RECORD

Organisations	2019	September	2020	Organisations
Playgroup Qld	4	Selwyn Park	4	Playgroup Qld
Mount Isa & District Athletics Club	3	Sunset Oval	8 4	Rover's Football Club Christian Outreach Centre
Playgroup Qld	4	Bob Gardner Park	5	Playgroup Qld
		Playway Park	3	Private Resident

5. MOUNT ISA SPORTING OVALS AND PASSIVE PARKS

- Fence fixed at Lorraine Gibson Park and Bill McDonald Park to stop motor bike access
- Trees in Parks are being lifted for easier access for slashers and ride on mowers.
- Mowing hasn't picked up yet.
- Issues with bins not being emptied on a regular basis.



FOLDER ID: 5512 Page | 3



6. C.B.D. MAINTENANCE

- Irrigation maintenance throughout the town and CBD is ongoing.
- Trees have been pruned in the CBD.
- Hedges continue to be hedged on a regular basis.
- Weeding and weed spraying ongoing in the CBD every Tuesday and Thursdays.
- Issue with bins not being emptied on a regular basis and is bulging out onto the ground CBD crew says bins continue to be like this for weeks at a time.





7. RESERVES AND EASEMENTS

- The clearing of grass, weeds and trees from easements, reserves and around drains remains an ongoing task for the crews.
- Removing termite mounds and spraying is ongoing.
- Damaged trees are being removed along fence lines and gateways.
- Crews have noticed rubbish being dumped in Reserves.
- Spraying for bindii will commence in the spring season.



8. NURSERY

- The nursery crew have been busy with cutting and propagating several plants and sowing seeds and shrubs.
- With the change of season up to 200 new plants have distributed throughout the city.





9. LOOKOUT/BOARDWALK

- Crews continue with weekly cleaning and maintenance of the lookout area which includes removal of rubbish, mowing, trimming and replacing plants, removing graffiti, watering, repairing and maintaining irrigation system when in service and addressing any vandalism.
- Watering with water truck is still ongoing until the water tank is available.



10. MEDIAN STRIPS

- Termite mounds on medians removed and sprayed.
- Irrigation behind Kmart is off valve must be changed working with the plumbing department to fix issue.
- Lifting trees encroaching onto roads and footpaths is ongoing.
- Clearing drains for blockages and raintrees being carried out and into next month.

11. PUBLIC CONVENIENCES - MOUNT ISA

 All public conveniences throughout the City and Camooweal have been reopened and the daily cleaning and inspection program also having been resumed.

12. VANDALISM - PARKS & MEDIANS

- Illegal dumping of rubbish in our parks, fire breaks and reserves and easements is still an ongoing problem.
- Broken glass around the Pioneer suburb has eased in the meantime.
- Sprinklers being vandalised in medians continue to be a problem.
- Syringes continue to be found.
- Drainage it the Skatepark bowl was blocked with rubbish bins causing blockage after rainfall.



13. FLYING FOX ROOSTING AREA MAINTENANCE AND MITIGATION WORKS

 Scout bats have been sited in the mornings around the driveway of the cemetery and disperse as sun comes up.

FOLDER ID: 5512 Page | 5



14. OTHER WORKS

- Recycled seating and trees for the Camooweal cricket oval.
- Repairing fences around the city continues.
- Public requests are being investigated and acted upon.
- Mulching to refresh gardens are being carried out.
- Lifting trees in parks, medians and reserves and easements are ongoing.
- Preparing plants and irrigation for Markham Valley.

FOLDER ID: 5512 Page | 6





	Cost Centre	Annua	al			YTD			This M	lonth		
No.	Description	Budget	Budget Depleted	Budget	Actual Expense	Variance	Status	Budget	Actual Expense	Variance	Status	Comment
3250-2015	Cemetery Mtce (Mount Isa)	\$296,000	27%	\$ 76,230.14	\$ 79,006.00	-\$ 2,775.86	Over Budget	\$ 30,816.44	\$ 32,404.00	-\$ 1,587.56	Over Budget	
3250-2016	Cemetery Burials (Mount Isa)	\$41,000	31%	\$ 10,558.90	\$ 12,592.00	-\$ 2,033.10	Over Budget	\$ 4,268.49	\$ 3,720.00	\$ 548.49	Under Budget	
3700-2120	Family Park Operations/Skate Park	\$262,000	11%	\$ 67,473.97	\$ 29,742.00	\$ 37,731.97	Under Budget	\$ 27,276.71	\$ 10,910.00	\$ 16,366.71	Under Budget	
3700-2178	Mount Isa Sporting Ovals	\$175,000	7%	\$ 45,068.49	\$ 11,813.00	\$ 33,255.49	Under Budget	\$ 18,219.18	\$ 4,432.00	\$ 13,787.18	Under Budget	
3700-2240	CBD Mtce	\$351,000	28%	\$ 90,394.52	\$ 99,211.00	-\$ 8,816.48	Over Budget	\$ 36,542.47	\$ 53,411.00	-\$ 16,868.53	Over Budget	
700-2241	Reserves & Easements	\$410,000	18%	\$ 105,589.04	\$ 75,204.00	\$ 30,385.04	Under Budget	\$ 42,684.93	\$ 46,696.00	-\$ 4,011.07	Over Budget	
700-2293	Nursery	\$121,000	18%	\$ 31,161.64	\$ 21,925.00	\$ 9,236.64	Under Budget	\$ 12,597.26	\$ 10,078.00	\$ 2,519.26	Under Budget	
700-2294	Mount Isa Passive Parks	\$1,043,000	27%	\$ 268,608.22	\$ 279,817.00	-\$ 11,208.78	Over Budget	\$ 108,586.30	\$ 181,553.00	-\$ 72,966.70	Over Budget	
700-2296	Lookout Boardwalk Maintenance	\$16,000	4%	\$ 4,120.55	\$ 585.00	\$ 3,535.55	Under Budget	\$ 1,665.75	\$ 585.00	\$ 1,080.75	Under Budget	
700-2297	Mount Isa Median Strips	\$511,000	26%	\$ 131,600.00	\$ 132,920.00	-\$ 1,320.00	Over Budget	\$ 53,200.00	\$ 70,877.00	-\$ 17,677.00	Over Budget	
700-2301	Hazardous Plant Removal	\$64,000	35%	\$ 16,482.19	\$ 22,097.00	-\$ 5,614.81	Over Budget	\$ 6,663.01	\$ 16,937.00	-\$ 10,273.99	Over Budget	
3700-2302	Public Conveniences-Mount Isa	\$32,000	23%	\$ 8,241.10	\$ 7,366.00	\$ 875.10	Under Budget	\$ 3,331.51	\$ 6,937.00	-\$ 3,605.49	Over Budget	
700-2650	Vandalism Parks & Medians	\$187,000	8%	\$ 48,158.90	\$ 15,298.00	\$ 32,860.90	Under Budget	\$ 19,468.49	\$ 6,630.00	\$ 12,838.49	Under Budget	
700-2660	Flying Fox Mitigation	\$28,000	0%	\$ 7,210.96	\$ -	\$ 7,210.96	Under Budget	\$ 2,915.07	\$ -	\$ 2,915.07	Under Budget	
	Total	\$3,537,000.00	22%	\$ 910,898.63	\$ 787,576.00	\$ 123,322.63	Under Budget	\$ 368,235.62	\$ 445,170.00	-\$ 76,934.38	Over Budget	

FOLDER ID: 5512 P a g e | **7**



TO The Mayor, Deputy Mayor and Councillors
OFFICER Technical Officer, Engineering Services
AGENDA 14.10.2020 Council Ordinary Meeting

FOLDER ID # 5108

SUBJECT Gallipoli Park Pump Track and Recreation Development – Project Execution

LOCATION Gallipoli Park South, Soldiers Hill

EXECUTIVE SUMMARY

The project team have successfully commenced the Requirements Stage of the project as per OM07/08/20, with the Community Consultation phase completed on 6 September 2020, and are now seeking Council support to proceed with the execution of the project.

OFFICER'S RECOMMENDATION

THAT Council accept the community consultation findings report; and

THAT Council mitigate general community concern for noise levels by replacing the proposed multi-use court with a learn-to-ride style bike track to cater for young children/families; and

THAT Council fully endorse the submission of a Development Application for the Gallipoli Park Pump Track and Recreation Development.

BUDGET AND RESOURCE IMPLICATIONS

Mount Isa City Council submitted an expression of interest for the Gallipoli Park Pump Track and Recreation Development under the Queensland Government's Active Community Infrastructure Funding Stream administered by the Department of Sport and Recreation. The project was endorsed by the State and a 100% contribution of \$895,000 (excl. GST) has been awarded to Council for the execution of the project.

Project team is composed of:

- Project Management advisor External consultant
- Project Officer Technical Officer
- Team Member/ Subject Matter Expert Community Development Officer
- Team Member/ Subject Matter Expert Technical Services Coordinator

In addition to the State Government financial grant to deliver this project, Council must commit to managing the costs associated with the ongoing operation and/or maintenance of this proposed infrastructure. The costs incurred by Council are estimated to be as follows:

Annual Maintenance Costs

Value (\$)	Notes
\$48,380.00	Includes external operators, internal labour, landscaping, plumbing and materials.

Capital Renewal Costs

Value (\$) / 10 Year period	Notes
\$280,000.00	Includes replacement and renewal of equipment, asphalt, softfall, structures
	and paths.





BACKGROUND

Council have been notified of a successful Expression of Interest (EOI) under the 'Active Community Infrastructure' program for \$895,000. The project proposal encompasses a pump track, with ancillary equipment at Gallipoli Park South, Soldiers Hill.

Background summary:

27 November 2019 – Officer's Report tabled for endorsement of an EOI submission (carried)

6 December 2019 - EOI submitted

28 February 2020 - Formal notification of successful funding

24 April 2020 – Inception meeting with State representatives

27 May 2020 - Workshop presentation with Council and EMT on funding, scope and risks/impacts

12 August 2020 – Officer's Report for endorsement to requirements stage and media content/strategy for community consultation (carried)

24 August 2020 - 6 September 2020 - Community consultation phase

Community Engagement Feedback and Analysis

On 7 August 2020, Council resolved to progress to the Requirements Stage of the Gallipoli Park Pump Track and Recreation Development, located at Gallipoli Park South, by endorsing a media content strategy for Community Consultation. The Community Consultation commenced on 24 August 2020, involving a fact sheet, letter drop to all streets adjoining Gallipoli Park South, 2 x temporary signs erected on site, social media posts, a dedicated website with F&Qs as well as an online survey, which concluded on Sunday 6 September 2020.

The attached report provides a summary of both statistical and written feedback received through the park user surveys and online questionnaire.

Brief summary of social media and survey results:

- Online Survey with a total of 291 responses:
 - o 68.38% Happy with project to proceed
 - o 24.05% Not happy with project to proceed
 - o 7.56% Undecided if project should proceed
- Facebook Posts throughout August/September 2020:
 - Original Facebook post (26 August 2020, 9am) reached <u>7921 people</u>, with a reaction total of 48 (41 x likes, 3 x loves, 3 x angry, 1 x sad)
 - Follow-up Facebook post with video (3 September, 11.15am) reached <u>2167 people</u>, with a reaction total of 33 (27 x likes, 4 x loves, 2 x angry)
 - Second follow-up Facebook post (5 September, 8am) reached 4046 people, with a reaction total of 7 (7 x likes)

The major subject areas of concern, as identified through the survey responses, are:

- Crime/delinquency (lighting, CCTV, fencing)
- Trees
- Maintenance
- Proximity to houses
- Noise

- Toilets/shade
- Understanding of pump track
- Design/construction expertise
- Removal of open space
- Parking & road blockages

The primary focus of the development is to install an asphalt pump track. The development is proposed to be supported by ancillary structures including; a multi-use court, physical exercise/activity zone and associated shade and park furniture. Based on community feedback, the project team will be looking into the feasibility of toilets, additional shading and other security measures into the scope. The team are also proposing to mitigate general community concern for excessive noise levels by replacing the multi-use court with a learn-to-ride style bike track to cater for young children/families, keeping in-line with the general scope approved under the Active Community Infrastructure Funding Guidelines. Note: Funding body endorsement is required to formalise scope changes.





Proposed approach

The recommended approach forward, is to continue with the execution of the proposed project, being located at Gallipoli Park South. Now that community consultation has been completed, and that there is a strong understanding on the community stance, Council is now in a position to spend valuable time and money to invest in activities such as noise surveys and further scope definition immediately as per steps 2 to 7 listed in Table 1 below.

Table 1 - Requirements Stage (First Stage of the Planning Phase)

<i>i abie</i>	Table 1 - Requirements Stage (First Stage of the Planning Phase)						
1	Community Consultation	COMPLETED – Formal report for public viewing in progress					
2	Council Ordinary Meeting	Following workshop presentation 7 October 2020, prepare and submit Officer's Report (Late Item) for 14 October 2020 seeking Council endorsement to proceed.					
3	Noise Survey	Release, as soon as possible, a Request For Quotation (RFQ) for consultants to conduct a noise survey & noise modelling to ensure compliance with the Environmental Protection (Noise) Policy 2008					
4	Further Internal Stakeholder Consultation	Obtain final advice and requirements of internal stakeholders that may affect the design or planning Environmental Development & Land Use Plumbing & Drainage					
5	Confirm Scope and action Funding Variation	Confirm final elements of the scope to be utilised in refining cost estimates					
6	Prepare Land Use, Building and Development Applications	Commence preparation of any compliance applications					
7	Prepare detailed schedule, cost estimates and project management plans						
	Progress to Definition Stage						

Funding Milestones

Milestone	Details	Due Date
Stakeholder engagement &	Internal stakeholder requirements	31 July 2020
requirements gathering	Media release for comment on concept	
	Final requirements defined	
Planning Complete	Design complete	30 September 2020
	Project Management Plan completed	
	Approval applications lodged	
Pre-construction Activities	All approvals in place	18 December 2020
Complete	Procurement completed including contracts issue	
	PMP reviewed and final construction schedule	
	completed	
Practical Completion	All works complete	30 April 2021
Acquittal	Approval compliance undertaken	25 June 2021





LINK TO CORPORATE PLAN

<u>Priority 1.1</u> - A healthy and safe community with continually improved access to high quality services with provisions for a safe community.

Strategies

• Encourage community and government initiatives which promote a healthy lifestyle, exercise and well-being.

<u>Priority 1.4</u> - Promote Mount Isa as a place where people want to live, learn, work and visit. Strategies:

- Support sporting clubs and other community groups to ensure a wide range of organised and lifestyle activities.
- Encourage individuals and families to embrace our city as their home in preference to fly in fly out lifestyle.

<u>Priority 2.3</u> - Establish better community spaces including enhancing the CBD. Strategies:

- Pursue expansion of the current Council initiated CBD improvements beyond West Street.
- Prepare a master plan to develop a network of community spaces, including the CBD.
- Encourage and support community and cultural groups to integrate activities throughout the city for community benefit.

CONSULTATION (Internal and External)

Following community consultation the project team and various other Council officers met with Acting Inspector for the Mount Isa District, Renee Hanrahan, whom provided very valuable inside into design elements contributing to increases sense of security and deterrents of unwanted social activities as per the Crime Prevention through Environmental Design guidelines (CPTED).

Internally, a request for comments/advice was extended to the following Council sections:

- Development & Land Use (Planning, Building & Land Use)
- Environmental Services
- Local Laws
- Water & Sewer
- Plumbing Inspector
- Rural & Urban

- Finance
- Parks & Gardens
- Promotions & Development
- Building, Facilities & Insurances
- Waste Management
- Governance
- GIS

LEGAL CONSIDERATIONS

Council will be ensuring compliance with all design and safety standards in relation to the infrastructure. The land is classified as a reserve under Council's trusteeship for the purpose of recreation. The project team will be ensuring all design, development, building and noise compliance is undertaken throughout the project.

POLICY IMPLICATIONS

Nil

RISK IMPLICATIONS

The following risk implications have been identified below and have informed the proposed management approach and concept preparation.





Table 2 – Risks Identified through preliminary internal stakeholder engagement

Location

Issues raised by the location of the proposed development through Council internal advice. Lions Park alternative was deemed unacceptable as it failed to comply with multiple requirements under the planning scheme and public safety for the following reasons:

- a. Maximum footprint of proposed development exceeds 250m²
- b. Maximum site coverage exceeds 5%
- c. Parking and safe access limitations
- d. Park located adjacent to Heavy vehicle route
- e. With surrounding residential properties, site would still face same noise impact requirements for sensitive receptors

Recommendation:

In light of the survey responses not in favour of the development (24.05%), it is recommended that the project team continue working with internal and/or external stakeholders to identify acceptable controls to mitigate the risk of progress with the development at the Gallipoli Park location.

Community
disapproval for all
or part of the
development

Concerns raised regarding increased noise generated and location. Money could be wasted on noise modelling and Development approval fees if scope could possibly change as a result of community disapproval.

Recommendation:

- Progress with change of scope to include a learn-to-ride zone to compliment the Pump Track and exercise equipment, in place of the multi-use court.
- Include shading, toilet block and security measures such as CCTV and minor lighting within budget.

Legislative requirements for sensitive receptors to noise

Legislation dictates that we can only raise noise levels by more than 5 decibels when adjacent to sensitive receptors (all residential allotments). If community consultation favours retaining the proposed infrastructure, a noise survey/model will then be undertaken to ensure compliance.

Recommendation:

• Undertake noise modelling to ensure proposed development complies with the Environmental Protection (Noise) Policy 2008.

Bat Roosting

tangible evidence such as photographs or inspection records, and no mitigation requirements relevant to the development have been provided. The project team will continue to mitigate the bat roosting concerns with Council's Environmental Health section.

Recommendation:

• Development to maintain 15-20m clearance from identified bat roosting trees.

Development Approval

Under the new Planning Scheme, a park is no longer 'exempt' development. Development & Land Use are not in support of an 'application to lodge under the superseded Planning Scheme' (as is being done currently for the Family Fun Precinct upgrades), meaning that a full Development Application (DA) is required. A number of Performance Outcomes (PO) exists under the new Planning Scheme cannot be achieved, so the project team have been working with DLU to ensure they are onboard with alternative solutions prior to lodging the DA.

- The PO's of concern are:
 - a. Noise impact (will require noise survey/modelling)
 - b. Cannot meet the maximum footprint restriction of 250m2 (approx. half the size of the multi-use court)
 - c. A 2m densely planted landscape strip along all road frontages for the entire site (this is not practical or feasible)
 - d. A 2m densely planted landscape strip at all boundaries shared with a residential allotment for the entire site

Recommendation:

• Progress with preparation of Development Application with DLU with survey response to support.





HUMAN RIGHTS CONSIDERATIONS

Nil

ATTACHMENTS

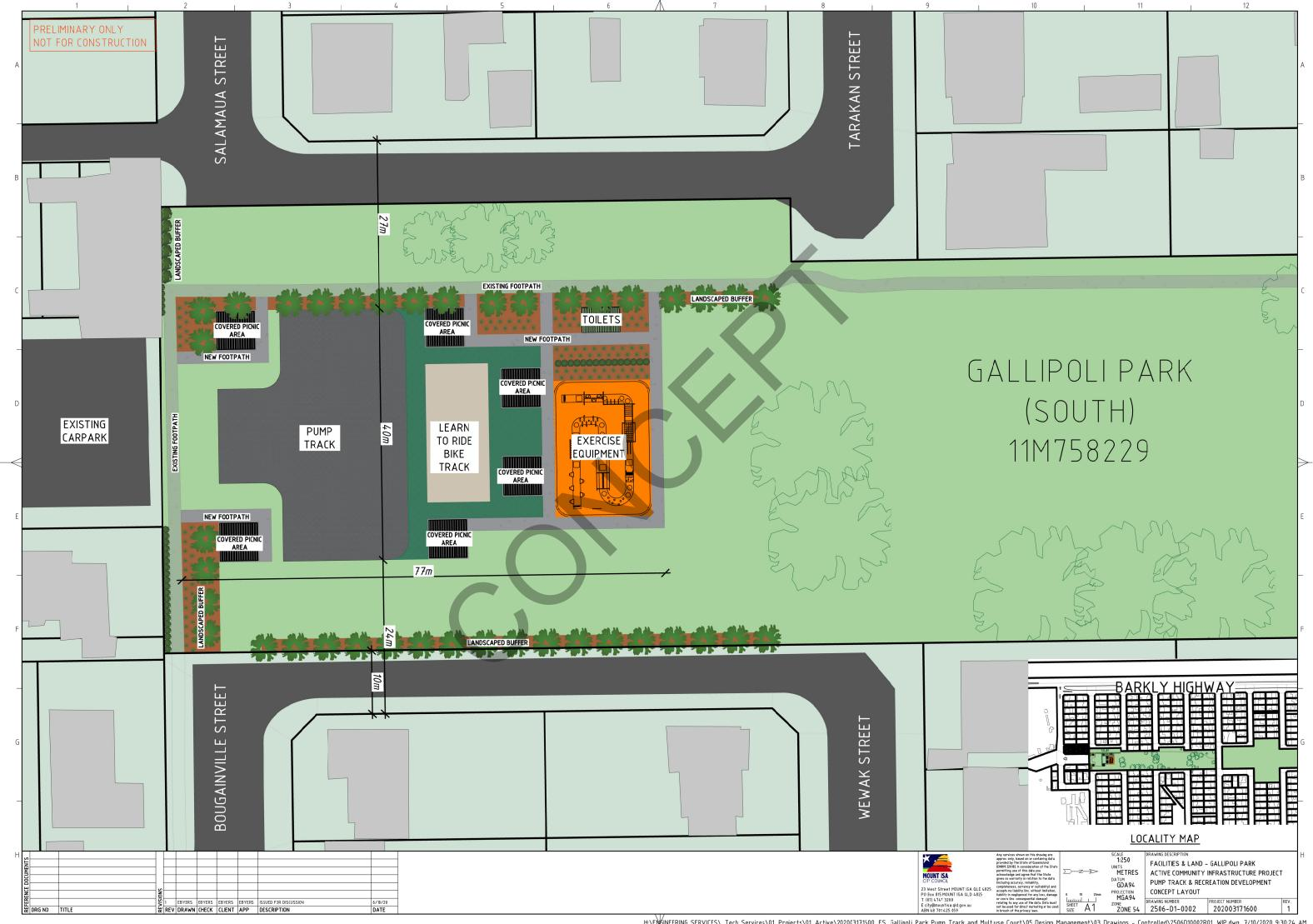
- Attachment 1 Revised concept layout with multi-use court swapped with learn-to-ride zone
- Attachment 2 Community survey results (formal report for public viewing in progress)

REFERENCE DOCUMENT

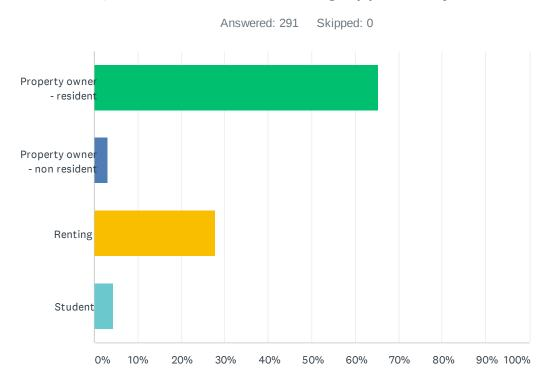
- File Id #698341 Active Community Infrastructure Funding Agreement.
- OM32/11/19 Officer's Report Queensland Government Active Community Infrastructure Projects (endorsement of an EOI submission).
- OM07/08/20 Officer's Report Gallipoli Park Pump Track and Recreation Development Requirements Stage and Community Consultation.

Report Prepared by:	Report Authorised by:			
Technical Officer	Christopher Johnstone			
Engineering Services	Acting Director Engineering Services			
13/10/2020	13/10/2020			



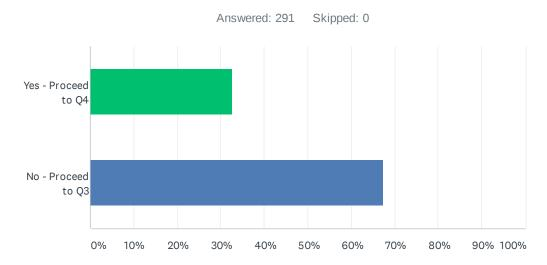


Q1 Which of the following applies to you?



ANSWER CHOICES	RESPONSES	
Property owner - resident	65.29%	190
Property owner - non resident	3.09%	9
Renting	27.84%	81
Student	4.47%	13
Total Respondents: 291		

Q2 Do you live in a street adjacent to Gallipoli Park South?

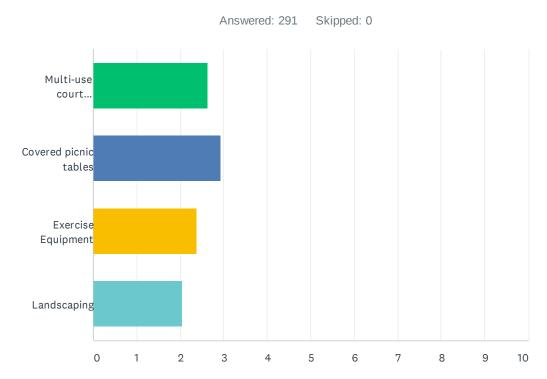


ANSWER CHOICES	RESPONSES	
Yes - Proceed to Q4	32.65%	95
No - Proceed to Q3	67.35%	196
Total Respondents: 291		

Q3 If No, what is your interest in this project?

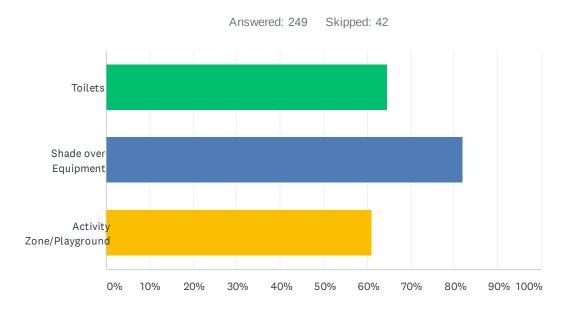
Answered: 178 Skipped: 113

Q4 In addition to the pump track, the following ancillary items are proposed for the project. Please select those you would like to proceed in the project. (Ranking 1 as highest preference and 4 as lowest)



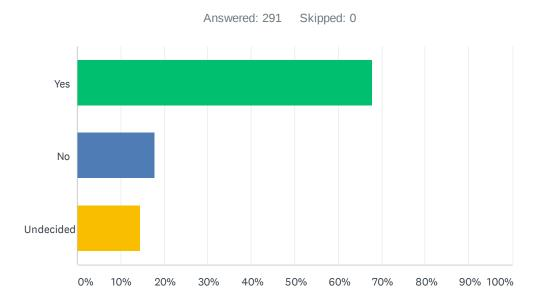
	1	2	3	4	TOTAL	SCORE
Multi-use court (basketball, netball, soccer, handball, tennis etc)	37.11% 108	20.27% 59	12.03% 35	30.58% 89	291	2.64
Covered picnic tables	32.30% 94	34.71% 101	26.80% 78	6.19% 18	291	2.93
Exercise Equipment	15.12% 44	28.52% 83	35.40% 103	20.96% 61	291	2.38
Landscaping	15.46% 45	16.49% 48	25.77% 75	42.27% 123	291	2.05

Q5 Are there any other elements you would like to see in the park in the future?



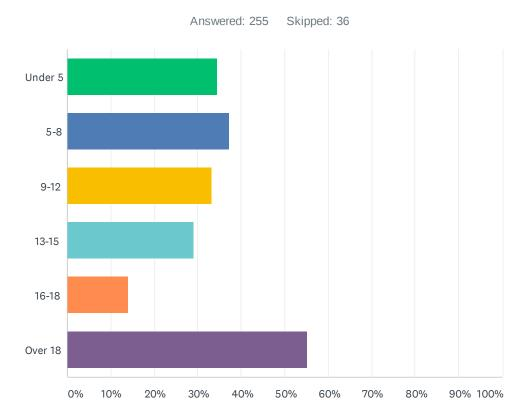
ANSWER CHOICES	RESPONSES	
Toilets	64.66%	161
Shade over Equipment	81.93%	204
Activity Zone/Playground	61.04%	152
Total Respondents: 249		

Q6 Will you or your family use the pump track or ancillary items?



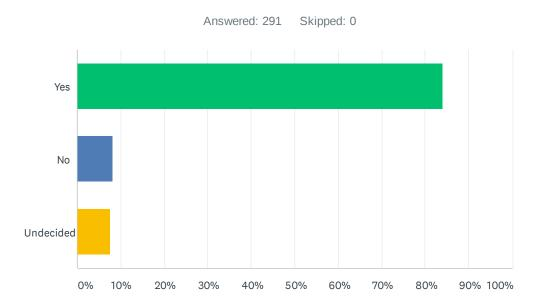
ANSWER CHOICES	RESPONSES
Yes	67.70% 197
No	17.87% 52
Undecided	14.43% 42
TOTAL	291

Q7 What are the age groups of the users?



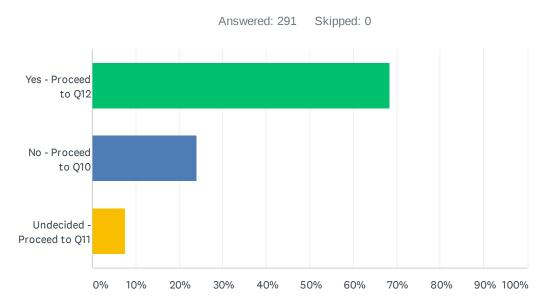
ANSWER CHOICES	RESPONSES	
Under 5	34.51%	8
5-8	37.25% 99	5
9-12	33.33% 8	5
13-15	29.02%	4
16-18	14.12%	6
Over 18	55.29% 14:	1
Total Respondents: 255		

Q8 Do you support Council's initiative to activate more spaces within the community?



ANSWER CHOICES	RESPONSES
Yes	84.19% 245
No	8.25% 24
Undecided	7.56% 22
TOTAL	291

Q9 Would you be happy for the project to proceed?



ANSWER CHOICES	RESPONSES	
Yes - Proceed to Q12	68.38%	199
No - Proceed to Q10	24.05%	70
Undecided - Proceed to Q11	7.56%	22
TOTAL		291

Q10 If No, please provide a short detail outlining your concerns.

Answered: 68 Skipped: 223

Q11 If Undecided, what additional information would assist in your decision making?

Answered: 29 Skipped: 262

Q12 Do you have any other comments or suggestions relevant to this project?

Answered: 182 Skipped: 109



LIBRARY ITEM 10.1

MONTHLY REPORT **SEPTEMBER 2020**

EXECUTIVE SUMMARY

This month, the library:

- Promoted a wide range of books, both fiction and non-fiction, through dedicated displays.
- Provided many customers with the books they needed through our online "Click and Collect" reservation system.
- Did an analysis of the most popular books being borrowed, to help identify future purchasing needs.
- Continued to attract a good number of visitors, bearing in mind the Covid-19 restrictions.



Book or Movie or both?

One of the ways the library provides continual interest for patrons is by creating interesting displays. Pictured is a display of books which have turned into movies. Other displays this month include "Safety" (for Child Health Safety Week), "Science and fun things to do", "It happened in the car" and "Run – they're after you". Plus of course, our continual display of new books which have arrived.

Folder ID: 22154

"Click and Collect"

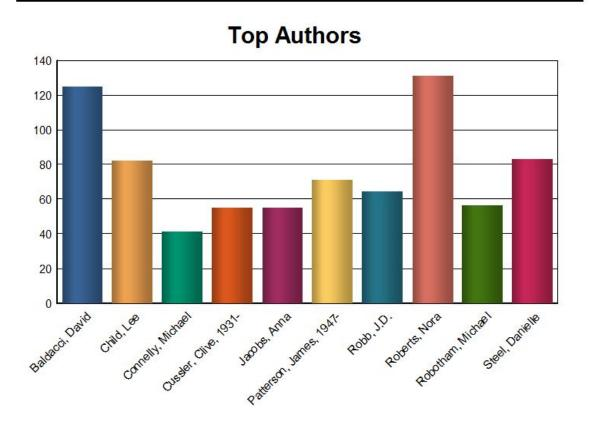


Online reservations are going well, with patrons becoming more familiar with how to reserve books for themselves. Covid has made it necessary for the public to learn new ways of selecting their library books, and many have been surprised at the ease with which they can choose exactly the books they want. Once the items are selected through the online catalogue, the patrons simply visit the library and collect their books which have been put aside for them.

Top Authors being read in Mount Isa

Interesting statistics show the reading habits of library patrons in Mount Isa. Seven of the ten top authors write in the thriller / crime genre, and the other three authors are family sagas / romance. Statistics like this are used in planning for new purchases.

Top 10 Authors Loaned from 1/01/2020 to 25/09/2020



Folder ID: 22154

STATISTICS

(from 1 September 2020 - 25 September 2020)



VISITORS

July 2020 - 23 days open with 1377 visitors
 August 2020 - 21 days open with 1773 visitors
 Sept. 2020 - 19 days open with 1632 visitors**



TRANSACTIONS (issues, returns, reservations, renewals)

July 2020 - **8059** transactions
August 2020 - **4568** transactions*
Sept. 2020 - **8109** transactions**



COMPUTER USAGE

July 2020 - 388 customers for a total time of 145.17 hours
August 2020 - 529 customers for a total time of 212.19 hours
Sept. 2020 - 461 customers for a total time of 181.19 hours**



NEW MEMBERS

July 2020 - 136 new members
 August 2020 - 240 new members
 Sept. 2020 - 209 new members**

*Items are currently issued for 2 months, due to Covid, so every second month may have less transactions. **Partial month only. 1 Sept. 2020 – 25 Sept. 2020

E-book and E-audiobook statistics (from 1 Sept. 2020 – 25 Sept. 2020)

eAudiobooks by Title

eBooks by Title

177 Loans

33 Reserves/Renewals

871 eAudiobooks (869 Titles and 2 Concurrent Copies)

59 Newly Added

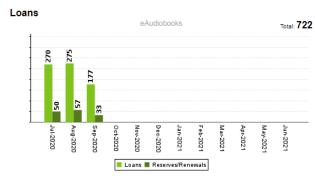
99 Loans

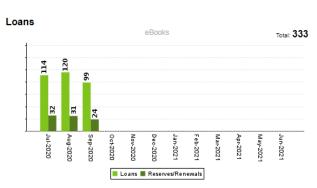
25 Reserves/Renewals

1194 eBooks (1156 Titles and 38 Concurrent Copies)

98 Newly Added

E-Book and E-Audiobook statistics for this financial year.





Folder ID: 22154 3

PROMOTION & DEVELOPMENT MONTHLY REPORT

Submitted by Promotions & Development Team



Promotion & Development Report – September 2020 ITEM 10.2

Tourism & Events Portfolio

Events & Promotions:

Due to COVID-19 Restrictions, Council events have been delayed/cancelled.

CIVIC EVENTS (Mayoral)

Postponed:

- Welcoming Babies Day March 17, 2020
- Seniors Christmas Will not proceed due to COVID-19 restrictions
 A gift is being prepared for distribution.

COMMUNITY EVENTS (Cr MacRae)

Wonderland Under the Stars – October 23, 24 & 25

A FREE open-air family-friendly community event at Kruttschnitt Oval. The concept is to create a magical playground for adults and families to present a world-class circus, cabaret, comedy and music along with the Wonderland tropical-inspired garden with a sunset bar, popcorn and fairy floss. A maximum of 500 people per show. Event will comply with COVID Safe requirements.

Christmas Tree Lighting Ceremony – November 2

Small event on Civic Centre front lawn for Mayor to switch on Christmas Tree Lights.

Kids Christmas – November 13 & 14 dates TBC

Young Families can attend a FREE early evening show held at the Civic Centre with seating provided. Attendees will need to purchase a ticket at a small fee of \$8, this money goes towards the cost of providing the inclusions, it doesn't however cover their cost entirely, so attendees will not only receive a free show, they will also receive more in inclusions than their cost to provide. Ticketing is essential for contact tracing, to help prevent people registering to attend this event and then not attending and leaving us with empty seats, the requirement to purchase a ticket is an extra incentive to commit to attending.

Christmas in the City – November 13 & 14 dates TBC

A traditional Carols event with a Carols Songbook and an LED candle provided to each attendee. Carols will include some kid-friendly hits like Jingle Bells and Rudolf the Red Nose Reindeer for example, however it won't be a young kids show. This show would be one hour after Kids Christmas which should allow time for cleaning of chairs and toilets. Tickets to Kids Christmas and Christmas in the City would be sold separately. For those wanting to attend both, there are locations nearby where they could go for the hour between and have dinner for example. Benefit of making these two separate events is to create choice, not everyone will want to attend both events.

NYE Fireworks – December 31 TBC

PROMOTION & DEVELOPMENT MONTHLY REPORT

Submitted by Promotions & Development Team



Ongoing:

100 Years Celebrations 2023

A community survey has been created and is being promoted on Facebook to assist with developing ideas for commemorations and events for 2023. Promotion of the survey will occur weekly on Facebook for a few months to allow everyone interested the opportunity to participate.

Survey responses to date: 93

There are several members of the community that are passionate about the history of Mount Isa. They are coming forward with ideas and content that they are wanting to share.

NON-COUNCIL EVENTS PARTICIPATION

- RSL Events November 11 Remembrance Day
 - Details TBC.

Current/Ongoing Projects:

- **COVID-19 Response Team** Supporting the Response Team by sharing information to staff and community as changes are made to council operations and facilities close. Supporting State and Federal Government and Queensland Health information sharing.
- Overlanders Way Ongoing content supplied for social media.
- Local Adventures, Healthy Lifestyle and Back to Business We are planning a Back to
 Business promotion that invites residents to enjoy their local region and embrace the Mount
 Isa lifestyle. We have a survey out now to capture information on areas and pursuits
 residents spend their time on and questions designed to reveal what people are looking for
 to improve their leisure time www.surveymonkey.com/r/5JVQBPR as well as drafted
 flyers and proposed a billboard campaign to support local businesses and the Mount Isa
 lifestyle during these difficult times.

Survey Responses to date: 170

Events Survey We have an events survey out now for the community to have input on
events we have held in the past and events we can offer in the future.
 www.mountisa.gld.gov.au/community-council-events

Survey Responses to date: 58

PROMOTION & DEVELOPMENT MONTHLY REPORT

Submitted by Promotions & Development Team



Tourism Strategy:

Strategic Priority One: Getting the Foundations Right

- LTO Transition Group: First group meeting was held on September 11 2020. A four hour discussion involving roles, staff and mission statements was held as well as designating tasks and business case development, funding models etc was divvied up between the group to reconvene in November.

Strategic Priority Two: Make it Easy

- Customer Journey: Website for MICCOE is live Maddi will maintain website content now that Anne has resigned from MICCOE
- Arrival Signage on way to City Centre: \$114K has been awarded to MICC to commence signage proposal.

Strategic Priority Three: Meet Mount Isa

- Let visitors live the Mount Isa story: As above - State Development signage grant.

Strategic Priority Four: Stay One More Night

- Create Eco Glamping Accommodation Product at Lake Moondarra: Lake Moondarra glamping working group and feasibility group are yet to meet post-election for an update on project area, topographical information etc.
- Itineraries, experiences and connections: Joined the project committee for Motorsports Complex.
- Develop Mount Isa trails network: Bird Watching self-guided trails have commenced with Stakeholder engagement held in August with a draft project and proposed signage due late September.
- Product and Experience packages: Early stages of forming a committee for the 100 year celebrations for Mount Isa 2023. Survey is still out to the public with committee members being selected shortly.

Strategic Priority Five: Targeted approach to travel industry and key influencers

Target social media influencers and grow engagement: Sean Scott
 Photography visited Mount Isa in late August and produced high quality
 imagery and video footage. Footage has been used by QLD Airports to
 promote a Mount Isa – Brisbane sale with virgin airlines as well as multiple
 social media posts and shared partners.



ITEM 10.

TO The Mayor, Deputy Mayor and Councillors Community
OFFICER Development Officer, Promotions and Development

AGENDA 14.10.2020 Council Ordinary Meeting

FOLDER ID 4644

SUBJECT 2021 International Legends of League Mount Isa Event

LOCATION Not Applicable

EXECUTIVE SUMMARY

A proposal has been received from The International Legends of League (ILOL) to again host the Australian Legends of League rugby league games in Mount Isa in March 2021, after the success of the 2019 Mount Isa event. International Legends of League are seeking financial support from Council toward the event.

OFFICER'S RECOMMENDATION

THAT Council approve "in-principle support" of the International Legends of League's proposed 2021 event and;

THAT Council authorise the CEO to negotiate and finalise the details of the event, including costs, conditional to provision at the midyear budget review.

BUDGET AND RESOURCE IMPLICATIONS

The presenting sponsorship proposal attachment outlines the benefits from the scheduled events, for a proposed financial outlay of \$20,000 + GST. In the 2020/21 Budget, Council do not have an allocation for this event and a budget adjustment would be required at mid year review.

The 2020/21 allocation for sponsorship is \$48,000 with \$8,500 allocated to Round 1, and Round 2 still to be released in February 2021, however International Legends of League would not be an eligible organisation under the Community Grants Policy as they are a private company. International Legends of League have indicated that without the financial support of Council, the event would most likely not be able to proceed.

BACKGROUND

"The International Legends of League" (ILOL) company have previously held 57 rugby league games in various regional centres throughout Queensland, NSW and Papua New Guinea.

The 2019 event was held at Alec Inch Oval and cited crowd attendance as approx. 4,500 people. Mount Isa Rugby League quoted food and beverage sales from the event as \$28,000, of which they retained all profits. Mount Isa City Council supported the 2019 event with a \$15,000 + GST financial contribution.

The 2021 proposed event will again be held at Alec Inch Oval and will abide by the COVID Safe Plan of the day, with the assistance of Mount Isa Rugby League.

The event consists of various scheduled events, as outlined in the proposal, and includes school coaching clinics, school assembly speeches, hospital visits, lawn bowls day, dinner, and the main event of a rugby game between Australian Legends of League and Local Allstars.

ILOL uses very high-profile retired players across the four-day event for greater impact in the community when delivering messages, and to engage a bigger audience.

Recognition for sponsorship is also outlined in the proposal, with significant benefit to Council and the wider community.





LINK TO CORPORATE PLAN

People & Communities Priority 1.1- A healthy and safe community with continually improving access to high quality services with provision for a safe community. Strategy – Encourage community and government initiatives which promote a healthy lifestyle, exercise and well-being.

CONSULTATION (Internal and External)

Briefed to Councillors on 07.10.2020

LEGAL CONSIDERATIONS

Nil

POLICY IMPLICATIONS

Funding for this proposal cannot be covered by the community grants and sponsorship funding as outlined in Section 6.1 of the Community Grants Policy, as ILOL are a private company and therefore ineligible.

RISK IMPLICATIONS

A Covid Safe Plan must be in place and should be evidenced to Council prior to the event occurring. There is also a significant chance of greatly reduced attendance as a result of Covid venue restrictions. March is still considered wet season and there is a high risk of the event being rained out.

ATTACHMENTS

- International Legends of League Proposal
- Presenting Sponsorship Package
- Sample flier from 2019 Event

Report Prepared by:	Report Authorised by:
Community Development Officer	Director
Promotions and Development	Executive Services
23.09.2020	30.09.2020





International Legends of League

PO Box 1545 Toombul Qld 4012 ABN: 98108719642

International Legends of League Proposal for Mt Isa City Council

19/08/20

Background

In the past "The International Legends of League" (ILOL) company has taken rugby league games to various regional centres throughout Queensland, NSW and Papua New Guinea.

This is a community based event with many community outcomes.

International Legends of League

ILOL have previously held **57** of these games in Queensland, NSW, NT and Papua New Guinea. The most recent game in PNG was supported by both the Brisbane Broncos and the PNG NRL bid due to the integrity and community minded concept the ILOL produces.

ILOL were engaged to assist in the flood relief fundraiser at Parramatta Stadium in 2011. The event, like always, was professional and very successful.

Past regional towns in Queensland and NSW to hold the event have included Redcliffe, Ipswich, Toowoomba, Gladstone, Whitsundays (Airlie Beach, Bowen, Proserpine), Armidale, Hervey Bay, Noosa, Logan, Cherbourg, Oakey, Mt Isa, Gatton, Cairns, The Central Coast NSW, Tamworth, Roma, Sunshine Coast, Rockhampton and Mackay with a further (3) events in PNG and one event in Darwin, NT. All events have had excellent support from the local Councils with many events inviting ILOL back for subsequent years. Ipswich and Toowoomba have held the event on six occasions. On each occasion ILOL were supported by local Council as Presenting Sponsor.

A local charity is also selected for each event to receive profits from the events. Beneficiaries in the past have included Ronald McDonald House, The Toowoomba Hospital Foundation, The Arthur Beetson Foundation, Autism Qld, Camp Quality, Men of League, Sunshine Butterflies, United Synergies and The Armidale Hospital to name a few.

Many local league and sporting clubs also benefit by receiving **ALL** funds from canteens and beverage sales & being involved in the event.

The Event

In short, the main focus of the event is a game of rugby league played between **Australian Legends** and a local **Allstars Legends** team. ILOL players are ex State of Origin and Australian representative players with very high public profiles.

ILOL uses very high profile players across the four day event for greater impact in the community when delivering messages and also to engage a bigger audience so each community can maximise their income potential.

These players include players like Petero Civoniceva, Scott Prince, Ben Hannant, David Shillington, Matt Bowen, Kevin Campion, Cliff Lyons, Nathan Blacklock, Noel Goldthorpe, Scott Hill, Chris Walker and Bryan Neibling to name a few. **Please see attached flier from recent event to demonstrate players involved.**

ILOL currently has a list of players who always participate in these events and due to work or business circumstances, these players are added to with other high profile players. In each area we attend, it is a policy to include local heroes who have made good in the NRL and this provides them with an opportunity to come back and play in their home town. This generates enormous goodwill and interest from the local community.

The local Allstars team will feature local players who developed their rugby league in the chosen area and went on to represent Qld or Australia along with local "identities" who were prominent local players or coaches who have contributed to the development of rugby league in their respective region. We envisage working in with the local league in trying to get local stars such as Scott Prince, Jamie Goddard, Russell Bowden, Des Clark and others to come back and play for the local team with some other local celebrities and identities.

The lead up to the game is as follows with a strong sense of community and educational involvement utilising some of our key players and highest profile indigenous players. In each area, we also invite one of the local women's rugby league players to join our players in delivering key messages. One of our key messages it so "Dream, Believe, Achieve" and this applies to both boys and girls.

Wednesday and Thursday - a select group of 6-8 players will travel to the region to participate in school coaching clinics, school assembly speeches & hospital visits. Our players include past high profile indigenous "greats" and we attend various community venues to educate the children on **anti-bullying**, **health**, **exercise**, **the perils of social media**, **goals and the ability to bounce back from setbacks and to thrive on successes and to "dream, believe, achieve"**. We have several references from many schools and charities acknowledging the messages provided.

Friday - all players have arrived and a Bowls Day is held with each player allocated to a sponsors group. A dinner is held that evening with the players, sponsors and special guests including the local Mayor. Signage at these events is prominent.

Saturday - a normal Saturday includes visits and appearances by all players to a shopping centre and/or a key sponsors business for promotional purposes.

Saturday evening - the main game between **Australia and Local Allstars**. Generally, there are five lead up games played by out of town and local teams, school teams and we always have a **women's league game where possible**. This is to maximize the crowd figures and also to allow sponsors a greater return for investment.

We will invite out of town teams to play in the lead up games to increase patronage for local accommodation and local shops, clubs and restaurants.

Crowd sizes have ranged from 3,500 to 10,000.

Community benefits

It is widely acknowledged there are significant benefits to the community from outcomes of this event. In past centres, we have seen increased out of town support from supporters who patronise the local accommodation and hospitality outlets. The shopping centre signing session sees increased attendances to the centre on this day which, in turn, helps local businesses especially those in the sporting goods area as merchandise items are readily purchased for signing purposes.

ILOL policy on game days is to allow local sporting organisations to control the food and beverage outlets and this becomes a great fundraising event for them. In the past we have seen hockey clubs, rugby league clubs, fishing clubs and various schools become beneficiaries from these outlets. A local charity can also run the raffle on game day assisting their cause.

Typically, local clubs and associated entities bank in excess of \$20,000 on game day from food and beverage receipts and raffles.

In some instances, selected players will attend some local businesses for an appearance which also gives added profile to same.

Recognition

There is considerable branding, signage and community recognition for all corporate partners involved in these events.

ILOL will always engage the local radio, newspaper and television stations to be involved in the event. As such there is great recognition through logo placement and acknowledgment, "tags" on radio and logo recognition in newspapers. We again fully expect to have the same media partners on board again in print, radio and television as per 2019.

Jersey, apparel and corporate merchandise will also recognise our corporate partners.

International Legends of League Facebook – we now have a thriving facebook medium which has served as an invaluable tool in not only promoting our partners but also the region itself. In recent games, our views per event range from anywhere between 500,000 – 750,000 views.

In addition to the recognition, there are many corporate benefits involved in each partnership option which includes corporate and general admission tickets readily available for businesses to utilise internally for staff or externally for key clients or as "gifts" to local disadvantaged organisations.

As an added incentive, we would also provide Council with the opportunity to provide a player to play in the game for Australia. This is a unique experience and could be provided to a key staff member or member of the community that you choose as a thank you for their community involvement. Either way, this is a once in a lifetime opportunity for one lucky person.

As mentioned previously, no event can be held without support from local Council as Presenting Sponsor in the first instance. We would also rely on some local introductions to key stakeholders so we can meet with them and have them support the event as well to cover the substantial costs to stage these events.

The end result is a great community event, key messages delivered in the community by high profile athletes, a boost for local tourism and economy and a great fundraiser for local rugby league and other sporting clubs.

The Proposal

It is proposed that this event be held in **March 2021** with the exact date to be determined in consultation with Council and the local rugby league clubs.

It is proposed that this event be held as a season opener for the year to increase interest in rugby league for the upcoming season and increase player participation numbers for boys, girls, men and women's competitions.

It will also serve as a great fundraiser (as per our event in 2019) to help all clubs locally for the year ahead.

I attach the Presenting Sponsorship Package for Council's consideration for \$20,000 plus GST with the many advertising, branding and community benefits included in same.

I will also attach sample fliers, clothing and advertising from the 2019 event to illustrate the great value and exposure that Council receives for your inclusion.

I look to discussing the event further.

Yours Sincerely

Craig Teevan International Legends of League 0412627497



Bowls Day: Friday

- 1 Team of 3 players, joined by an Australian Legend
- Polo shirts provided for team members
- Beer and soft drink during bowls BBQ lunch provided

Legends Dinner – Friday

- 10 Legends Dinner tickets joined by all Australian Legends
- Complimentary beer, wine, softdrink and Dinner

Legends Match: Saturday

- PA announcements on match day
- Opportunity for signage
- 10 people fully catered for with food and sponsored beverages
- 250 International Legends of League General Admission tickets
- Council to be "tagged' on all radio and television advertising
- Prominent logo positioning on all fliers/posters and newspaper advertising
- Signed Half/Half Event Jersey and signed Australian and Townsville Jersey
- Logo on front of Bowls shirts, Players Team Shirts and Playing jersey
- Logo in all Local Media, Social media forums, Posters and Television
- Opportunity to nominate a player to "play" in the game with Australian legends

Investment: \$20,000 plus GST









LEGENDS OF LEAGUE

FUN FAMILY EVENT

18TH MAY 2019 . ALEC INCH OVAL . MOUNT ISA

GATES OPEN 11:00AM • LEGENDS GAME 7PM

GATE TICKETS - ADULTS \$12 : KIDS \$5 : FAMILY \$25 PRESALE TICKETS AVAILABLE AT

ADULTS \$10: FAMILY \$20 (2 adults & 2 Klds ages 5-12)





MATT BOWEN **CHRIS WALKER** SCOTT HILL NATHAN BLACKLOCK JOHN HOPOATE **NOEL GOLDTHORPE** WILLIE TONGA JOHN DOYLE **BRYAN NIEBLING CRAIG TEEVAN BEN HANNANT TERRY MATTERSON** STU KELLY **KERRY BOUSTEAD CRAIG WILSON** PETER GILL MARK BELLAMY



GAME GATES OPEN @ 11:00AM • LEGENDS GAME 7PM TIME 12:00PM WOMENS A GRADE WANDERERS VS BROTHERS 1:00PM MENS A GRADE **CLONCURRY VS BROTHERS** 2:50PM **MENS A GRADE BLACKSTARS VS WANDERERS** 4:30PM MENS A GRADE TOWNIES VS BOURKETOWN BLACKSTARS VS WANDERERS GOLD 6:10PM 6:10PM U7'S **TOWNIES VS WANDERERS BLUE**

LEGENDS OF LEAGUE GAME 7.00PM

> AUSTRALIAN LEGENDS

MT ISA **ALLSTARS**

SCOTT PRINCE ROBBIE KATTER RUSSELL BAWDEN MICK TULLY **DAVE BARTOLO** DAVID FROG HUDSON **CHARLES HILL** KERROD GIBSON **GAVIN BUNNEY CAMERON CONLAN** SCOTT KYLE **CHRIS THINEE DARREN MUNNS GREG FEITZ** STEVE DAISY **MAL MACRAE REG NARDOO** TONY SCHAFER **ERIC HARRISON KEVIN RICHARDS GREG DEMPSEY BILL KRAUSE DAVID CINDRIC COLIN KENNA** MALCHOLM ARMSTRONG JAMIE SLOAN

COACHES FRANK AND VERN DAISY

Bell & Moir Toyota



Domino's

WADE REMINGTON

MAX SMITH

PAUL HARKIN





































Hosts **Legends Cocktail Party**

Meet all Players 17th May at 6.30pm \$75 per ticket Very Limited Ph: 0425 769 488



ITEM 10.4

TO The Mayor, Deputy Mayor and Councillors

OFFICER Community Development Officer, Promotions and Development

AGENDA 14.10.2020 Council Ordinary Meeting

FOLDER ID 5108

SUBJECT North Queensland Sports Foundation 2020 North Queensland Sportstar Awards - Councillor

Delegation

LOCATION Not Applicable

EXECUTIVE SUMMARY

The North Queensland Sports Foundation (NQSF) have launched the 2020 Sportstar Awards Volunteer Awards, acknowledging the great work of volunteers in the sporting arena. This year's awards opened on 23 September 2020 with Council electing to close local nominations on 19 October 2020 to enable the nominations to be assessed and one nominee per category submitted to NQSF by the closing date of 23 October 2020.

OFFICER'S RECOMMENDATION

<u>THAT</u> Council nominate Cr Peta MacRae and Cr Paul Stretton to assess the local nominations for the 2020 Sportstar Awards Volunteer Awards and select one nominee per category for submission to the North Queensland Sports Foundation.

BUDGET AND RESOURCE IMPLICATIONS

The North Queensland Sportstar Awards are an annual event that forms part of normal duties for the Community Development Officer.

BACKGROUND

The NQSF was established to lead and connect North Queensland communities in supporting healthier and active lifestyles. Council has a 3-year resource and performance agreement with the NQSF, to support Council on events such as the Great Western Games, Move IT NQ program and NQ Sportstar Awards.

The 2020 Sportstar Awards have been modified to celebrate the efforts of our regional volunteers particularly under these trying circumstances, to support a return to sport and active recreation. This years' awards opened on 23 September, with Council having to provide one nominee per category, to the NQSF by 23 October 2020 and winners for the region announced on Friday 6 November 2020. These dates make seeking a Council resolution for the nominees unachievable.

Cr's MacRae and Stretton are already nominated to represent Council on the Great Western Games, operated by the NQSF.

LINK TO CORPORATE PLAN

Priority 1.1 – A healthy and safe community with continually improving access to high quality services with provisions for a safe community.

CONSULTATION (Internal and External)

Discussed with Councillors at the Informal Briefing of 07.10.20

LEGAL CONSIDERATIONS

Nil





POLICY IMPLICATIONS

Nil

RISK IMPLICATIONS

If either of the Councillors have a conflict of interest in relation to a nominee.

ATTACHMENTS

• Nil

REFERENCE DOCUMENT

Promotions and Development

• Nil

Report Prepared by:	Report Authorised by	
Community Development Officer	Director	

07.10.2020 07.10.2020



Executive Services



TO The Mayor, Deputy Mayor and Councillors

OFFICER Community Development Officer, Promotions and Development

AGENDA 14.10.2020 Council Ordinary Meeting

FOLDER ID 5108

SUBJECT North Queensland Sports Foundation MoveIT NQ Program

LOCATION Not Applicable

EXECUTIVE SUMMARY

The North Queensland Sports Foundation (NQSF) have established a partnership with the Western Queensland Primary Health Network (WQPHN), which will allow expansion of the MoveIT NQ project into Mount Isa in 2020/21. The MoveIT program aims to introduce and deliver programs, specifically designed to suit the needs of the Mount Isa community and increase physical activity.

OFFICER'S RECOMMENDATION

<u>THAT</u> Council endorse the provision of free community activities through local providers as part of the "MovelT NQ Mount Isa" program 2020/21, with \$15,000 of funding provided by the North Queensland Sports Foundation towards the program.

BUDGET AND RESOURCE IMPLICATIONS

Council have applied, and been approved for, \$15,000 + GST in funding from the North Queensland Sports Foundation (NQSF) to provide the Move IT NQ Mount Isa program. Council will provide in-kind support for media, promotion and liaison with program providers with the in-kind cost estimated to be approx. \$5000

Currently 3 program providers have been identified, which will be fully covered under the funding by NQSF.

PROPOSED PROGRAM

ACTIVITY	DURATION
Fitness Development	20 weeks – 2 sessions/week
Thai Chi	20 weeks – 1 session/week
Aquarobics	15 weeks – 2 sessions/week

BACKGROUND

The North Queensland Sports Foundation (NQSF) is partnered with 24 Local Government Authorities across North Queensland, with the aim of leading and connecting North Queensland communities and resources to support healthier and active lifestyles. With 64% of adults in North Queensland overweight/obese, driven by a 39.7% inactivity rate, the need for strategies to increase physical activity is imperative.

NQSF has already partnered with the North Queensland Primary Health Network and developed and launched seven customised MovelT programs in Mackay, Whitsunday, Charters Towers, Richmond, Hinchinbrook, Cairns & Douglas during 2019/20.





Based on the success of the North Queensland MoveIT Program, the NQSF has entered into a partnership with the Western Queensland Primary Health Network to develop pilot programs in McKinlay, Cloncurry and Mount Isa.

The program will be monitored continually, with programs adapted to suit the community need. If the objectives of the program are not being met by the providers engaged, alternative providers can be sought, with approval from the NQSF.

Council will work with program providers to promote the program through all avenues of distribution including social media, website and media releases.

LINK TO CORPORATE PLAN

Priority 1.1 A healthy and safe community with continually improving access to high quality services with provisions for a safe community.

CONSULTATION (Internal and External)

Councillors MacRae and Stretton, North Queensland Sports Foundation, local providers.

LEGAL CONSIDERATIONS

Not Applicable

POLICY IMPLICATIONS

Not Applicable

RISK IMPLICATIONS

Injury to persons attending the free activities is possible, therefore program providers will be required to ensure participants are reminded to participate in the activity only if they are safely able to. Program providers will be required to provide council with appropriate insurance and/or qualifications for the program they are providing.

ATTACHMENTS

Nil

Report Prepared by:	Report Authorised by:
Community Development Officer	Director
Promotions and Development	Executive Services
30.09.2020	30.09.2020





TO The Mayor, Deputy Mayor and Councillors
OFFICER Environmental Officer, Environmental Services

AGENDA 14.10.2020 Ordinary Council Meeting

FOLDER ID # 119116

SUBJECT Approval of Environmental Charge Projects for Financial Year 2020/2021

LOCATION Mount Isa Local Government Area

EXECUTIVE SUMMARY

As a part of Council's Environmental Management Plan, the 2020/2021 Annual Implementation Plan for the Environmental Charge and the Environmental Charge Policy, Council is required to undertake Environmental Charge Projects. The Environmental Charge reserve fund will fund these projects and must align with the requirements of the Environmental Charge Policy. For the 2020/2021 financial year, ten (10) Environmental Charge projects have been identified, totalling a budget of \$755,000 to implement all projects this financial year.

OFFICER'S RECOMMENDATION

THAT Council approve the Environmental Charge Projects for the 2020/2021 Financial Year for the total budget of \$755,000 to undertake all projects; and

THAT Council will undertake additional community consultation regarding the relocation of the bat colony.

BUDGET AND RESOURCE IMPLICATIONS

All funds raised from the Environmental Charge are set in a reserve fund. These Environmental Charge funds will be allocated to fund the Environmental Charge Projects that have been adopted that align with Council's Environmental Charge Policy.

BACKGROUND

Mount Isa City Council engaged the services of consultants to undertake the development of an Environmental Management Plan (EMP) for 2020-2025. While developing the plan, community consultation with both external and internal stakeholders was undertaken to identify environmental issues, activities or opportunities for improvements for the Mount Isa area. Five (5) key themes that were identified in this plan included; Natural Environment, Waste Minimisation, Water Resources, Environmental Health and Community Engagement. From these themes, several key priority actions for Council were developed.

Council's Environmental Charge funded the EMP and will fund the Environmental Charge Projects. As such an Annual Implementation Plan was adopted to support the revenue statement for providing guidance of the management of the Environmental Charge funds. As a part of the Annual Implementation Plan, environmental projects for the financial year are to be approved that align with the Environmental Charge Policy requirements and that correlate with the priority actions within the EMP.

As outlined in the Environmental Charge Policy, the Environmental Charge working group had a meeting on the 8th September 2020 to recommend the Environmental Charge Projects for the 2020/2021 financial year. The projects to be implemented in the 2020/2021 financial year are briefly outlined in Table 1 below (the comprehensive outline of projects is attached).





Table 1: Environmental Charge Projects for 2020/2021 Financial Year

Project	Project Name	Estimated Cost (20/21 FY)
1	Little Red Flying-Fox Alternative Roost Site	\$500,000
2	Breakaway Creek Investigation	\$30,000
3	Natural Environment Action 1.06 – Encourage use of indigenous and waterwise plants	\$50,000
4	Waste Minimisation Action 2.03 – Support community education of waste minimisation and recycling	\$5,000
5	Waste Minimisation Action 2.06 – Support community projects to reduce waste	\$50,000
6	Water Resources Action 3.03 – Implement education programs to promote awareness of impacts of pollution/litter in riverine environment.	\$20,000
7	Water Resources Action 3.11 – Develop targeted communication/education to manage community understanding and expectations for water conservation	\$10,000
8	Environmental Health Action 4.02 – Develop and deliver program to educate local business and industry on pollution prevention	\$50,000
9	Environmental Health Action 4.06 – Undertake environmental compliance audit and complete an environmental Aspects and Impacts register for Council operations	\$30,000
10	Community Engagement Action 5.06 – Ensure best practice advice is readily available on Council website and initiate environmental awareness programs	\$10,000
	Total Budget Price	\$755,000

LINK TO CORPORATE PLAN

This proposal links to the corporate plan priorities 4.1, 4.2 and 4.3 which seek to recognise, protect, manage and promote our unique environment to ensure economic, environmental, social and cultural values are developed for long term sustainability.

CONSULTATION (Internal and External)

The Environmental Charge Projects were determined through internal consultation only with the Environmental Services department and the Environmental Charge Working Group as outlined in the Environmental Charge Policy. The projects were created based on the priority actions identified in the EMP which was developed through both internal and external consultation.

LEGAL CONSIDERATIONS

The implementation of the projects will need to take into consideration the requirements of the following:

- Local Government Act 2009
- Local Government Regulation 2012
- Environmental Protection Act 1994
- Council's Environmental Management Plan
- Council's Corporate Plan

POLICY IMPLICATIONS

By implementing the projects, Council is complying with the Environmental Charge Policy for projects funded by the charge.





RISK IMPLICATIONS

By implementing the Environmental Charge Projects, Council can mitigate the potential risk of the community being unsatisfied with how the fees they are being charged are spent.

Council is also obligated to comply with the corporate plan priorities as listed above and the Environmental Charge Policy. As this charge is levied as a separate charge, the funds can only be used for the projects that align with the Environmental Charges Policy requirements.

ATTACHMENTS

Comprehensive Outline of Environmental Projects for 2020/2021 Financial Year

REFERENCE DOCUMENTS

- Environmental Charge Policy
- Environmental Management Plan 2020-2025
- '2020/21 Annual Implementation Plan for Environmental Charge' Officers Report

Report Prepared by:	Report Authorised by:
Environmental Services Department	Chief Executive Officer
30/09/2020	30/09/2020



Comprehensive Outline of Environmental Charge Projects for 2020/2021 Financial Year

Table 1: Environmental Charge Projects

Number	Project	Project Outline	Project Actions	Estimated Cost (20/21 FY)
1	Little Red Flying-Fox Alternative Roost Site	The Little Red Flying Fox (LRFF) project has been underway since 2019 and a feasibility study for an alternative roost site has been conducted by consultants. A Little Red Flying Fox Management Plan will be considered by Council for the development of an alternative roost site and the active relocation of the LRFF colony once the site is established. The overall funding for this project is \$600,000. \$100,000 of this is from a state government grant that covers a 2- year duration.	The next step for this project, subject to Council approval, will be to begin developing the alternative roost site on the recommended lot. The initial stages for this, to be completed in the 20/21 FY, will include:	\$500,000
2	Breakaway Creek Investigation	This project is already underway and involves engaging a consultant to investigate the cause of water flowing through Breakaway Creek from an unknown source located somewhere near Abel Smith Parade. A preferred tenderer has been chosen to undertake this investigation.	 Consultants will conduct a site visit for a field investigation along with laboratory testing Analyses of laboratory results and field investigation to establish the likely source of the water (e.g. pool backwash water, swimming pool leakage, infrastructure). Once the source has been determined, any necessary remediation steps for the area will be identified and implemented. 	\$30,000 Further expenses may include laboratory testing costs and remediation costs following identification of the water source.

Table 2: Environmental Charge Projects based on Priority Actions from Environmental Management Plan

Number	Action Number	Priority Action	Project Actions	Estimated Cost for 20/21 FY
3	Natural Environment Action 1.06	Encourage the use of indigenous and waterwise plants by individuals and businesses within the community.	1. A 'free plant' event will be held where each household is able to collect 2 indigenous plants provided for free by the Council nursery. There will be multiple collection days available. • These plants will be aimed at greening backyards and are not to be planted on the roadside verge.	\$50,000
	Natural Environment Action 1.10	Manage human-wildlife conflict and promote co-existence, particularly with transient Little Red Flying-Fox colonies.	1. This is being actioned through the Little Red Flying-Fox Alternative Roost Site Project that is already underway (Table 1, Number 1).	N/A
4	Waste Minimisation Action 2.03	Support community education of waste minimisation and recycling, particularly around kerbside recycling.	1. As kerbside recycling is not set to be implemented this FY, this community education program will focus on what can/cannot be accepted at the Mount Isa Waste Management Facility. Including what can be placed into wheelie bins, and what recycling services are available at the Transfer station 2. Environmental Services department will partner with the Waste Management and Promotion & Development teams to deliver a targeted community education campaign around this.	\$5,000

Number	Action Number	Priority Action	Project Actions	Estimated Cost for 20/21 FY
			Information sheets will be developed with this information and will be made available on the Council website.	
5	Waste Minimisation Action 2.06	Support community projects to reduce waste through Community Gardens, composting projects, "green Living" grants and subsidies.	1. Conduct a feasibility study of Council land for areas suitable for establishing a community garden. • Charlie Steene Park in Pioneer has previously been identified as an area where there is community interest in establishing a garden. • Development & Land Use have been approached by community members regarding this area and have developed a concept diagram. 2. If a feasible area is found, Council will fund and facilitate the establishment of a community garden. This may include: • Garden beds, soil, plants, gardening equipment, garden shed, compost facility and irrigation line • Any other necessary facilities	\$50,000
6	Water Resources Action 3.03	Implement education programs to promote awareness of the impacts of pollution and litter in the riverine environment.	This project will aim to stop pollution and litter from going into waterways. Collaborate with Mount Isa Water Board to	\$20,000

Number	Action Number	Priority Action	Project Actions	Estimated Cost for
			investigate options for preventing pollution/litter in riverways leading to Lake Moondarra. • This will be an initial step towards a future project under the Environmental Management Plan Priority Action 3.07 – implementation of Gross Pollutant Traps 3. Investigate opportunities to partner with Indigenous groups e.g. possibly engaging a part-time Community Ranger to liaise with Indigenous groups who gather on the riverbanks 4. This priority action will be an ongoing project over 2020-2025	20/21 FY
7	Water Resources Action 3.11	Develop a targeted communication/education plan to manage community understanding and expectations around water conservation.	1. In collaboration with the Mount Isa Water Board, an education project will be developed by the Environmental Services team to be delivered to the community. The previous "waterwise campaign" that was delivered by Council will be used to inform this new campaign. 2. Promotions & Development team in Council will be liaised with to deliver this information to the community via social media and other outlets. 3. Physical signs with water conservation messages will be placed around Mount Isa in strategic	\$10,000

Number	Action Number	Priority Action Project Actions		Estimated Cost for 20/21 FY
			locations for high visibility.	
8	Environmental Health Action 4.02	Develop and deliver program to educate local business and industry on pollution prevention (target stormwater management and the protection of R48 Reserve, including Lake Moondarra).	1. As outlined in Action 5.06 below, fact sheets will be developed with best practice advice on topics including pollution prevention. This information will be promoted on social media and be provided to strategic businesses identified by the Environmental Services teams. E.g. Send information sheet on correct paint disposal methods to all painters in the area.	\$50,000
			2. There has been interest in increasing services at the Waste Management Facility to provide a central collection point for liquid wastes (oil and paint products) to then be removed by a contractor. This will be scoped out as a possible joint project with the Waste Management team.	
9	Environmental Health Action 4.06	Undertake an environmental compliance audit and complete an environmental Aspects and Impacts register for Council operations including the Civic Centre, Depot, Refuse Tip, Wastewater Treatment Plant, Aquatic Centre and parks and gardens.	1. Internal Environmental Audit project is already underway. This involves an audit of Council facilities – Mount Isa and Camooweal Landfills, Pump Stations 1, 4 and 18 and Mount Isa and Camooweal Sewage Treatment Plants against Environmental Authority conditions and the Concrete Batch Plant and Motor Vehicle Workshop	\$30,000 (cost is dependent on if external consultants are required)

Number	Action Number	Priority Action	Project Actions	Estimated Cost for 20/21 FY
			against relevant Codes of Practice. 2. A template Aspects and Impacts register was received from consultants as part of the Environmental Management Plan. This will be completed this year by either the Environmental Services department or by external consultants.	
10	Community Engagement Action 5.06	Ensure best practice advice is readily available on the Council website and environmental awareness programs are initiated by Council.	1. The Environmental Services department will update the Council website with best-practice information on various topics. Top priority topics will be identified (e.g. correct methods to dispose of prescribed water contaminants) and a short write up of easy-to-understand, best practice advice, will be added to the website. 2. This information will also be available in a fact sheet format to be provided to individuals and businesses that are identified as potentially at risk for causing environmental harm. 3. The aim for this project will be to raise awareness, particularly focusing on reoccurring issues such as disposal of paint products and waste oil.	\$10,000

CORPORATE & FINANCIAL SERVICES MONTHLY REPORT

Submitted by Manager Corporate & Financial Services

MagiQ Folder ID: 18807



September 2020

ITEM 12.

EXECUTIVE SUMMARY

In accordance with the requirements of the Local Government Regulation, Council presents a report on the financial operations for the year to date.

The September result is a surplus YTD of \$12.2M comprising an operating surplus of \$7.4M and capital grants received of \$4.8M.

VARIANCES AND ITEMS OF SIGNIFICANCE

In accordance with Section 204 of the Local Government Regulation 2012, a financial report summarising Council's actual performance against budgeted performance must be provided to Council.

Revenue and Expenditure

Revenue and Expenditure Summary as at 30 September 2020

	YTD Actual	YTD Actual	YTD Budget	Budget	
	30 Sept 19 \$'000	30 Sept 20 \$'000	30 Sept 20 \$'000	Full Year \$'000	YTD %
Operating Revenues	22,984	24,014	16,808	67,234	143%
Operating Expenses	15,048	16,570	17,472	69,890	95%
OPERATING RESULT	7,937	7,444	(664)	(2,656)	
Capital Grants Subsidies	530	4,769	4,024	16,095	119%
Developers Contributions	0	0	1	5	-%
TOTAL	8,467	12,213	3,361	13,444	

Council's operating revenue is favourable to budget mainly due to rates and charges **Operating Revenue** being raised in September for the six months (July to December).

Operating Expenses Operating expenses are favourable to budget for the year to date. Expenditure items include the usual operating components incurred at this time of year - salaries and

wages, depreciation, insurances and water charges.

Capital Grants The register of grants is being updated to ensure specific conditions and restrictions

on each are observed which is due to the new Accounting Standard relating to

Grants.

Key Target Dates for audit and the End of Financial Year – 2019/20

- 24th Aug 2020 Draft Accounts (date met)
- 7th Sept 2020 External Auditors on site (date met)
- 12th Oct 2020 MICC Audit Committee and Clearance Final Audited Statements signed by QAO

Finance Monthly Report

CORPORATE & FINANCIAL SERVICES MONTHLY REPORT

Submitted by Philip Mason - Manager Corporate & Financial Services MagiQ Folder ID: 18807



Capital

Capital Summary as at 30 September 2020

	30 Sept 19 \$'000	30 Sept 20 \$'000	Full Year \$'000	YTD %
Facilities and Land	901	353	14,087	3%
Roads and Road Drainage	2,846	269	4,957	5%
Water and Sewer	145	368	7,209	5%
Other Fixed Assets	24	40	3,155	1%
TOTAL	3,916	1,030	29,408	4%

Note – September 2019 results have been included as a comparative.

The rate of capital spending has increased in September. The major projects budget will be reviewed as part of the November budget review process.

At this stage, the program needs to escalate substantially to achieve the projected \$29.4M expenditure.

Rates

Outstanding Aged Rates Balance as at 30 September 2020

<u> </u>					
366	181 - 365	31 - 180	Jan-30	Current	
Days	Days	Days	Days	Not Yet	Total
Arrears	Arrears	Arrears	Arrears	Due	
\$'000	\$'000	\$'000	\$'000	\$'000	\$'000
3,045	976	2,767	45	32	6,865
' '		,			
3,029	1,028		48	2,214	8,357
	Days Arrears \$'000	Days Days Arrears Arrears \$'000 \$'000	Days Days Days Arrears Arrears Arrears \$'000 \$'000 \$'000	DaysDaysDaysArrearsArrearsArrears\$'000\$'000\$'000	DaysDaysDaysNot YetArrearsArrearsArrearsArrearsDue\$'000\$'000\$'000\$'000

Note: excludes prepayments of \$239K

- o Rates Notices for all residential and non-residential properties have been issued 21 September 2020 due on the 22 October 2020.
- Council have issued 6 Tip Tokens for this year effective 1 November 2020 to 31 October 2021 and were included as inserts to all residential properties Rates Notices.
- Water Consumption Notices that were issued on 10 August 2020 were due on 10 September 2020
- o Currently there are 131 rate payers that are on payment arrangement plans.

Other Debtors

Aged Debtors Report as at 30 September 2020

Month FY20/21	90 Days \$'000	60 Days \$'000	30 Days \$'000	Current \$'000	TOTAL \$'000
July 2020	82	65	132	0	279
Aug 2020	81	3	15	319	418
Sept 2020	83	6	50	114	254

 Environmental Health, ERA, Food Licenses, Horse Paddocks Annual invoices and Permits renewal have been issued in August.

Finance Monthly Report Page 2/3

CORPORATE & FINANCIAL SERVICES MONTHLY REPORT

Submitted by Philip Mason - Manager Corporate & Financial Services MagiQ Folder ID: 18807



QTC Loan Balances

 Council loan balances are paid every quarter and balances will reduce on a quarterly basis once repayments are made. Interest is also paid every quarter therefore does not add to the loan balance. Last quarter balance \$22.5M.

QTC Loans as at 30 September 2020

Description	Loans Month/Year Start	Original Principal \$'000	Loan Balances \$'000	Interest Rate	Final Payment Due
Healey Heights development, Roads, Water and Sewer works	Mar-09	7,000	4,296	7.28%	15/06/2029
Roads, water and sewer works	Dec-09	5,000	3,216	6.39%	15/06/2030
Sewer upgrade	Dec-10	5,875	3,218	6.30%	15/12/2028
Sewer upgrade	Sep-11	5,000	3,504	4.89%	15/06/2032
Sewer upgrade	Sep-12	5,000	3,694	5.06%	15/12/2032
Sewer upgrade	Sep-13	5,000	3,852	4.32%	15/03/2034

30 DAY CASH ANALYSIS	\$'000
Cash at Bank – 30th September 2020	48,857
Total Cash Restrictions	(47,377)
TOTAL UNRESTRICTED CASH	1,480

COMING UP

- Finalisation of 2019/20 Financial year accounts and external audit currently underway, completion on 12 October 2020.
- The budget review process will commence in early November and will incorporate any adjustments identified in the current 6 months.

Finance Monthly Report

MOUNT ISA CITY COUNCIL Statement of Income and Expenses For the year ended 30 June 2021

	Actuals 30 Sept 2020	Full Year Budget	YTD %
Operating Revenue			
Rates and Charges			
General Rates	7,620,811	15,050,000	51%
Water Access Charge	4,988,444	10,200,000	49%
Water Consumption Charges	2,708,163	5,829,000	46%
Sewerage Rates	3,606,181	7,197,000	50%
Garbage Rates	1,961,803	3,913,000	50%
Environment Charge	213,897	418,000	51%
Less: Concessions	(57,657)	(124,000)	46%
	21,041,643	42,483,000	50%
Fees and Charges	697,421	3,303,000	21%
Contract Works	527,561	6,500,000	8%
Interest	216,620	1,310,000	17%
Grants and Subsides	915,643	6,748,000	14%
Other	615,138	6,890,000	9%
Total Operating Revenues	24,014,026	67,234,000	36%
Operating Expenditure			
Corporate Governance	749,500	3,148,000	24%
Administration Expenses	1,443,979	5,712,950	25%
Community Services Costs	1,555,337	6,956,500	22%
Technical Services/Roads	1,285,915	6,760,000	19%
Water	3,580,743	13,150,000	27%
Sewerage	435,221	1,513,000	29%
Recoverable Works Costs	1,289,279	6,425,000	20%
Environmental Costs	2,057,622	8,833,250	23%
Finance Costs	326,104	1,256,000	26%
Other Expenses	342,459	2,013,041	17%
Depreciation	3,504,223	14,121,900	25%
	16,570,380	69,889,641	24%
OPERATING CAPABILITY BEFORE CAPITAL	7,443,646	(2,655,641)	-280%
Capital Items			
Capital Grants, and Subsidies	4,768,812	16,095,000	30%
Developers Contributions	0	5,000	
NET SURPLUS(DEFICIT)	12,212,458	13,444,359	

MOUNT ISA CITY COUNCIL

Balance Sheet

For the year ended 30 June 2021

	Actuals 30 Sept 2020	Full Year Budget
Current Assets		
Cash and cash equivalents	48,857,245	49,539,014
Rates Receivable	25,561,127	4,445,019
Trade and other receivables	(51,797)	2,067,710
Inventories	326,379	3,070,209
	74,692,955	59,121,952
Non-current assets classified as held for sale	2,687,950	0
Total current assets	77,380,905	59,121,952
Non-Current Assets		
Property, plant and equipment	388,921,315	425,495,910
Capital works in progress	20,834,696	5,104,121
Total Non-Current Assets	409,756,012	430,600,031
TOTAL ASSETS	487,136,917	489,721,983
Current Liabilities		
Trade and other payables	1,800,822	4,432,426
Annual Leave Payable	1,288,102	1,090,266
Interest bearing liabilities	(1,171)	1,547,845
Provisions - Long Service Leave	78,704	200,000
Total Current Liabilities	3,166,457	7,270,537
Non-current Liabilities		
Annual Leave Payable	470,055	470,055
Interest bearing liabilities	22,162,691	20,558,683
Provisions - Long Service Leave	1,298,628	1,460,039
Total non-current liabilities	23,931,374	22,488,777
TOTAL LIABILITIES	27,097,831	29,759,314
NET COMMUNITY ASSETS	460,039,085	459,962,669
Community Equity	400,000,000	433,302,003
City Capital	201,425,409	217,409,783
Asset Revaluation Reserve	219,988,768	220,086,624
Accumulated Surplus/(Deficiency)	27,112,517	8,112,813
Other Reserves	11,512,391	14,353,449
TOTAL COMMUNITY EQUITY	460,039,085	459,962,669

MOUNT ISA CITY COUNCIL Cash Flows Statement

For the year ended 30 June 2021

	Actuals 30 Sept 2020	Full Year Budget
Cash flows from operating activities:		= = = = = = = = = = = = = = = = = = = =
Receipts from customers	2,312,236	56,633,000
Net Rates & Charges	2,396,001	0
Contract Works - Receipts	473,759	0
Contract Works- Payments to suppliers & employees	(426,579)	0
Payments to suppliers and employees	(11,951,233)	(52,521,741)
	(7,195,817)	4,111,259
Interest received	216,620	1,310,000
Non capital grants and contributions	1,040,643	6,748,000
Flood Damage Expenditure	(1,245,985)	0,748,000
Borrowing costs	(326,104)	(1,256,000)
Net cash inflow (outflow) from operating activities	(6,988,301)	10,913,259
Net cash filliow (outflow) from operating activities	(0,988,301)	10,313,233
Cash flows from investing activities:		
Payments for property, plant and equipment	(1,045,263)	(23,526,400)
Proceeds from sale of property, plant and equipment	0	600,000
Movement in Investments	(720)	0
Grants, subsidies, contributions and donations	4,768,812	16,100,000
Net cash inflow (outflow) from investing activities	3,722,829	(6,826,400)
Cash flows from financing activities		
Repayment of borrowings	(374,849)	(1,547,845)
Net cash inflow (outflow) from financing activities	(374,849)	(1,547,845)
Net increase (decrease) in cash held	(3,640,321)	2,539,014
Cash at beginning of reporting period	52,497,566	47,000,000
Cash at end of reporting period	48,857,245	49,539,014



Capital Summary Report	Month	Financial Year
	Sep-20	2020-2021

1.0 Capital Summary - Facilities &	Land						
Asset Category	Original Council Contribution (YTD)	Original External Funding (YTD)	Original Approved Budget (YTD)	Sep-20 Month Actual	Expenditure (YTD)	% Spent of Original Approved Budget	Current Proposed Budget (YTD)
Cemeteries	-	70,796	70,796	48,108	117,847	166%	175,326
Commercial / Residential Facilities (Camooweal)	-	-	-	4,555	12,049	0%	909,519
Commercial / Residential Facilities (Mount Isa)	3,684,040	5,155,662	8,839,702	84,855	208,668	2%	8,810,229
Parks and Open Spaces	1,407,500	3,458,750	4,866,250	5,604	14,575	0%	4,726,992
Sub Total	5,091,540	8,685,208	13,776,748	143,123	353,139	3%	14,622,066

2.0 Capital Summary - Road & Ro Asset Category	Original Council Contribution (YTD)	Original External Funding (YTD)	Original Approved Budget (YTD)	Sep-20 Month Actual	Expenditure (YTD)	% Spent of Original Approved Budget	Current Proposed Budget (YTD)
Mount Isa Urban Roads	1,056,000	1,111,000	2,167,000	72,349	74,973	3%	2,560,900
Rural Roads	884,000	1,337,950	2,221,950	30,119	185,217	8%	2,391,420
Transport Structures	484,000	64,000	548,000	8,235	8,388	2%	578,000
Sub Total	2,424,000	2,512,950	4,936,950	110,703	268,578	5%	5,530,320

3.0 Capital Summary - Water & Sewer								
Asset Category	Original Council Contribution (YTD)	Original External Funding (YTD)	Original Approved Budget (YTD)	Sep-20 Month Actual	Expenditure (YTD)	% Spent of Original Approved Budget	Current Proposed Budget (YTD)	
Mount Isa Sewer Pump Stations	140,000	-	140,000	-	3,435	2%	172,150	
Sewerage and Stormwater Catchment Reticulation	450,000	-	450,000	-	140	0%	450,000	
Standpipes	30,000	-	30,000	-	-	0%	30,000	
Supply Facilities	60,000	-	60,000	-	-	0%	60,000	
Treatment Plant	-	489,850	489,850	-	-	0%	140,000	
Water Reservoirs	-	850,000	850,000	8,635	9,223	1%	950,000	
Water Reticulation	1,579,574	3,346,721	4,926,295	220,586	338,186	7%	5,224,464	
Water Tanks	125,000	-	125,000	11,917	16,917	14%	125,000	
Sub Total	2,384,574	4,686,571	7,071,145	241,138	367,900	5%	7,151,614	

4.0 Capital Summary - Other Fixed	d Assets						
Asset Category	Original Council Contribution (YTD)	Original External Funding (YTD)	Original Approved Budget (YTD)	Sep-20 Month Actual	Expenditure (YTD)	% Spent of Original Approved Budget	Current Proposed Budget (YTD)
Disaster Management	50,000	-	50,000	-	-	0%	50,000
Discretionary	1,070,000	-	1,070,000	-	-	0%	1,531,939
Events/Tourism	25,000	-	25,000	-	-	0%	25,000
Facility Planning	50,000	75,000	125,000	2,760	2,960	2%	125,000
IT/ Communications/ Security	220,000	60,000	280,000	5,396	18,381	7%	447,625
Mobile Plant	2,000,000	-	2,000,000	19,000	19,000	1%	2,019,000
Tourism	-	75,000	75,000	140	140	0%	75,000
Sub Total	3,415,000	210,000	3,625,000	27,296	40,481	1%	4,273,564

Grand Total	13,315,114	16,094,729	29,409,843	\$ 522,259	1,030,098	4%	31,577,564
-------------	------------	------------	------------	------------	-----------	----	------------



Capital Detailed Report	Month	Financial Year
	Sep-20	2020-2021

2020/2021

Ref#	Job Cost	Project Description	Original Council Contribution (YTD)	Original External Funding Amount (YTD)	Original Approved Budget (YTD)	Sep-20 Month Actual	Expenditure (YTD)	% Spent of Original Approved Budget	Current Proposed Budget (YTD)
Deve	lopment &	Planning	50,000	75,000	125,000	2,760	2,960	2%	125,000
Facil	ity Plannin	g	50,000	75,000	125,000	2,760	2,960	2%	125,000
15	1000-4730	Outback at Isa Masterplan	-	75,000	75,000	2,760	2,960	4%	75,000
58	1000-2058	Library Master Plan	50,000	-	50,000	-	-	0%	50,000
Facil	ities & Lan	d	5,091,540	8,685,208	13,776,748	143,123	353,139	3%	14,622,066
Cem	eteries		-	70,796	70,796	48,108	117,847	166%	175,326
36	1000-3711	Works for Queensland - Cemetery Upgrades Stage 2	-	70,796	70,796	48,108	117,847	166%	142,363
C03	1000-3715	Cemetery Access Internal Rds	-	-	-	-	-	0%	32,963
C28	1000-3730	Resurfacing Conventional Section with 20mm stone	-	-	-	-	-	0%	-
Com	mercial / Re	esidential Facilities (Camooweal)	-	-		4,555	12,049	0%	909,519
87	1000-2245	Camooweal Hall Floor Refurbishment	-	-		4,555	12,049	0%	400,000
89	TBD	Camooweal Facilities Refurbishment/Upgrades	-	-	-	-	-	0%	509,519
Com	mercial / Re	esidential Facilities (Mount Isa)	3,684,040	5,155,662	8,839,702	84,855	208,668	2%	8,810,229
18	1000-2018	Mount Isa City Council Recycling Initiative - Transport Recycling	66,752	248,529	315,281	-	-	0%	-
34	1000-9261	Works for Queensland - Waste Management Facility Tip Shop	-	695,076	695,076	-	-	0%	695,076
42	1000-9272	Works for Queensland - Waste Management Facility Environmental Evaluation of Landfill site (data from ground water & Install test bores)	-	250,000	250,000	0	29,131	12%	250,000
59	1000-2059	Stormwater diversion as per Environmental Management Plan	275,000	-	275,000	-	-	0%	275,000
60	1000-2060	Buchanan Park Infastructure Assessments & Master Plan	200,000	-	200,000	-	-	0%	200,000
62	1000-2062	Civic Centre Urgent remediation works - UNALLOCATED	700,000	-	700,000	-	-	0%	450,000
63	1000-2063	Outback at Isa Urgent remediation works	200,000	-	200,000	-	-	0%	200,000
64	1000-2064	Buchanan Park Urgent remediation works & Rodeo Preparation	300,000	-	300,000	-	-	0%	300,000
69	1000-9273	Feasibility Study & Business Case for Recycling	150,000	-	150,000	10,257	15,757	11%	150,000



Ref #	Job Cost	Project Description	Original Council Contribution (YTD)	Original External Funding Amount (YTD)	Original Approved Budget (YTD)	Sep-20 Month Actual	Expenditure (YTD)	% Spent of Original Approved Budget	Current Proposed Budget (YTD)
		Mount Isa City Council Recycling Initiative	1,792,288	3,962,057	5,754,345	-	-	0%	5,754,345
62A	1000-3527	Civic Centre - Refurbish / repair copper doors in Civic front and back	-	-		43,400	43,400	0%	100,000
62B	1000-3530	Civic Centre - Ceiling Repair (Soffit)	-	-	-	400	800	0%	150,000
		Waste Transfer Station Design & Engineering	-	-	-	-	13,900	0%	70,000
C21	1000-2189	Animal Management Facility Administration Building	-	-		1	73	0%	1,000
C22	1000-4727	O@I - Purchase & Install Temporary Toilet - \$17,000 O@I - Refurbish Ablution Facility - \$10,000 O@I - Construct/Modify Entrance Pathway - \$7,200	-	-		9,540	9,540	0%	-
C23	1000-4720	Upgrade of Riversleigh Interpretive Centre	-	-	-	2,838	77,593	0%	74,755
C24	1000-4729	Riversleigh-Repair/Roof/Ceiling	-	-	-	-	-	0%	-
C25	1000-8150	Security System - Animal Management Building	-	-	-	18,420	18,420	0%	-
C26	1000-3532	Buchanan Park Shade Cover Replacement	-	-	-	ı	-	0%	-
C27	1000-3723	Dust monitors and landfill gas units	-	-	-	-	54	0%	54
C01	1000-2226	35-37 Miles Street (Former Harvey Normans building) - Demolition	-	-	1	-	-	0%	-
C02	1000-3610	Upgrade Town Pool Facility Exterior Fencing	-	-	-	-	-	0%	40,000
C07	1000-4722	O@I - Replace Café Ceiling and install a/c and repair sufeits	-	-	-	•	-	0%	100,000
Parks	and Open	Spaces	1,407,500	3,458,750	4,866,250	5,604	14,575	0%	4,726,992
1		Gallipoli Park Pump Track and Multiuse Court	-	895,000	895,000	-	-	0%	895,000
5	1000-3738	Family Fun Precinct Upgrade– Stage 2 2019-2020	677,500	1,878,250	2,555,750	925	1,253	0%	2,555,750
12	1000-2012	Relocation of Bat Roosting Site	400,000	100,000	500,000		-	0%	500,000
35	1000-3732	Works for Queensland - Medians, Parks & Open Spaces Upgrades Markham Valley Rd Nature strip upgrade including footpath	-	235,424	235,424	4,680	11,755	5%	270,143



Ref #	Job Cost	Project Description	Original Council Contribution (YTD)	Original External Funding Amount (YTD)	Original Approved Budget (YTD)	Sep-20 Month Actual	Expenditure (YTD)	% Spent of Original Approved Budget	Current Proposed Budget (YTD)
37	1000-2037	Works for Queensland - Medians, Parks & Open Spaces Upgrades Mount Isa Welcome Signs Refurbishment & Town Entry Beautification	-	135,000	135,000	-	-	0%	-
38	1000-3736	Works for Queensland - Medians, Parks & Open Spaces Upgrades City Lookout Upgrade	-	145,076	145,076	-	-	0%	145,076
39	1000-2039	Works for Queensland - Medians, Parks & Open Spaces Upgrades Tharrapatha Way Signs	-	20,000	20,000	-	-	0%	-
40	1000-2040	Works for Queensland - Medians, Parks & Open Spaces Upgrades Mood Lighting CBD Trees (2019/20)	-	50,000	50,000	-	-	0%	50,000
43	1000-3756	Refurbish Irrigation & Plant Beds - CBD Area Annual Renewal	90,000	-	90,000	•	-	0%	90,000
61	1000-2061	Camooweal Horse Paddocks (Lot 13 & 14 RP713679, Lot 1 RP711483	150,000	-	150,000	-	-	0%	150,000
68	1000-2068	Mount Isa Council Horse Paddock Laneways Signage	20,000	-	20,000	-	-	0%	-
75	1000-4206	Develop the Patch at Horse Paddocks	70,000	-	70,000	-	-	0%	70,000
C04	1000-3737	Captain James Cook Oval & Sunset Oval Sports Lighting	-	-	-	-	367	0%	303
C05	1000-3748	4 Shade Structures (2 Sunset Oval, 2 Captain Cook)	-	-	-	-	1,199	0%	720
Gene	eral		50,000	75,000	125,000	140	140	0%	125,000
Disas	ster Manag		50,000	•	50,000	•	-	0%	50,000
85 Touri		Disaster Preparedness and DR/BCP	50,000	75,000	50,000 75,000	140	140	0%	50,000 75,000
16		Outback Self-guided itinerary walking trails for bird watchers and hikers	-	75,000	75,000	140	140	0%	75,000
Road	ls & Road D	Prainage	2,424,000	2,512,950	4,936,950	110,703	268,578	5%	5,530,320
Mour	nt Isa Urbar		1,056,000	1,111,000	2,167,000	72,349	74,973	3%	2,560,900
3	1000-5308	Pamela/Deighton/Isa Street Intersection Redevelopment	150,000	250,000	400,000	-	-	0%	400,000
4	1000-2004	Pamela/Trainor Street Intersection Redevelopment	-	100,000	100,000	•	-	0%	100,000
23	1000-5251	R2R 2019-2024 Joan St Pave Rehab (East St – Spence St)	-	94,000	94,000	-	-	0%	94,000



D (//		In		0		0 00	-		•
Ref #	Job Cost	Project Description	Original Council Contribution (YTD)	Original External Funding Amount (YTD)	Original Approved Budget (YTD)	Sep-20 Month Actual	Expenditure (YTD)	% Spent of Original Approved Budget	Current Proposed Budget (YTD)
24	1000-5252	R2R 2019-2024 Goroka St (Barkly Hwy – Erap St)	-	120,000	120,000	-	-	0%	120,000
25	1000-5011	R2R 2019-2024 East St (North of Marian St) Asphalt Overlay	-	200,000	200,000	-	-	0%	200,000
26	1000-5076	R2R 2019-2024 Death Adder Gully Culverts (4th Ave) - Guard rails, Rails, road drainage and deck replacement	-	90,000	90,000	-		0%	90,000
27	1000-2027	Tarakan St & Salamaua St (Markham Valley Rd to Markham Valley Rd)	-	188,000	188,000	-		0%	188,000
28	1000-2028	R2R 2019-2024 Dalton Cres F(Noakes Ave to Cul- de- sac)	-	69,000	69,000	-	-	0%	69,000
49	1000-5260	Ancillary Pavement Repairs	80,000	-	80,000	-	2,250	3%	80,000
50	1000-5301	City Street Reseal Program	346,000	-	346,000	905	905	0%	346,000
52	1000-5005	Ancillary Drainage Works (Undetermined Kerb Inlet Extensions, M/H and Pipe Repairs etc)	80,000	-	80,000	-	0	0%	80,000
67	1000-5309	Traders Way/ Sunset Drive Intersection	400,000	-	400,000	-	-	0%	400,000
C13	1000-5505	Moondarra Drive, Mount Isa - Moondarra Drive (LHS & RHS) Shoulders between Chainages 3.3km & 5.07km.	-	-	-	-		0%	230,000
C14	1000-5587	Camooweal/ Mary Street Intersection (Roundabout)	-	-	-	-	-	0%	20,000
C09	1000-5096	Isa St Rebuild (Including Approaches & Services Upgrade)	-	-	-	71,444	71,818	0%	143,900
Rura	I Roads		884,000	1,337,950	2,221,950	30,119	185,217	8%	2,391,420
2		Lake Julius Road	24,000	516,159	540,159	11,174	11,174	2%	540,159
19	1000-5581	R2R 2019-2024 Camooweal Streets Pav. Rehab and Widening - Francis St (Austral - Morrison) (400m x 15 wide)	-	191,791	191,791	-	-	0%	191,791
20	1000-5574	R2R 2019-2024 Kajabbi Road - Formation/Drainage/Floodways & Signage (75Km)	-	110,000	110,000	-	-	0%	110,000
21	1000-5576	R2R 2019-2024 Mount Oxide - Formation/Drainage /floodways full length of 47Km	-	70,000	70,000	-	-	0%	70,000
21	1000-5576	R2R 2019-2024 Mount Oxide - Formation/Drainage	-	70,000	70,000	-		-	- 0%



Ref #	Job Cost	Project Description	Original Council	Original External	Original Approved	Sep-20 Month	Expenditure (YTD)	% Spent of Original	Current Proposed
			Contribution (YTD)	Funding Amount (YTD)	Budget (YTD)	Actual		Approved Budget	Budget (YTD)
22	1000-2022	R2R 2019-2024 Gunpowder Road - Road User Agreement Works - Road	-	90,000	90,000	-	-	0%	90,000
29	1000-5528	TIDS 2019-2024 Gunpowder Rd - Formation, drainage, resheet	60,000	60,000	120,000	-	-	0%	120,000
30	1000-5532	TIDS 2019-2024 Riversleigh Rd - Formation Work (30km of 59.7Km)	75,000	75,000	150,000	-	-	0%	150,000
31	1000-5525	TIDS 2019-2024 Julius Rd - Formation/Drainage/Causeway for 37km of total 59.7Km	50,000	50,000	100,000	18,945	18,945	19%	100,000
32	1000-2032	TIDS 2019-2024 Moondarra Dr - Shoulder Clearing and Reinstatement (11.2Km) plus reseal of 3km section of existing seal	85,000	85,000	170,000	•		0%	170,000
33	1000-5506	TIDS 2019-2024 Old Maydowns Rd (Formation/ Drainage for full length of 86Km)	90,000	90,000	180,000	•	2,325	1%	180,000
45	1000-2045	Rural Roads Refurbishment Program	500,000	-	500,000	-	-	0%	500,000
C15	1000-5592	Duchess Rd – Formation & Realignments of sharp curves of 9.5Km.	-	-	•	1	-	0%	-
C08	1000-5036	R2R 2019-2024 Thorntonia Yelvertoft Road (rural road) - 5km length from ch17 to ch22 km heading north from the Bar	-	-	-	-	152,774	0%	169,470
Trans	sport Struc	tures	484,000	64,000	548,000	8,235	8,388	2%	578,000
17	1000-4285	Principal Cycle Network Program Transfield Ave Cycle Path (Design & Construct)	64,000	64,000	128,000	5,165	5,165	4%	128,000
46	1000-5212	Water Blast/Vac CBD footpaths and reseal	80,000	-	80,000	-	153	0%	80,000
47	1000-4773	Footpath replacement Program Sunset Bridge Rails & Footpath	100,000	-	100,000	-	-	0%	100,000
48	1000-2048	Footpath replacement Program Tactile Replacement Through CBD Area	25,000	-	25,000	-	-	0%	25,000
51	1000-5048	Street Sign Replacement Program	10,000	-	10,000	-	-	0%	10,000
83	1000-2083	Principal Cycle Network Program Thomson Road PCNP Construction Stage 2	105,000	-	105,000	-	-	0%	105,000



Ref #	Job Cost	Project Description	Original Council Contribution (YTD)	Original External Funding Amount (YTD)	Original Approved Budget (YTD)	Sep-20 Month Actual	Expenditure (YTD)	% Spent of Original Approved Budget	Current Proposed Budget (YTD)
84	1000-2084	Principal Cycle Network Program Twenty Third Avenue PCNP Construction	100,000	-	100,000	-	-	0%	100,000
C12	1000-5256	PCNP (Barkly Highway - Isa St to Milne Bay)DESIGN ONLY	-	-	-	3,071	3,071	0%	30,000
Sewe	erage		590,000	489,850	1,079,850	-	3,574	0%	762,150
Mou	nt Isa Sewe	r Pump Stations	140,000	-	140,000	-	3,435	2%	172,150
53	1000-7515	Pump Station Electrical Main Circuit Boards Replacement Program	140,000	-	140,000	-	-	0%	140,000
C19	1000-7405	Sewerage Pump Stations Backup and alerts	-	-	-	-	3,435	0%	32,150
Sewe	erage and S	tormwater Catchment Reticulation	450,000	-	450,000	-	140	0%	450,000
54	1000-2054	Sewer Main Inspection Program	100,000	-	100,000	-	-	0%	100,000
55	1000-7351	Sewer Manhole Refurbishment Replacement Program	150,000	-	150,000	-	140	0%	150,000
70		Waste Water Diversion Main - STP	200,000	-	200,000	-	-	0%	200,000
	tment Plant		-	489,850	489,850	-	-	0%	140,000
9	1000-7211	Refurbish primary clarifiers	-	140,000	140,000	-	-	0%	140,000
41	1000-7210	Works for Queensland - Tanker Waste Receiving Facility	-	349,850	349,850	-	-	0%	-
Wate	er		1,794,574	4,196,721	5,991,295	241,138	364,326	6%	6,389,464
	dpipes		30,000	-	30,000	-	-	0%	30,000
73	1000-2073	Upgrade Potable Water Standpipe - 23rd Ave (emergency fire fighting)	30,000	-	30,000	1	-	0%	30,000
Supp	oly Facilities		60,000		60,000	-	-	0%	60,000
71	1000-6347	Camooweal - Installation of Camooweal's 3rd Town Water Supply Bore (Backup System)	60,000		60,000	-	-	0%	60,000
Wate	r Reservoii	rs	-	850,000	850,000	8,635	9,223	1%	950,000
10	1000-6226	Install Pax Mixers and Chlorination Units to reservoirs 1, 3A, 5 & 6	-	500,000	500,000	-	-	0%	500,000
11	1000-2011	Refurbishment of Reservoir No. 4	-	350,000	350,000	-	-	0%	350,000
C16	1000-6218	No. 3a Reservoir construction (carry Over)	-	-	-	-	-	0%	25,000
C17	1000-6326	Reservoir 1 Lining Remediation	-	-	-	-	-	0%	50,000
C18	1000-6348	Water Connection to Reservoir 3A	-	-	-	8,635	9,223	0%	25,000
Wate	r Reticulati	on	1,579,574	3,346,721	4,926,295	220,586	338,186	7%	5,224,464
6		Sewer main replacement program	120,000	730,000	850,000	624	840		850,000
7	1000-6241	Valve Replacement Program	-	350,000	350,000	27,102	35,380	10%	350,000
			,						4/40/0000 0 -f



Ref #	Job Cost	Project Description	Original Council Contribution (YTD)	Original External Funding Amount (YTD)	Original Approved Budget (YTD)	Sep-20 Month Actual	Expenditure (YTD)	% Spent of Original Approved Budget	Current Proposed Budget (YTD)
8	1000-2008	Water main replacement program	-	500,000	500,000	594	594	0%	500,000
14	1000-6242	Smart Meter Installation	1,179,574	1,766,721	2,946,295	-	-	0%	2,944,464
56	1000-2056	Household water connection replacement program	185,000	-	185,000	•	-	0%	185,000
74	1000-5551	Firefighting Pump - Works Depot	30,000	-	30,000	-	-	0%	30,000
76	1000-2076	Review of water infrastructure for fire fighting capabilities	65,000	-	65,000	-	-	0%	65,000
86	1000-6401	Stage 1 - Mica Creek Road Household Water Services	-	-	-	192,266	301,372	0%	300,000
Wate	r Tanks		125,000	-	125,000	11,917	16,917	14%	125,000
72	1000-6314	Based Storage and Pumping System and Telemetry System to Camooweal distribution system (including Auto Chlorinator)	125,000	,	125,000	11,917	16,917	14%	125,000
Plant	t & Equipm	ent	2,245,000	60,000	2,305,000	24,396	37,381	2%	2,491,625
	ts/Tourism		25,000	-	25,000	-	-	0%	25,000
		Replace Street Banners	25,000	-	25,000	-	40.004	0%	25,000
13		ions/ Security Illegal dumping surveillance	220,000	60,000	280,000	5,396	18,381	7% 0%	447,625 60,000
13			-	60,000	60,000	,	ı	0%	60,000
65		Financials and Supporting modules	100,000	-	100,000	ı	-	0%	100,000
66		Asset and Works Management	120,000	-	120,000	-	_	0%	120,000
		ARC GIS Implementation	-	-	-	5,396	5,396	0%	50,000
C11		GIS Datasets (MIPP2) CCTV Street Safe Project	-	=	-	-	17,625	0%	17,625
		,	-	-	-	-	- 4,640	0%	-
88	TBD	CCTV Implementation Program	-	-	-	-	-	0%	100,000
	le Plant		2,000,000	-	2,000,000	19,000	19,000	1%	2,019,000
57	1000-4306	Plant Replacement Program	2,000,000	-	2,000,000	-	-	0%	2,000,000
C06	1000-4305	New Plant Procurement - Waste Levy Compliance (2019/20 Program) -\$1,380M	-	-	•	19,000	19,000	0%	19,000
Discr	retionary - 0	Carry Over	670,000	•	670,000	٠	-	0%	1,131,939
	retionary		670,000	-	670,000	·	-	0%	1,131,939
78	1000-2078	2019/2020 Carry Over Pool	670,000	1	670,000	-		0%	1,131,939
Discr	retionary - I	Emergent Works	400,000	-	400,000	•	-	0%	400,000
Discr	retionary		400,000	-	400,000	-	-	0%	400,000
79		Emergent Works Budget	400,000	-	400,000	-		0%	400,000
Gran	d Total		13,315,114	16,094,729	29,409,843	522,259	1,030,098	4%	31,577,564



TO The Mayor, Deputy Mayor and Councillors

OFFICER Interim Chief Executive Officer

AGENDA 14.10.2020 Council Ordinary Meeting

FOLDER ID #4987

SUBJECT 2020-2021 Annual Operational Plan Update

LOCATION Not Applicable

EXECUTIVE SUMMARY

Under Section 174 (3) of the *Local Government Regulation 2012*, the Chief Executive Officer must present a written assessment to Council, on a quarterly basis, of progress towards implementing the Annual Operational Plan.

OFFICER'S RECOMMENDATION

THAT Council adopt the first quarter 2020-2021 Annual Operational Plan as presented.

BUDGET AND RESOURCE IMPLICATIONS

The annual budget is aligned with Council's Corporate Plan and Operational Plan.

BACKGROUND

It is a requirement under the *Local Government Regulation 2012*, s174 that the next step in the Corporate Planning Process is for officers to translate the goals and objectives set by Council in their Corporate Plan into an Operational Plan.

A Local Government Operational Plan is:

- · Prepared on an annual basis by officers
- Based on the corporate plan
- Designed to provide more details on how each of the objectives/goals are going to be achieved
- · Used to assess and monitor performance against targets
- Able to be amended at any time
- Adopted in sufficient time for the budget

LINK TO CORPORATE PLAN

The Annual Operational Plan is formed by all goals and objectives set by Council in the Corporate Plan.

CONSULTATION (Internal and External)

Executive Management Team

LEGAL CONSIDERATIONS

It is a requirement under the *Local Government Regulation 2012*, s174 that the Chief Executive Officer presents a written assessment to Council, on a quarterly basis, of progress towards implementing the Annual Operational Plan.





POLICY IMPLICATIONS

Nil

RISK IMPLICATIONS

Minimal Risk - projects, goals and activities that Council has identified to undertake in the 2019-2020 financial year may possibly not be accomplished due to conditions outside of Council's direct control e.g. grant funding not being obtained.

ATTACHMENTS

• Fourth quarter 2019-2020 Annual Operational Plan.

REFERENCE DOCUMENT

Corporate Plan

Report Prepared by:	Report Authorised by:
Senior Executive Assistant	Interim Chief Executive Officer
Executive Services	Executive Services
01/10/2020	01/10/2020





2020-2021 MOUNT ISA CITY COUNCIL ANNUAL OPERATIONAL PLAN

People and Communities

VISION: To establish safe and healthy communities with a strong sense of identify which supports the people and groups who work, live, play and visit here.

Priority	Strategies	2020-2021 Key Initiatives	Performance Measurement	Program Responsible	Budget / Target Date	1st Quarter Comments	1st Quarter Status
		To maintain current offering of activities/programs available at Splashez Aquatic Centre by providing extra classes	Apply for funding for various programs. Target to increase participation from 2019/2020 season by 10%.	Corporate and Financial Services	30.06.2021	Expressions of Interest for Junior Learn to Swim, Junior Squad Training and Aqua Aerobics was advertised 02.09.2020 and closed 10.09.2020.	
		To provide Learn to Swim lessons to adults in the community.	Apply for Federal funding to support affordable Learn to Swim lessons for adults.	Corporate and Financial Services	30 06 2021	Recommence Adult to Swim Fit and Adult Learn to Swim classes	
	Encourage community and	Partner with NQ Sports Foundation to implement and deliver the MovelT program (pilot program). NQ Sports Foundation is in partnership with Western Queensland Primary Health Network (WQPHN) to fund the MovelT Program which will be delivered in Mount Isa, Cloncurry and McKinlay.	Aim to provide a minimum of two free community activities through the Move It Program.	Corporate and Financial Services	30.06.2021	Approval has been received on 28.09.20 for an initial funding amount of \$15,000 to deliver programs in the Mount Isa region. Programs to commence late October 2020	
	government initiatives which promote a healthy lifestyle, exercise and well- being	To apply for State funding to increase or	Start construction on improvements to community facilities in line with the appoved capital works budget when funding is received.	Corporate and Financial Services		State Government Funding secured for a pump track and associated infrastructure to be constructed in Gallipoli Park South	
1.1 A healthy and safe		To develop a continuous working database outlining sporting organisations infrastructure needs.	Aim to record 50% of all sports organisations requirements.	Corporate and Financial Services		Data being gathered through surveys and contact with organisations. Ongoing	
community with continually improving access to high quality services with		Parks, open spaces and recreation master plan	Council adoption of a parks, open spaces and recreation masterplan	Engineering Services	30.06.2021	not commenced as yet	
provisions for a safe community		Continuation of principal cycle network roll out	100% of scheduled works completed	Engineering Services	30.06.2021	Further areas for consideration	



2020-2021 MOUNT ISA CITY COUNCIL ANNUAL OPERATIONAL PLAN

Advocate on behalf of the community for a proactive approach to the supply and provision of general health care, hospital services and allied health practices	Active participation in Covid19 related support activities	90% participation in HEOC meetings. Consider requests for support through the LDMG.	Executive Services	30.06.2021	Ongoing representation by Council officers in the HEOC meetings. LDMG meetings have continued through this year and any requests are addressed in this forum or escalated to the DDMG.	
Collaborate with Police, relevant stakeholders and community to keep our city safe through organisations and urban design	To effectively communicate with all parts of the community using standard messaging as this will allow the community to respond to impending issues affecting their safety.	Impending issue in the community are able	Corporate and Financial Services	30.11.2020	Awaiting outcome of funding application for Disaster Resiliance	
	CBD Master plan in conjunction with the safer communities CCTV programs		Engineering Services	30.06.2021	Recent failings to record events have prompted review and improvements to CCTV network specifically around the administration building. Ongoing comms. with Police	
	Representation from Council at all meetings in relation to keeping our city safe	90% attendance at RMCN meetings.	Executive Services	30.06.2021	Quarterly meetings. Initial wasn't attended due to a conflict	



Priority	Strategies	2020-2021 Key Initiatives	Performance Measurement	Program Responsible	Budget / Target Date	1st Quarter Comments	1st Quarter Status
		Active participation through the Regional Roads group to identify collective training requirements across our region.	90% attendance at the RRTG Meetings. Participation in group training opportunities.	Engineering Services	30.06.2021	Tech. services staff sent to Cloncurry training. Regular visit and feedback by TMR staff on rural roads works.	
	Encourage consultation with industry, community and the wider region with respect to localised training opportunities and needs	Increased consultation with schools to identify gaps and how we can provide better support	100% participation in school expos.	Executive Services	01.03.2021	not commenced. Awaiting confirmination of dates.	
1.2 Access to high quality education opportunities, contemporary training and		Consultation with industry and community - to understand what intel or data is available to influence external environmental conversations for workforce planning	Organise key stakeholder meetings to collate available information and present a report to Council.	Executive Services	15.02.2021	not commenced as yet.	
support services	Investigate the provision of increased opportunities for the youth to undertake practical training	Increase School based traineeships, work experience programs and cadetships within Council	Liaise with funding bodies to apply for appropriate funding. Advertise available opportunites across various departments.	Executive Services	30.03.2021	Council will be applying for 5 trainees for 2021. Proposed recruiment will commence prior to end of Term 4 2020.	
	Work with government, support services and local industry to advocate for initiatives to retain the youth population, including improved education and training opportunities	Conduct a series of meetings with the education providers and identify opportunities for the youth to remain in Mount Isa and complete a higher education degree	Three meetings conducted with School Principals, James Cook University and Central Queensland University. Report presented and adopted by Council.	Executive Services	30.04.2021	not commenced as yet.	



People and Communities

VISION: To establish safe and healthy communities with a strong sense of identify which supports the people and groups who work, live, play and visit here.

Priority	Strategies	2020-2021 Key Initiatives	Performance Measurement	Program Responsible	Budget/Target Date	1st Quarter Comments	1st Quarter Status
		Forming relationship/working groups involving consultation for design - public places (painting, signage)	Active consultation with stakeholders in appropriate works projects.	Engineering Services	30.11.2020	No current issues requiring consultation	
	Work with the local Aboriginal community to assist in preserving indigenous culture and values in the area where opportunities exist	Establish the Mount Isa City Library Historical Collection as a locally-owned and of significant national collection of materials that are publicly accessible.	Apply for funding from the National Library of Australia for a Community Heritage Grant to do a significance assessment of the collection.	Corporate & Financial Services		Community Heritage Grants open for application in approx March 2021. Current activities for public accessibility are digitization of photographs to be shown as a continual slideshow within the library.	
	Decreeds with only bridge as of the constant	Display of interactive mapping information showing Indigenous sacred areas.	Develop key relationships with Cultural Leaders. Update website to display sacred sites.	Engineering Services	31.01.2021	No progress since last quarter	
	Promote cultural heritage of the area to the community and visitors	Review statement/policy around diversity. Acknowledgment of our hertiage in formal documentation. Inductions	Review of Council inductions and other relevant documentation to incorporate acknowledgement of heritage and increase diversity awareness.	Executive Services	30.09.2020	No progress since last quarter	
	Encourage social inclusion and celebration of diversity	Cultural expansion programs that allow Council to celebrate cultural differences.	Review and update of the Arts & Cultural Policy	Corporate & Financial Services	31.10.2020	Arts and culture policy updated 8.7.2020. continue RADF program with successful funding from Arts Qld	



Priority	Strategies	2020-2021 Key Initiatives	Performance Measurement	Program Resposibile	Budget/Target Date		1st Quarter Status
		Offer Community Grants Program funding opportunities for local organisations to support the delivery of organised activity.	100% allocation of budgeted funds be dispersed to successful applicants	Corporate and Financial Services	Grants \$50,000 over 2 rounds,	Round 1 closed with report to go to Council on 14.10.2020. Covid has seen a reduction in sponsorship requests in Round 1	
	Work in conjunction with MICCOE and other stakeholders to provide a wide range of cultural and entertainment activities for all to enjoy	Offer In-Kind sponsorship programs to not-for- profit organisations and educational facilities.	Educate eligible organisations to acheive 70% of request are received on correct application forms.	Corporate and Financial Services	In-kind \$20,000 annually	In-kind requests are being received on correct forms with all enquiries being directed to the forms and guidelines	
1.4 Promote Mount Isa as a		Appropriate service level agreement between MICCOE and Council.	Review of the service level agreement and adoption by Council	Executive Services	31.12.2020	not commenced as yet.	
place where people want to live, learn, work and visit	Support sporting clubs and other community groups to ensure a wide range of organised and lifestyle activities	Council to run a Sign-On expo for the sporting and community groups to expand the event further into the community sector to broaden the range of available activities.	71 stalls participated in Feb. 2020. Aim to increase the number of stalls by 10% in 2021.	Corporate and Financial Services	28.02.2021	Planning under way currently, subject to covid restrictions.	
	Encourage individuals and families to embrace our city as their home in preference to fly in-fly out lifestyle	Promotion of Council facilities, parks and open spaces	Development of an active marketing campaign from the Tourism Strategy.	Promotions & Development	31.08.2020	Commenced delivery of Strategic Priority 1 of the Tourism Strategy. Promoted new council facilities, parks and open spaces on social media and via community consultation.	
		Transparency advising public of programs in place	Increased community engagement through active promotion of capital works programs throughout the year.	Promotions & Development	30.06.2021	Conducted public consultation and community surveys to gauge community sentiment and obtain feedback.	



Prosperous and Supp	<u> </u>						
VISION: To develop a pro	sperous and diverse local econo	omy which supports existing industry a	nd encourages new and innovative				4-1-0
Priority	Strategies	2020-2021 Key Initiatives	Performance Measurement	Program Responsible	Budget / Target Date	1st Quarter Comments	1st Quarter Status
	Support and encourage opportunities for diversification of businesses and	Promotion of Mount Isa as the gateway to the outback, Moondarra recreation reserve, border stop points.	Active implementation of the Tourism Strategy. Successful approval of tourism funding.	Promotions & Development	30.06.2021	Commenced delivery of Strategic Priority 1 of the Tourism Strategy - Establishing a working group to workshop the LTO framework. Promoted new imagery taken of Mount Isa.	
	industries in the city and region	Exploring opportunities with the current facilities for the regional hub.	Progression of the Motorsport Complex Committee. Progression of the Lake Moondarra Reserve Committee.	Engineering Services	30.09.2020	Scoping of Project and stakeholder to be identified	
	Promote the city as a regional hub for both the resource sector and non-resources industries, aligned with broader regional economic objectives	Investigate the possibility of establishing a "Smart Hub" with support from the State Government.	Application or support of available funding to progress a smart hub in our region.	Executive Services	30.04.2021	not commenced as yet.	
	Encourage and support value adding strategies to existing industries, resources sector and business sectors	Incorporating more sustainable living (solar) more consultation with industry	Review of renewable energy opportunities and a report tabled to Council for consideration	Engineering Services	28.02.2021	Council to assist within legislative boundaries and promote any new industry	
Priority	Strategies	2020-2021 Key Initiatives	Performance Measurement	Program Responsible	Budget / Target Date	1st Quarter Comments	1st Quarter Status
	Encourage and assist in facilitating the promotion and expansion of the	Review Signage and incorporate Tourism Strategy into CBD master plan	Undertake a signage audit. Council adoption of a CBD Masterplan.	Engineering Services	31.01.2021	not commenced as yet.	
2.2 Develop a thriving tourism economy	tourism industry in Mount Isa	Implementation of the Council Tourism Strategy	Quarterly reporting to Council on the progress of implementing the actions in the Tourism Strategy.	Promotions & Development	30.06.2021	Implemented Strategic Priority 1 of the Tourism Strategy - to commence the establishment of the LTO.	
	Maximise the use of local tourism venues and infrastructure through responsible management	Master plan of council facilities. Upgrade to get maximum use	Creation of a Masterplan for Buchanan Park, Outback at Isa and Waste Management Facilities	Engineering Services	31.01.2021	Masterplan for Outback at Isa - prefered supplier chosen.	
	Promote the natural attractions of Mount Isa and the North West generally	Community access to interactive mapping for the region.	Explansion of the online mapping access via Council's website.	Engineering Services	30.11.2020	not commenced as yet.	



Priority	Strategies	2020-2021 Key Initiatives	Performance Measurement	Program Responsible	Budget / Target Date	1st Quarter Comments	1st Quarter Status
2.3 Establish better community spaces including enhancing the CBD	Pursue expansion of the current Council initiated CBD improvements beyond West Street following the preparation of a masterplan incorporation develop a network of community spaces, including the CBD.	Increased beautification works for outer areas extending beyond the CBD.	Design adopted for Lookout and Harvey Norman Sites. Progression of the Family Park Precinct revitalisation works.	Engineering Services	31.08.2020	not commenced as yet.	
		Review of temporary/use of park hire process and fees to better facilitate community activities	Approval of appropriate fees and charges by Council.	Engineering Services		Draft catch all document completed to be reviewed by EMT	
Priority	Strategies	2020-2021 Key Initiatives	Performance Measurement	Program Responsible	Budget / Target Date	1st Quarter Comments	1st Quarter Status
	Construct and lead a key stakeholders' hub with the primary focus of economic diversification	Council to review the Economic Development Strategy.	Council approval of a 3 year economic strategy.	Executive Services	30.09.2020	Council undertook a corporate planning day in September. Once this plan has been adopted a further review on a detailed economic development strategy will be commenced.	
2.4 Leadership role in creating and developing a key	and industry to integrate practical strategies for new business activity or	Explore joint venture opportunities with TMR, MITEZ and other state bodies relating to explore opportunities for business enhancement across the region.	Participation in MITEZ meetings, coordination of an internal workshop to explore current opportunities and develop a plan of engagement to progress.	Executive Services	30.11.2020	Mayor present at MITEZ meetings.	
	Actively lobby governments and other	Lobby TMR road maintenance/ cost sharing agreement	Council endorsement of a cost sharing agreement with TMR.	Engineering Services	31.12.2020	Discussions with TMR ongoing	
	sectors for developing the city into a regional hub	Identify opportunities within the North West Minerals Province (NWMP) Blueprint	100% attendance and active participation in the Futures Forum and ongoing representation at the NWMP Blueprint meetings.	Executive Services	30.06.2021	Ongoing. Regular meetings between Mayor and Tammy Parry. NWMP updates also received via the NWQROC meetings.	



CITY COUNCIL							
Services and Infrastru	ıcture						
VISION: To establish inne	ovative and efficient infrastructu	re networks that services the local com	munities and industry.				
Priority	Strategies	2020-2021 Key Initiatives	Performance Measurement	Program Responsible	Budget / Target Date	1st Quarter Comments	1st Quarter Status
	Work with all associated government departments and advocate for improvements to state roads	Mapping road structures and funding available.	Comprehensive review of roads routes in conjunction with TMR. Indentification of any resource sharing between regional councils.	Engineering Services	30.12.2020	Ongoing, GIS mapping has been significantly improved and is accessible via Council website	
	throughout Mount Isa and beyond, including key haulage routes	Review of Mining industries roads, homestead routes service levels	Review of infrastructure agreements and updates applied where appropriate.	Engineering Services	30.05.2021	No additional progress	
	Maintain and improve the local water	Complete the review of the drinking water quality management plan.	Departmental approval for the updated drinking water quality management plan.	Compliance & Utilities Services	30.10.2020	DWQMP audit with DNRME scheduled for Late October	
3.1 Ensure well maintained and reliable infrastructure networks	and sewer supply networks to ensure provision and supply is sufficient to meet current and projected growth and demand	Annual capital and operational works schedules be formalised.	Condition assessments and audits completed to formalise the asset management process.	Compliance & Utilities Services	31.12.2020	Minimal recent spends and isolated failures to lines are ongoing and increasing. Comprehensive reviews have been undertaken by third party providersand these are being ationed.	
	Develop and improve the removal, recycling and processing of waste whilst maintaining compliance with the regulations	Completion of the waste management facility masterplan.	Adopted WMF Masterplan.	Compliance & Utilities Services	30.11.2020	Ongoing and expected to be completed as per timeframe	
		Trial of the yellow top bin service	Complete trial and report tabled to Council with outcome.	Compliance & Utilities Services	30.06.2021	Trial cancelled and funds returned as MRF secured without need for trial run	
Priority	Strategies	2020-2021 Key Initiatives	Performance Measurement	Program Responsible	Budget / Target Date	1st Quarter Comments	1st Quarter Status
3.2 Ensure sustainable asset management planning	Develop and implement a Council Asset Management Plan to identify the ongoing maintenance requirements of	Identifying all Council infrastructure networks.	Update the asset management plan with current data.	Engineering Services	30.06.2021	Assets/works curently captured in GIS. Not adequate to compile prorper and effective Asset Management Plan	
	existing assets	Asset management strategy reviewed.	Report to Council on the status of the Asset Management Framework, Strategy and Policies and any implementation plans.	Engineering Services	30.06.2021	No dedicated Asset Manager or software/system in place	
	Identify needs for future infrastructure development based on local and regional service and growth projections	Working group established to coordinate infrastructure scenarios with Town Planning requirements.	Working Group established and report tabled to Council with recommendations.	Engineering Services	30.06.2021	At this stage feedback from Operations is primary means for prioritising asset renewals	



Priority	Strategies	2020-2021 Key Initiatives	Performance Measurement	Program Responsible	Budget / Target Date	1st Quarter Comments	1st Quarter Status
3.3 Provide well maintained and functional network of public assets	Provide governance and oversee the management of all Council's facilities ensuring they are clean, well maintained, safe and attractive	Formalise preventative maintenance plans.	Preventative maintenance plans established for each council asset class.	Compliance & Utilities Services	30.06.2021	Reactive maintenance plan inplace atm. Upon addressing critical issues on structure safety formal renewal and maintenance plan will need to be generated	
	Identify gaps and rationalise existing facilities	Development of Facility Masterplans.	Council adopted masterplans for each council facility.	Compliance & Utilities Services	30.06.2021	Ongoing programme to address shortcomings in maintenance programme for exsiting facilities	



Healthy Environment

VISION: To recognise, protect, manage and promote our unique natural environment to ensure the economic, environmental, social and cultural values are developed for long term sustainability.

Priority	Strategies	2020-2021 Key Initiatives	Performance Measurement	Program Responsible	Budget / Target Date	1st Quarter Comments	1st Quarter Status
4.1 Sustainably manage and promote the extensive natural resource base in Mount Isa and Camooweal	Encourage development promoting environmentally responsible and sustainable industry	Promotion of pre-lodgement meetings with prospective developers to ensure compliance	100% of applications are compliant with planning overlays	Compliance & Utilities Services	30.06.2021	Council planning officers encourage all potential developer's to hold a prelodgement meeting. Majority of lodged applications are compliant with the planning scheme overlays.	
	Identify and protect key resource areas from encroachment by incompatible development and land use	Ensure town plan is understood and adhered to.	Compliant development applications are approved by Council.	Compliance & Utilities Services	30.06.2021	Planning officers provide extensive planning advice to assist developers in both understanding and achieving the planning scheme provisions.	
Priority	Strategies	2020-2021 Key Initiatives	Performance Measurement	Program Responsible	Budget / Target Date	1st Quarter Comments	1st Quarter Status
	Encourage utilisation objectives for development which achieve water efficiency	Actively encourage applicants to identify water efficiency via the development application process.	100% applications have considered water efficiency within the application	Compliance & Utilities Services	30.06.2021	Council planning officers actively promote all landscaping to install an automatic water irrigation systems to increase water usage efficiencies.	
	Encourage best practice for waste	Monitoring of best practice industry requriements.	Review of council related policies and procedures in regards to water and storm water management	Engineering Services	30.05.2021	Scheduled drainage cleaning prior to wet season as per normal. Funding trabnsferred to duplicate UV treatment of recycled water	



	water and storm water management	Maintain documentation and infrastructure. Identify land areas that council need to maintain - easements, storm water drains, open drainage, mainting crossovers blocking drainage systems	Comprehensive review of service areas within local government area. Any updates are to be approved by Council resolution.	Engineering Services	30.05.2021	Ongoing feedback from public identifying areas of concern through icase and actions taken to clear	
4.2 Recognise and protect our natural Environment		Adhere to legislation to ensure licences are current.	Review of current requirements across Council operations and plan developed to address any non-compliances prioritised.	Engineering Services	30.11.2020	Ongoing adjustments to irrigation to horse paddocks flagged to tenants due to ponding. Reviewing SPS cleaning and maintenance programmes	
	Ensure all environmental and protective legislative requirements are met	Regular review and monitoring of ERA's	No more than 3 instances of breaches to environmental licenced activities	Compliance & Utilities Services	30.06.2021	Council reported three (3) notifiable incident related to breach of Council's internal Environmental Authorities condition. Council organised environmental audit of Council facilities (Motor Vehicle Workshop, Concrete Batch Plant, Camooweal and Mount Isa Landfill and Sewage Treatment Plant and Mount Isa Pump Stations). Council has begun working with relevant internal departments to implement improvements recommended in the audit reports.	



Priority	Strategies	2020-2021 Key Initiatives	Performance Measurement	Program Responsible	Budget / Target Date	1st Quarter Comments	1st Quarter Status
	Encourage residents, business, landowners and visitors to actively engage in sustainability and conservation initiatives	Completion of the Environmental Management Plan.	Active promotion of key action items within the Council endorsed Environmental Management Plan.	Compliance & Utilities Services	30.06.2021	Identified 10 projects/priority actions to be implemented under Environmental Charge Annual Implementation Plan 2020/2021. Council has formed a working group to finalise the project.	
	Promote positive approach to exercise and healthy lifestyle	Develop Walking Trail maps that will be included on the Council Website. Promote trails through social media.	4 Trails be approved by Council and loaded on website. 150 likes/hits on social media campaign	Corporate and Financial Services	30.06.2021	To be commenced early 2021	
		Improve Council Website to include photos and data of available facilities of Council parks and open spaces that can be utilised by the community as outlined in the masterplan for parks, open spaces and recreation.	Aim for 50% of Parks and Open Spaces Updated on Website	Corporate and Financial Services	30.06.2021	To be commenced early 2021	
	Review Council's in-house environmental initiatives and implement improvements	Annual review of the current environmental initiatives.	Initiatives to be published on the Council Website and half yearly report tabled to Council advising of progress.	Compliance & Utilitie	31.12.2020	Council has implemented projects under Illegal Dumping Hotspot Program targeted at curtailing illegal dumping issues in the town and create awareness and education around the issue. Council installed various informative signages around the town to deter public from illegal dumping and encourage them to report cases.	



Ethical and Inclusive Governance

VISION: To practice inclusive and ethical governance through proactive engagement with all sectors of the community, council and all levels of government.

Priority	Strategies	2020-2021 Key Initiatives	Performance Measurement	Program Responsible	Budget / Target Date	1st Quarter Comments	1st Quarter Status
supplement Council re and Federal governme private partnerships, at participation via general specific funding avenue. Implement well-manag spending and financial through facilitated interbudgetary meetings sustainable and reasonable financial planning Ensure transparency a accountability is evider decisions and reports i	Actively pursue opportunities to supplement Council revenues by State and Federal government grants, public-private partnerships, and voluntary participation via general or more specific funding avenues	Additional support for funding applications, coordination of funding.	Development of a suite of business cases and project options to actively apply for relevant funding. 75% success rate in funding applications.	Engineering Services	30.06.2021	Funding / Grants officer required to ensure projects that are actively pursued have been correctly costed regarding initiation and ongoing costs	
	Implement well-managed Council spending and financial management through facilitated internal audit and budgetary meetings	Develop and adopt the Annual Budget within Statutory timeframes.	Budget adopted within statutory timeframes. Budget workshops professionally presented and prepared. Detailed rates modelling & presentations provided to support Councillor decisions.	Corporate and Financial Services	31.07.2020	2020/21 Budget Adopted per OM17/06/20, according to legislative requirements budget will be reviewed mid-year with resposible budget officers.	
	Ensure transparency and	Develop and adopt Council project management and decision frameworks	Project Management and Decision Frameworks completed and endorsed by Council.	Engineering Services	31.12.2020	More rigid adoption of Procurement policy initiated and currently being maintained. Project management methodology under review	
	accountability is evident in all Council decisions and reports in accordance with Local Government Act and	Review the Agenda and Reporting processes to ensure they remain effective and in accordance with best - practice	Review relevant legislation and implement required updates to council policies.	Executive Services	30.06.2021	Review has been undertaken in conjunction with Department of Local Government workshops and updates. Proposed adoption of Standing Orders Policy and Model Meeting Procedures in October 2020.	



Priority	Strategies	2020-2021 Key Initiatives	Performance Measurement	Program Responsible	Budget / Target Date	1st Quarter Comments	1st Quarter Status
5.2 Enable our community to be actively informed and educated encouraging local contribution to decision making	Implement innovative communication	Finalise the Community Engagement Policy	Council adoption of the Community Engagement Policy	Promotions & Development	31.07.2020	completed.	
	Live Stream Council Meetings	Present business case to Council on live- streaming options and allocated appropriate budget to undertake works.	Corporate & Financial Services	31.07.2020	Recording of Council meetings taking place and policy update required to support live streaming		
Priority	Strategies	2020-2021 Key Initiatives	Performance Measurement	Program Responsible	Budget / Target Date	1st Quarter Comments	1st Quarter Status
5.3 Demonstrate inclusive,	Ensure stakeholders are engaged in relevant Council decisions	Supporting stakeholder and community consultation for project decision making	Undertake at least 6 community engagement sessions.	Promotions & Development	30.06.2021	Undertook community enagagement sessions and community surveys.	
		Development of Implementation Action Plans against the strategic documents developed to ensure regular reporting and monitoring of the progress against strategic items/tasks	Quarterly reporting to Council and documents loaded onto the website to inform the community of Councils progress towards achievement	Executive Services	30.06.2021	this initiative will commence once the corporate planning documents review has been finalised.	
Priority	Strategies	2020-2021 Key Initiatives	Performance Measurement	Program Responsible	Budget / Target Date	1st Quarter Comments	1st Quarter Status
5.4 Ensure community representation is diverse and encompasses different cultures and minority groups	Encourage participation from diverse cultural backgrounds in decision making processes	Ensure appropriate level of community engagement is identified through council initiatives.	Increased community enagagement.	Promotions & Development	30.06.2021	Proposed additional mechanisms to engage the community during Covid; eg. major events and social media surveys.	

Review Required
On Target
Complete

OFFICER'S REPORT



ITEM 13.2

TO The Mayor, Deputy Mayor and Councillors

OFFICER Corporate Governance Coordinator, Executive Services

AGENDA 14.10.20 Council Ordinary Meeting

FOLDER ID # 117215

SUBJECT Updated Councillor Acceptable Request Guidelines V4

LOCATION N/A

EXECUTIVE SUMMARY

Review of the Councillor Acceptable Request Guidelines V4

OFFICER'S RECOMMENDATION

THAT Council adopt the Councillor Acceptable Request Guidelines V4

BUDGET AND RESOURCE IMPLICATIONS

This updated policy will now require additional resourcing from all Exceutive Support Officers to assist the councillors in their day to day administrative work.

BACKGROUND

This policy has been updated to include more detail around what administrative assistance will be provided to councillors and by whom. This is a result of the local government rolling reforms which come into effect on 12 October 2020.

LINK TO CORPORATE PLAN

Nil

CONSULTATION (Internal and External)

Consultation was conducted internally with the executive management team, councillors and the senior executive assistant.

LEGAL CONSIDERATIONS

Nii

POLICY IMPLICATIONS

Nil

RISK IMPLICATIONS

Nil

ATTACHMENTS

Councillor Acceptable Request Guidelines V4

REFERENCE DOCUMENT

Nil

Report Prepared by:	Report Authorised by:
Corporate Governance Coordinator	Director



OFFICER'S REPORT



Executive Services	Executive Services
2 October 2020	2 October 2020





RESOLUTION NO. OM25/01/20 OM00/00/00 VERSION V3V4

APPLIES TO STATUTORY POLICIES ONLY

This an official copy of the **Councillor Acceptable Request Guidelines**, made in accordance with the provisions of the *Local Government Act 2009, Local Government Regulations 2012.*Statutory Policies comply with a legislative requirement; the **Councillor Acceptable Request Guidelines** is approved by the Mount Isa City Council for the operations and procedures of Council.

Sharon Ibardolaza
Chief Executive Officer

DOCUMENT VERSION CONTROL					
Governance/Po	olicies/Statutory	Doc ID# 8293		POLICY TYPE	Statutory (Council)
VERSION DATE RESOLUTION NO. D			DETAILS		
V1	25.05.2016	OM32/05/16	Responsible Officer - Chief Executive Officer		
V2	30.05.2018	OM34/03/18	Responsible Officer - Chief Executive Officer		
V3	29.01.2020	OM25/01/20	Responsible Officer - Chief Executive Officer		
<u>V4</u>	00.00.0000	OM00/00/00	Responsible Officer - Chief Executive Officer		
				REVIEW DUE	12.2021

Formatted: Font: Not Bold

DISTRIBUTION AND DISSEMINATION				
Internal email to all employees	Х	Section meetings / Toolbox talks	Х	
Internal email to all Councillors councillors	Х	Included in employee inductions	Х	
Staff Employee noticeboards	Х	Uploaded to Council website	Х	
Internal training to be provided		External training to be provided		
Registered in MagiqmagiQ	Х			

MOUNT ISA CITY COUNCIL STATUTORY POLICY

Page 1 of 4

RESOLUTION NO. OM25/01/20 OM00/00/00 VERSION V3V4

1. PURPOSE

Pursuant to the *Local Government Act 2009* ("LG Act"), section 170A, a local government must is required to adopt by resolution, guidelines covering;

- a) the way in which a councillor may ask a local government employee for advice to help the councillor carry out his or her responsibilities under the LG Act; and
- b) reasonable limits on requests that a councillor may make.

2. COMMENCEMENT

This Policy will commence on and from 29 January 202014 October 2020. It replaces all other policies or arrangements governing acceptable request guidelines (whether written or not).

3. APPLICATION

This policy applies to all councillors, including the mayor, of Mount Isa City Council ("Council").

4. GIVING DIRECTION TO LOCAL GOVERNMENT STAFF

- 4.1 Section 170 of the LG Act prescribes;
 - a) The mayor may give a direction to the chief executive officer ("CEO")
 - b) However, a direction under clause 4.1(a) must not be inconsistent with a resolution, or a document adopted by resolution, of the local government
 - c) No councillor, including the mayor, may give a direction to any other local government employee

5. COMMUNICATION BETWEEN COUNCILLORS AND COUNCIL EMPLOYEES

- 5.1 Council encourages an information flow between councillors and employees and as such are encouraged to interact openly to share information with the intent to provide exceptional service to the community.
- 5.2 Councillors may request Council employees to provide advice to assist the councillor to carry out his or her responsibilities under the LG Act.
- 5.3 Councillors may request the CEO to provide information that the Council has access to, relating to the Council, subject to limits outlined in clause 6 of this policy.
 - 5.3.1 The CEO must comply with these requests within 10 business days, where the CEO believes this is not practicable, the CEO must advise the councillor of the reason they will not meet this timeframe within 10 business days. The CEO must then comply with the councillor's request within 20 business days of receiving the request.
 - 5.3.2 Additionally, if the information requested of the CEO relates to a document, a copy of the document is required to be provided.
- 5.4 Requests by councillors for assistance or advice relating to policy or complex matters should be directed to the CEO, relevant director or manager.
- 5.5 Councillors should use their judgement in directing their request to the appropriate employee. Conversely, employees should use their judgement to advise councillors if it

MOUNT ISA CITY COUNCIL STATUTORY POLICY

Page 2 of



STATUTORY POLICY

MOUNT ISA CITY COUNCIL

JNT ISA Councillor Acceptable Request Guidelines

RESOLUTION NO. OM25/01/20 OM00/00/00 VERSION V3V4

would be more appropriate for the councillor's request to be dealt with an alternate employee.

- 5.6 Where a councillor is unsure about whom to approach, they should seek advice from the CFO.
- 5.7 Any conflicts arising between councillors and employees resulting from their interactions are to be brought to the attention of the CEO immediately.

6. LIMITS ON REQUESTS FOR INFORMATION

- 6.1 Requests by councillors to the CEO for information are limited by the LG Act as follows;
 - a) any limit prescribed under a regulation (pursuant to s170A(2) of the LG Act, for example a regulation may prescribe the maximum cost to a local government of providing information to a councillor; or
 - b) Where the information or document requested is a record relating to the conduct tribunal; or
 - c) that was a record of a former conduct review body (see Clause 11, Definitions); or
 - d) if disclosure of the information or document to the councillor would be contrary to an order of a court or tribunal; or
 - e) that would be privileged from production in a legal proceeding on the ground of legal professional privilege-

7. ADMINISTRATIVE SUPPORT

- 7.1 The CEO nominates the Senior Executive Assistant, Executive Assistants and Executive Support Officer to provide day to day administrative support to the councillors relating to their official duties including:
 - a) Managing their calendars and appointments,
 - b) Answering phone calls and emails,
 - c) Drafting correspondence
 - d) Record keeping
 - e) Assistance in preparing for Council meetings
 - f) Travel arrangements
- 7.2 All requests for administrative support shall be made during ordinary business hours.
- 7.3 The employees providing administrative support will continue to report to and followdirections from their existing manager/director/CEO.
- 7.4 Any concerns regarding Council employee performance is to be raised by the Councillor directly with the CEO.
- 8. CONFIDENTIALITY

Formatted: Font: Bold
Formatted: Font: Bold

Formatted: Font: (Default) Arial

Formatted: Font: Not Bold

Formatted: Font: Bold

Formatted: Font: Bold

Formatted: Font: Bold

Formatted: Font: Bold

Formatted: List Paragraph, Indent: Left: 1 cm, Hanging: 1.01 cm, Line spacing: single, Outline numbered + Level: 2 + Numbering Style: 1, 2, 3, ... + Start at: 2 + Alignment: Left + Aligned at: 1 cm + Indent at: 2.01 cm

Formatted: Font: (Default) Arial

RESOLUTION NO. OM25/01/20 OM00/00/00 VERSION V3V4

- 8.1 Councillors are in a position of trust and the legislation is clear that this trust must not be abused by misusing information obtained as a councillor.
- 8.2 Councillors must ensure that information which is confidential to Council remains confidential. Any person who is, or has been, a councillor must not use information acquired as a councillor to directly or indirectly gain financial advantage for themselves or anyone else, or to harm the Council.

8. VARIATIONS

8.1 Council reserves the right to vary, replace or terminate this policy from time to time.

9. BREACH OF POLICY

- 9.1 An allegation of a breach of this policy by a councillor should be made to the CEO and will be dealt with in accordance with s176-s182 of the LG Act.
- 9.2 Contravention of clause 4.1(c) of this policy is misconduct that could result in disciplinary action being taken against the councillor in accordance with sections 150L(1)(c)(iv), 150AQ and 150AR of the LG Act.

10. COMMUNICATION AND DISTRIBUTION

- 10.1 Council will make available to the public, the Councillor Acceptable Request Guidelines Policy on our website at www.mountisa.qld.gov.au.
- 10.2 Supervisors will ensure the policy is distributed as per the Distribution and Dissemination table on this policy.

11. DEFINITIONS

a) Former Conduct Review body – a regional conduct review panel or the Local Government Remuneration and Discipline Tribunal under the LG Act as in force before the commencement of the Local Government (Councillor Complaints) and Other Legislation Act 2018, section 18.

Associated Legislation and Policies

- Local Government Act 2009
- Local Government Regulation 2012
- Local Government (Councillor Complaints) and Other Legislation Act 2018

OFFICER'S REPORT



ITEM 13.3

TO The Mayor, Deputy Mayor and Councillors

OFFICER Corporate Governance Coordinator, Executive Services

AGENDA 14.10.20 Council Ordinary Meeting

FOLDER ID # 117215

SUBJECT Human Rights Policy

LOCATION N/A

EXECUTIVE SUMMARY

Implementation of a new Human Rights Policy

OFFICER'S RECOMMENDATION

THAT Council adopt the Human Rights Policy V1

BUDGET AND RESOURCE IMPLICATIONS

Implementing this Human Rights Policy will require all employees and councillors to consider all 23 categories of human rights before making decisions and taking action. This will require specific and regular organisational training and support.

Evidence that Human Rights have been considered in all decision making processes, policy development etc will need to be documented. This will increase the resources required operationally.

BACKGROUND

On 1 January 2020 all provisions of the *Human Rights Act 2019* were enacted in full requiring public entities (Council):

- a) To act and make decisions in a way that is compatible with human rights and
- b) Give proper consideration to relevant human rights when making decisions.

Additionally, Council is required to receive and manage human rights complaints.

LINK TO CORPORATE PLAN

There is no specific link to the Corporate Plan.

CONSULTATION (Internal and External)

Consultation was conducted internally with the Directors, Interim Executive Manager, Interim Human Resources Manager and the councillors.

LEGAL CONSIDERATIONS

Nil

POLICY IMPLICATIONS

This policy and our Human Rights obligations will affect every decision and action that Council makes.

RISK IMPLICATIONS

The only risk is if Council does not adopt a policy to meet these obligations.

ATTACHMENTS

Human Rights Policy V1

REFERENCE DOCUMENT





Nil

OFFICER'S, REPORT

Corporate Governance Coordinator

Executive Services

1 October 2020

Report Authorised by:

Director

Executive Services

2 October 2020



APPLIES TO STATUTORY POLICIES ONLY

This an official copy of the **Human Rights Complaints Policy**, made in accordance with the provisions of *Local Government Act 2009, Local Government Regulation 2012, Human Rights Act 2019,* and current Council Policies.

Statutory Policies comply with a legislative requirement; the **Human Rights Complaints Policy** is approved by the Mount Isa City Council for the operations and procedures of Mount Isa City Council.

Sharon Ibardolaza

Chief Executive Officer

DOCUMENT VERSION CONTROL					
Governance/Policies/Statutory Doc ID#				POLICY TYPE	Statutory (Council)
VERSION	DATE	RESOLUTION NO.	DETAILS		
V1	00.00.0000	OM00/00/00	Responsible Officer - Corporate Governance Coordinator		
				REVIEW DUE	09.2022

DISTRIBUTION AND DISSEMINATION			
Internal email to all employees	Х	Section meetings / Toolbox talks	Х
Internal email to all Councillors	Х	Included in employee inductions	Х
Employee noticeboards		Uploaded to Council website	Х
Internal training to be provided	Х	External training to be provided	
Registered in magiQ	Х		

1. PURPOSE

Mount Isa City Council ("Council") is committed to protecting and promoting human rights by ensuring that human rights are considered when making, interpreting and applying laws, developing policies, making decisions and providing services to our community. The *Human Rights Act* 2019 ("HR Act") requires Council, as a public entity, to act and make decisions in a way that is compatible with human rights. Pursuant to s58 of the HR Act, Council must also give proper consideration to any human rights relevant to that decision.

2. COMMENCEMENT

This policy will commence on and from date. It replaces all other policies or arrangements governing human rights (whether written or not).

3. APPLICATION

This policy applies to employees, agents and contractors (including temporary contractors) of Council, collectively referred to in this policy as "employees".

4. **RESPONSIBILITIES**

4.1 Councillors

A councillor who receives a human rights complaint is required to report the complaint to the Corporate Governance team in accordance with this policy.

4.2 Chief Executive Officer

The Chief Executive Officer ("CEO") will only get involved in human rights complaints if the matter is exceptionally complex or requires input by the CEO.

4.3 Directors

Directors are responsible for oversight, investigation (if required) and responding to complaints with their teams, having regard to the relevant area of operation and expertise.

4.4 Governance team

The governance team is responsible for:

- a) Maintaining a Human Rights Complaints register and reporting
- b) Coordinating the complaints process
- c) Supporting Council officers with assessing, investigating and responding to complainants

5. HUMAN RIGHTS

4.1 Human rights apply to all individuals and are based on principles of freedom, respect, equality and dignity. Human rights recognise the inherent value of each person, regardless of background, where we live, what we look like, what we think or what we mount is cripelies and improvided to these rights, without discrimination.

6. PROTECTED HUMAN RIGHTS

- 6.1 Pursuant to s11 of the HR Act, all individuals in Queensland have human rights. This means a corporation does not have human rights. As such, the HR Act protects 23 fundamental human rights as detailed below:
 - 1. Your right to recognition and equality before the law – everyone is entitled to equal and effective protection against discrimination, and to enjoy their human rights without discrimination.
 - 2. Your right to life - Every person has the right to life and to not have their life taken. The right to life includes a duty on government to take appropriate steps to protect the right to life.
 - 3. Your right to protection from torture and cruel, inhuman or degrading treatment - People must not be tortured nor treated or punished in a cruel, inhuman or degrading way. This includes protection from treatment that humiliates a person.
 - Your right to freedom from forced work A person must not be forced to work 4. or be made a slave. A person is a slave when someone else has complete control over them.
 - Your right to freedom of movement People can stay in or leave Queensland 5. whenever they want to as long as they are here lawfully. They can move around freely within Queensland and choose where they live.
 - Your right to freedom of thought, conscience, religion and belief People 6. have the freedom to think and believe what they want - for example, religion. They can do this in public or private, as part of a group or alone.
 - Your right to freedom of expression People are free to say what they think 7. and want to say. They have the right to find, receive and share information and ideas. In general, this right may be limited to respect the rights and reputation of other people, or for the protection of public safety and order.
 - Your right to peaceful assembly and freedom of association People have 8. the right to join groups and to meet peacefully.
 - 9. Your right to taking part in public life – Every person has the right to take part in public life, such as the right to vote or run for public office.
 - 10. Property rights – People are protected from having their property taken, unless the law says it can be taken.
 - **Your right to privacy and reputation** Everyone has the right to keep their lives 11. private. Your family, home or personal information cannot be interfered with, unless the law allows it.

MOUNT ISA CITY COUN

Your right to protection of families and children - Families are entitled to 12. protection. Children have the same rights as adults with added protection according to their best interests.

- 13. **Cultural Rights Generally** People can have different family, religious or cultural backgrounds. They can enjoy their culture, declare and practice their religion and use their languages.
- 14. Cultural Rights Aboriginal Peoples and Torres Strait Islander Peoples Aboriginal and Torres Strait Islander peoples in Queensland hold distinct cultural rights. They include the rights to practice their beliefs and teachings, use their languages, protect and develop their kinship ties, and maintain their relationship with the lands, seas and waterways.
- 15. **Your right to liberty and security of person** The right to liberty includes the right to not be arrested or detained except in accordance with the law.
- 16. Your right to humane treatment when deprived of liberty People have the right to be treated with humanity if they are accused of breaking the law and are detained.
- 17. **Your right to a fair hearing** A person has a right to a fair hearing. This means the right to have criminal charges or civil proceedings decided by a competent, independent and impartial court or tribunal after a fair and public hearing.
- 18. **Rights in criminal proceedings** There are a number of minimum guarantees that you have when you have been charged with a criminal offence as outlined in s32 of the HR Act.
- 19. **Rights of children in the criminal process** A child charged with committing a crime or who has been detained must not be held with adults; must be brought to trial as quickly as possible and treated in a way that is appropriate for their age.
- 20. **Right not to be tried or punished more than once** A person will only go to court and be tried once for a crime.
- 21. **Retrospective criminal laws** A person has the right to not be prosecuted or punished for things that were not criminal offences at the time they were committed.
- 22. **Right to education** Every child has the right to primary and secondary schooling. Every person has the right to have access to further vocational education, based on their ability.
- 23. **Right to health services** Everyone has the right to access health services without discrimination. This right also states that nobody can be refused medical treatment.

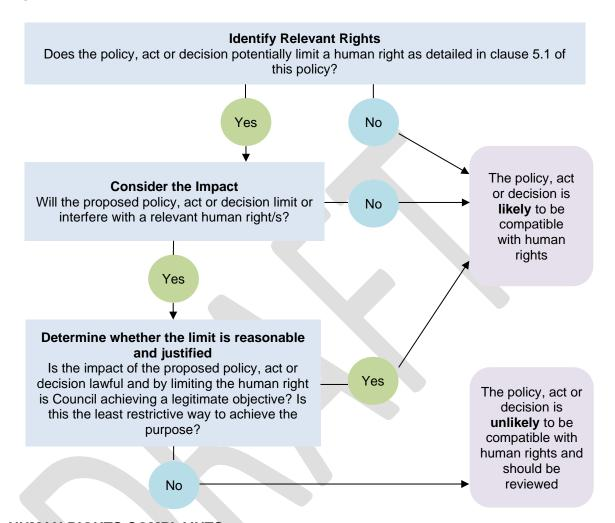
7. APPLICATION OF HUMAN RIGHTS IN LOCAL GOVERNMENT

MOUNT ISA CIPPE OUNTED LEVARGE PROTECT the HR Act is to ensure actions and decisions are compatible with human rights, therefore Council needs to:

- a) Act and make decisions compatibly with human rights
- b) Develop local laws, strategies, policies and make decisions compatibly with human rights
- c) Interpret legislation compatibly with human rights

6.2 Council has adopted the following assessment steps for assessing compatibility under the HR Act.

Figure 1. Assessment of Compatibility with Human Rights



8. HUMAN RIGHTS COMPLAINTS

- 8.1 In accordance with Part 4, Division 2 of the HR Act, a person who believes a public entity has breached their human rights obligations has the right to complain and seek remedies. There are a number of different ways in which a person can make a human rights complaint:
 - a) Internal complaints
 - b) Independent complaints
 - c) Raising the HR Act in courts and tribunals

8.2 Internal complaints

WOUNT ISA CITY COUNCIL STATUTORY POLICY
Under the HR Act, an individual must first raise a complaint directly with the public entity.

Once 45 days has elapsed the person may refer the matter to the Queensland Human Rights Commission ("QHRC") if the complainant has not been responded to or the person is not satisfied with the response. More information on how Council will manage complaints is located in our Complaints Policy.

8.3 Independent Complaints

Individuals can also raise a human rights complaint with the QHRC or another independent body. In order to accept complaints under the HR Act, the QHRC must be satisfied that:

- a) A complaint has first been made to the public entity alleged to have breached the HR Act
- b) At least 45 business days have elapsed since the complaint was made to the public entity
- c) The complainant has not received a response to their complaint or has received and inadequate response.

8.4 Raising the Act in courts and tribunals

In some cases, the complaint can be taken to a court or tribunal. While people cannot make complaints directly to courts and tribunals for breaches of the HR Act, it is possible to raise breaches of the HR Act in the process of hearing based on another law.

9. HUMAN RIGHTS REMEDIES

9.1 Where there is a breach of the HR Act, a person cannot claim financial compensation. If the complaint is conciliated at the QHRC, parties to the complaint can be directed to attend the conciliation conference and where the complaint is not resolved the QHRC can make recommendations regarding actions required of the respondent to uphold human rights.

10. VARIATIONS

Council reserves the right to vary, replace or terminate this policy from time to time.

11. BREACH OF POLICY

11.1 Where Council reasonably believes an employee has breached this policy, the matter will be dealt with under the Performance and Misconduct Policy.

12. COMMUNICATION AND DISTRIBUTION

- 12.1 Council will make available to the public, the Human Rights Policy on our website at www.mountisa.qld.gov.au.
- 12.2 The responsible officer shall liaise with the Training and Development Officer to create and deliver appropriate and regular training to the following Council employees;
 - a) detail which positions/sections must attend training
- 12.3 Supervisors will ensure the policy is distributed as per the Distribution and Dissemination table on this policy.

MOUNT ISA CITY COUNCIL STATUTORY POLICY

- a) Compatible with human rights An act, decision or statutory provision is compatible with human rights if the act, decision or provision:
 - i. Does not limit a human right; or
 - ii. Limits a human right only to the extent that is reasonable and demonstrably justifiable in accordance with s13 of the HR Act.

- **b)** Human rights complaint as defined in the HR Act is a complaint about an alleged contravention of s58(1) by a public entity in relation to an act or decision of the public entity.
- c) Public entity Mount Isa City Council

ASSOCIATED LEGISLATION, POLICIES AND DOCUMENTS

- Human Rights Act 2019
- Local Government Act 2009
- Local Government Regulation 2012
- QHRC Publication "Queensland's Human Rights Act 2019 A guide for public entities"
- Complaints Policy
- · Performance and Misconduct Policy



MOUNT ISA CITY COUNCIL STATUTORY POLICY

OFFICER'S REPORT



ITEM 13.4

TO The Mayor, Deputy Mayor and Councillors

OFFICER Corporate Governance Coordinator, Executive Services

AGENDA 14.09.2020 Council Ordinary Meeting

FOLDER ID # 117215

SUBJECT Update of Councillor Gifts and Benefits Policy V2

LOCATION N/A

EXECUTIVE SUMMARY

Review and update of Councils Councillor Gifts and Benefits Policy V2

OFFICER'S RECOMMENDATION

THAT Council adopt the updated Councillor Gifts and Benefits Policy V2

BACKGROUND

The Councillor Gifts and Benefits Policy supports Councils commitment to the ethics principles outlined in the *Public Ethics Sector Act 1994* and details the responsibilities of councillors where they are offered a gift or a benefit in connection with their official duties as a councillor of Mount Isa City Council.

LINK TO CORPORATE PLAN

Priority 5.1 – to ensure transparency and accountability is evident in all Council decisions and reports in accordance with Local Government Act and Regulations.

CONSULTATION (Internal and External)

Internal consultation took place with the Executive Management Team and the councillors.

LEGAL CONSIDERATIONS

N/A

POLICY IMPLICATIONS

N/A

RISK IMPLICATIONS

This policy assists in reducing the risk of potential corrupt conduct for Mount Isa City Council councillors.

ATTACHMENTS

Councillor Gifts and Benefits Policy

REFERENCE DOCUMENT

N/A

Report Prepared by:	Report Authorised by:
Corporate Governance Coordinator	Chief Executive Officer
Executive Services	Executive Services
18 September 2020	21 September 2020





RESOLUTION NO. 0M11/04/180M00/00/00 VERSION V1V2

APPLIES TO STRATEGIC POLICIES ONLY

This an official copy of the **Councillor Gifts and Benefits Policy**, made in accordance with the provisions of *Local Government Act 2009, Local Government Regulation 2012, Crime* and *Corruption Act 2001,* and <u>current Council Policies</u>.

Strategic policies are adopted by Council due to its desire to influence the direction of an issue or assist in the delegated decision making of Council officers. Strategic policies should follow the jurisdiction provided to Council through its Corporate Plan; the **Councillor Gifts and Benefits Policy** is approved by the Mount Isa City Council for the operations and procedures of Council.

Sharon Ibardolaza

Chief Executive Officer

DOCUMENT VERSION CONTROL						
Governance/Po	licies/Strategic	Doc ID# 149923580		POLICY TYPE	Strategic (Council)	
VERSION	DATE	RESOLUTION NO.	DETAILS			
V1	18.04.2017	OM11 <u>/</u> -04 <u>/-20</u> 18	Responsible Office	er - Chief Executi	ve Officer	
<u>V2</u>	00.00.2020	OM00/00/00	Responsible Officer – Chief Executive Officer			
				REVIEW DUE	04 20202022	

Formatted: Font: Arial Narrow

Formatted: Font color: Auto
Formatted: Font: Not Bold

Formatted: Font: (Default) Arial
Formatted: Font: Arial

Formatted: Font: 11 pt

Formatted: Font: 11 pt

Internal email to all employees	Х	Section meetings / Toolbox talks	
Internal email to all councillors	Х	Included in employee inductions	
Employee noticeboards		Uploaded to Council website	Х
Internal training to be provided		External training to be provided	
Registered in magiQ	Х		

MOUNT ISA CITY COUNCIL STRATEGIC POLICY

Page 1 of 5

RESOLUTION NO. OM11/04/18OM00/00/00 VERSION V1V2

1. PURPOSE

The purpose of the Councillors Gifts and Benefits Policy is to clearly outline the obligations of Mount Isa City Council's ("Council") Councillors when offered gifts or benefits in connection with their duties while representing Council. This policy supports Council's commitment to the ethics principles outlined in the *Public Sector Ethics Act 1994* which are declared to be fundamental to good public administration. The ethics principles are:

- Integrity and impartiality
- Promoting the public good
- Commitment to the system of government
- · Accountability and transparency

This policy does not apply to electoral gifts.

2. COMMENCEMENT

This Policy policy will commence on and from 18 April 2018 14 October 2020. It replaces all other policies or arrangements governing gifts and benefits (whether written or not).

3. APPLICATION

This Policy applies to all Councillors councillors, including the mayor of Mount Isa City Council

4. RESPONSIBILITIES

- 4.1 Councillors must be mindful of their obligation to maintain public confidence in Council and must be aware that acceptance of any gifts or benefits from an external party, may, or may be seen, to affect the performance of official duties, or influence, or to be seen to influence, their decision-making or conduct.
- 4.2 Councillors must not ask for, or encourage, the giving of any form of gift or benefit in connection with the performance of their official duties with Council.
- 4.3 Any gift or benefit received by a Councillor councillor must be declared to the Chief Executive Officer ("CEO") by the completing of a Gifts and Benefits Declaration form.
- 4.4 All gifts and benefits should be declared at meetings where the matters concerning the donor are under discussion.

5. RECORDING THRESHOLDS

- 5.1 Any gift or benefit received by a Councillor councillor that has an estimated value of \$150 (GST inclusive) or more must be declared and recorded on Council's Gifts and Benefits Register by the completion of a Gifts and Benefits Declaration form submitted to the Governance section within 10 days of acceptance.
- 5.2 Additionally, any gift or benefit received by a Councillorcouncillor, whether retained by the Councillor or Council and totalling more than \$500 in the term, must be recorded in the Councillor's councillor's Register of Interests.

6. MULTIPLE GIFTS/BENEFITS AND CUMULATIVE VALUE

MOUNT ISA CITY COUNCIL STRATEGIC POLICY

Formatted: Font: 11 pt

Formatted: Font: 11 pt

Formatted: Font: 11 pt

Formatted: Font: 11 pt

Page 2 of 5

RESOLUTION NO. OM11/04/18 OM00/00/00 VERSION V1V2

6.1 Where multiple gifts or benefits are accepted from the same provider or on behalf of the same organisation and the cumulative value is more than \$150 (GST inclusive) in a financial year, then each gift or benefit must be reported on the Gifts and Benefits Register once the relevant threshold is reached or is considered likely to be reached in the future.

7. GIFTS AND BENEFITS REGISTER

- 7.1 The Gifts and Benefits Register is maintained by Council's Governance team and will record the following information:
 - a) Details of gift/benefit
 - b) Date it was gifted/provided
 - c) Estimated fair market value of the gift/benefit
 - d) Name of Individual and/or organisation who offered gift/benefit
 - e) Name of gift/benefit recipient
 - f) Whether the gift was retained by the recipient

8. ACCEPTANCE OF GIFTS OR BENEFITS

- 8.1 Councillors who are offered gifts or personal benefits in relation to the conduct of Council business must decide whether it is appropriate to accept the gift or personal benefit by considering:
 - a) The nature of the gift
 - b) Why was the offer made?
 - Do they have concerns that the acceptance of the gift or benefit may have created an obligation on their part
 - d) The public perception of acceptance of the gift or benefit
- 8.2 If in doubt, Councillors should seek clarification from the CEO.

9. NON-ACCEPTANCE OF GIFTS OR BENEFITS

- 9.1 Councillors must not accept gifts or benefits, irrespective of its value, where:
 - It is considered a gift of influence, where it may be seen to affect the performance of the Councillors councillors official duties
 - b) The donor may interpret that the <u>Councillor councillor</u> may be or be perceived to be under obligation to the donor as a result of accepting the gift or benefit
 - c) The gift is cash. Where cash is offered to a Councillor councillor, they must decline the offer and report it to the CEO

10. RETENTION OF GIFTS OR BENEFITS

10.1 Where a <u>Councillor councillor decides</u> it is appropriate to accept the gift or benefit, over the value of \$150 (GST inclusive), it becomes property of Council and must remain at Council.

MOUNT ISA CITY COUNCIL STRATEGIC POLICY

Page 3 of 5

Formatted: Font: 11 pt

RESOLUTION NO. OM11/04/18 OM00/00/00 VERSION V1V2

- 10.2 Where the <u>Councillor councillor</u> believes the gift or benefit may only be utilised by the individual, or they would like to retain the gift or benefit for personal use, the Councillor may apply to the CEO, in writing, for approval <u>by completing Council's Gifts and Benefits Declaration Form</u>-
- 10.3 Where a gift of cultural or historical significance is donated, it shall at all times remain the property of Council.

11. CORPORATE HOSPITALITY

- 11.1 In order to establish effective working relationships, exchange information to enhance effectiveness of the Council, <u>Councillor councillor</u> participation in modest forms of hospitality is permitted where;
 - a) it is in the normal course of business
 - b) it is normal hospitality associated with greeting and meeting eg tea and coffee
 - it relates to official duties which has a public benefit and is disclosed in accordance with this policy

12. SPONSORED HOSPITALITY BENEFIT

- 12.1 Councillors are required to declare to Council, each sponsored hospitality benefit received by themselves or a relative valued at more than \$150 (GST inclusive), other than in an official capacity where:
 - a) travel has been undertaken or
 - b) accommodation has been used and
 - a contribution, whether financial or non-financial, for the cost of the travel or accommodation is made by another person
- 12.2 Council does not consider a person has received a sponsored hospitality benefit if:
 - a) the contribution was made by the person's spouse, other family member or friend and
 - b) there could not be a perception of a conflict of interest, financial or otherwise, relating to the contribution
- 12.3 Additionally, any sponsored hospitality benefit received by a Councillor_councillor_or a person related to a Councillor_councillor, must be recorded in the Councillor's Register of Interests as prescribed in the Local Government Regulation 2012, Schedule 5 (13).

13. VARIATIONS

13.1 Council reserves the right to vary, replace or terminate this policy from time to time.

14. BREACH OF POLICY

- 14.1 Any actual or suspected breach of this policy will be managed by Council in accordance with its legislative obligations.
- 15. COMMUNICATION AND DISTRIBUTION

RESOLUTION NO. 0M11/04/180M00/00/00 VERSION V1V2

15.1 Council will make available to the public the Councillors Gifts and Benefits Policy, on our website at www.mountisa.qld.gov.au

DEFINITIONS

- a) Gift and/or Benefit is defined as a present or gift offered to show favour toward, honour an occasion, or make a gesture of assistance or goodwill, which is offered outside of normal contractual arrangements. These may include, but are not limited to:
 - i.a) Cash or the transfer of money;
 - ii.b) Discounts;
 - ****.c) The provision of or use of property, equipment or services free of charge, at a reduced rate;
 - <u>iv-d</u>) A loan of money or equipment, including the provision of overdraft facilities or guarantor for a loan;
 - v.e) The sale of property or equipment with a sale price below proper valuations;
 - wi.f)_Hospitality, including meals, drinks, entertainment and/or accommodation;
 - vii.g) Travel;

viii.i.___Artwork;

ASSOCIATED LEGISLATION AND POLICIES

- Local Government Act 2009
- Local Government Regulations 2012
- Crime and Corruption Act 2001
- Code of Conduct for Councillors

Formatted: Indent: Left: 1 cm, Hanging: 1 cm, Line spacing: Multiple 1.15 li, No widow/orphan control

Formatted: Font: 11 pt
Formatted: Font: 11 pt
Formatted: Font: 11 pt, Not Bold

Formatted: Font: 11 pt

Formatted: Indent: Hanging: 0.77 cm, Numbered + Level: 1 + Numbering Style: a, b, c, ... + Start at: 1 + Alignment: Left + Aligned at: 2.63 cm + Indent at: 3.27 cm



CLOSED BUSINESS

Confidential